# SECURITIES AND EXCHANGE COMMISSION WASHINGTON, D.C. 20549

# **FORM 8-K**

## **CURRENT REPORT**

# Pursuant to Section 13 or 15(d) of the Securities Exchange Act of 1934

November 21, 2008

Date of Report (Date of earliest event reported)

# **CONSOLIDATED-TOMOKA LAND CO.**

(exact name of registrant as specified in its charter)

FLORIDA (State or other jurisdiction of incorporation) 0-5556 (Commission File Number) 59-0483700 (IRS Employer Identification Number)

1530 Cornerstone Boulevard, Suite 100

Daytona Beach, Florida 32117 (Address of principal executive offices) (Zip Code)

(386)274-2202 (Registrant's telephone number, including area code)

Check the appropriate box below if the Form 8-K filing is intended to simultaneously satisfy the filing obligation of the registrant under any of the following provisions (see General Instruction A.2. below):

□ Written communications pursuant to Rule 425 under the securities Act (17 CFR 230.425)

□ Soliciting material pursuant to Rule 14a-12 under the Exchange Act (17 CFR 240.14a-12)

Pre-commencement communications pursuant to Rule 14d-2(b) under the Exchange Act (17 CFR 240.14d-2(b))

Dere-commencement communications pursuant to Rule 13e-4(c) under the Exchange Act (17 CFR 240.13e-4(c))

#### Item 8.01. Other Events.

On November 21, 2008, Consolidated-Tomoka Land Co. (the "Company") issued a press release regarding a letter it sent to David Winters of Wintergreen Advisers, LLC, ("Wintergreen") a shareholder of the Company, rejecting a proposal from Wintergreen because it would have provided Wintergreen with undue influence over the Company and was deemed not in the best interests of the Company's shareholders. A copy of the Company's press release including the full text of the letter is filed with this Form 8-K and attached hereto as Exhibit 99.1.

In the interest of disclosure and transparency, the Company, for the benefit of its investors, has included copies of prior correspondence exchanged directly between the Company and Wintergreen to provide investors with additional information related to the Company's response. By letter to the Company dated May 30, 2008, attached as Exhibit 99.2, Wintergreen made a demand for inspection of corporate records, and Wintergreen made a subsequent demand for inspection of additional corporate records in a letter to the Company dated August 29, 2008, attached as Exhibit 99.3. The Company responded in detail to Wintergreen in a letter dated October 17, 2008, attached as Exhibit 99.4, and in that letter suggested scheduling a meeting with Wintergreen.

Since early June, the parties, principally through outside counsel, have also had numerous discussions and exchanges of correspondence regarding Wintergreen's inspection of certain of the Company's books and records, including a suggestion by the Company's outside counsel that the parties schedule a meeting to address various issues. The Company's Governance Committee and Wintergreen have also corresponded regarding the current vacancy on the Board of Directors; copies of that correspondence are attached as Exhibit 99.5, 99.6, and 99.7 respectively.

Representatives of the Company and of Wintergreen have participated in two recent conference calls on November 5, and November 11, 2008. During the second conference call, the Company's two lead directors agreed to send Wintergreen the Company's proposed draft settlement and standstill agreement (the transmitted email and proposed agreement are attached as Exhibit 99.8). By letter dated November 17, 2008, Wintergreen rejected the Company's proposal and provided its own proposed settlement and standstill agreement. That letter and proposed agreement are attached as Exhibit 99.9. Wintergreen's proposal was rejected by the Company in the letter attached as part of Exhibit 99.1.

#### Item 9.01. Financial Statements and Exhibits.

(d) Exhibits

- 99.1 Press Release Issued November 21, 2008.
- 99.2 Letter from Wintergreen dated May 30, 2008 (demand for inspection of corporate records by shareholder).
- 99.3 Letter from Wintergreen dated August 29, 2008 (subsequent demand for inspection of corporate records by shareholder).
- 99.4 Letter from the Company to Wintergreen dated October 17, 2008 (response to demand for inspection of corporate records)
- 99.5 Letter from Chairman of Governance Committee to Wintergreen dated October 24, 2008 (regarding board vacancy).
- 99.6 Letter from Wintergreen to the Company dated October 29, 2008 (regarding board vacancy).
- 99.7 Letter from Chairman of Governance Committee to Wintergreen dated October 31, 2008 (regarding board candidates).
- 99.8 E-mail from the Company to Wintergreen dated November 11, 2008 (transmitting the Company's proposed settlement and standstill agreement).
- 99.9 Letter from Wintergreen to the Company dated November 17, 2008 (including Wintergreen's counterproposal to the settlement and standstill agreement).

# SIGNATURES

Pursuant to the requirements of the Securities Exchange Act of 1934, the Registrant has duly caused this report to be signed on its behalf by the undersigned hereunto duly authorized

Date: November 21, 2008

## Consolidated-Tomoka Land Co.

By: /s/ William H. McMunn

William H. McMunn President and Chief Executive Officer

### PRESS RELEASE For Immediate Release Consolidated-Tomoka Land Co.

 Date:
 November 21, 2008

 Contact:
 Bruce W. Teeters, Sr. Vice President

 Phone:
 (386) 274-2202

 Facsimile:
 (386) 274-1223

#### Consolidated-Tomoka Land Co. Determines that Proposal from Wintergreen Advisers is Not in Best Interests of Shareholders

DAYTONA BEACH (November 21, 2008) – Consolidated-Tomoka Land Co. (AMEX:CTO:NYSE Alternext US–CTO) (the "Company") announced today that its Board of Directors has reviewed and rejected a proposal from Wintergreen Advisers, LLC ("Wintergreen"), the Company's largest shareholder, because it would have provided Wintergreen with undue influence over the Company and was deemed not in the best interests of the Company's other shareholders.

The Company's Board has detailed its reasoning in the response to Wintergreen and is also filing that correspondence in a Form 8-K. In that filing, the Company will also include copies of prior correspondence exchanged directly between the Company and Wintergreen regarding Wintergreen's demand for inspection of corporate records and other matters (such as the nomination of Board candidates) to provide investors with additional information related to the Company's response. Included in that filing will be copies of the Company's proposal to include Wintergreen nominees and settle outstanding matters between the parties and Wintergreen's letter rejecting the Company's proposal together with a copy of Wintergreen's counterproposal. The Company's is making this filing for the benefit of its investors and in the interest of disclosure and transparency.

The Wintergreen proposal required, in part, that the Company do the following:

- Immediately appoint a director nominee nominated by Wintergreen to fill a vacancy on the Company's nine-member Board of Directors and have that nominee named Chairman of the Board no later than the 2009 Annual Meeting of Shareholders;
- Nominate two additional Wintergreen director nominees as candidates for the Board of Directors, to be included in the Board-endorsed slate of nominees at the Company's 2009 Annual Meeting; and
- Amend the Company's charter documents to provide for the annual election of all Directors beginning in 2010 and allow Wintergreen to nominate additional candidates for those seats.

Although the Board greatly respects the considerable investment that Wintergreen has made in the Company and agrees that it warrants reasonable representation on the Company's Board of Directors, the Board determined that the proposed terms suggested by Wintergreen were so excessive that they would have infringed on the rights of nearly three-quarters of the Company's shareholders giving the Board no choice but to exercise its fiduciary obligations and reject the proposal. On November 11, 2008, the Company offered to fill the current vacancy on the Board with a Wintergreen director nominee, as well as to include one additional Wintergreen nominee on the Board-endorsed slate of nominees for election as directors at the Company's 2009 Annual Meeting. Wintergreen dismissed this offer and responded to it with the Wintergreen proposal submitted to the Company on November 17, 2008.

The full text of the Company's response to Wintergreen follows:

FEDERAL EXPRESS

November 19, 2008

Wintergreen Advisers, LLC Attn: Mr. David J. Winters 333 Route 46 West, Suite 204 Mountain Lakes, NJ 07046

#### Dear Mr. Winters:

On Wednesday, November 19, the Board of Directors of Consolidated-Tomoka Land Co. (the "Company") met to review and discuss the proposed Settlement and Standstill Agreement between the Company and Wintergreen Advisers that you submitted on November 17.

As Consolidated Tomoka's largest shareholder, we recognize the significant investment you have made in the Company, and we have consistently sought over time to be highly considerate of and responsive to your ideas, suggestions, and requests. This included your nominee becoming a Director in 2007, who since voluntarily resigned in March 2008, and our most recent offer to fill the Board's current vacancy with an independent Director nominated by Wintergreen, as well as a second independent Director proposed by Wintergreen to be included in the Board's slate for election at our 2009 Annual Meeting.

The Board continues to believe that a shareholder of Wintergreen's size is entitled to reasonable representation on the Board; however, the Board's fiduciary responsibility requires that it represent the best long-term interest of all of the Company's shareholders. Regretfully, the Agreement that you have proposed would require the Board to abandon its responsibility and place the interests of Wintergreen Advisers above the interests of the remaining roughly three-quarters of the Company's shareholders.

It is apparent to the Board from your proposal that Wintergreen Advisers seeks to gain control of Consolidated Tomoka as quickly as possible and without paying any change-in-control premium to the Company's other shareholders. This is apparent both through the content of your proposal as well as the manner in which it was proposed, which required that the Board accept your terms without any modification within two days of receipt.

Among other things, your proposal requires that three (3) Wintergreen Directors be named to the Company's Board of nine (9) by the 2009 Annual Meeting, one of whom would become Chairman, and that beginning in 2010, Wintergreen be permitted to nominate candidates for the remaining six (6) seats on a declassified Board. Accepting these demands could confer considerable power to one shareholder at the expense of others and put Wintergreen in a position to assert majority control of the Board by 2010.

The Board would be remiss if we did not reiterate its sincere concern about several strategic recommendations that Wintergreen has made over the years. Specifically, Wintergreen has advocated that the Company adopt the following strategies including:

- abandoning the Company's 1031 strategy, which provides predictable income by investing in lower-risk and geographically dispersed income properties;
- discontinuing land sales in favor of self-development of our properties;
- suspending the quarterly dividend in spite of the fact that some of our investors require a dividend to continue to own our stock; and
- pursuing an aggressive stock repurchase program during the peak of the real estate cycle when available funds were needed for income property investments, roads, and other infrastructure that would improve shareholder value.

Had Consolidated-Tomoka adopted these strategies the Company would be in severe financial distress at this point. The Company would have significant debt, potential high vacancy rates in new self-developed properties, minimal income from land sales, and negative cash flow requiring the Company to sell off valuable assets at depressed prices in order to meet ongoing operational expenses. In contrast, the Board's adopted strategy has allowed the Company to remain profitable with a strong balance sheet and little debt, positioning us to outperform most of our peer group during the current economic environment.

We are further perplexed by these strategy changes because at the time of your initial investment you expressed very strong support for the Company's management team and our strategy and business plan, which were formally adopted in 1999, and which have been clearly articulated and remain substantially unchanged. As you know, our core strategy is to utilize 1031 exchanges to convert agricultural land holdings into stable income-producing properties to generate dependable cash flow at any point in the real estate cycle, and we believe the strategy has been firmly validated in this current environment.

We welcome your positive involvement with the Company, but the Board would fundamentally violate its fiduciary responsibility if it adopted your proposal and allowed one shareholder to gain significant control of the Company, particularly when that shareholder has advocated a range of strategies that in both hindsight and going forward would be very detrimental to shareholder value.

Again, we hope that you will reconsider your present course, but until such time, the Board must act in the best interests of all of its shareholders and reject your proposal.

Respectfully,

/s/ Linda Crisp Linda Crisp Corporate Secretary

On behalf of the Board of Directors of Consolidated-Tomoka Land Co.

#### About Consolidated-Tomoka Land Co.

Consolidated-Tomoka Land Co. is a Florida-based company primarily engaged in converting Company owned agricultural lands into a portfolio of net lease income properties strategically located in the Southeast, through the efficient utilization of 1031 tax-deferred exchanges. The Company has low long-term debt and generates over \$9 million in annual before tax cash flow from its real estate portfolio. The Company also engages in selective self-development of targeted income properties. The Company's adopted strategy is designed to provide the financial strength and cash flow to weather difficult real estate cycles. Visit our website at <u>www.ctlc.com</u>.

#### "Safe Harbor"

Certain statements contained in this press release (other than statements of historical fact) are forward-looking statements. The words "believe," "estimate," "expect," "intend," "anticipate," "will," "could," "may," "should," "plan," "potential," "predict," "forecast," "project," and similar expressions and variations thereof identify certain of such forward-looking statements, which speak only as of the dates on which they were made. Forward-looking statements are made based upon management's expectations and beliefs concerning future developments and their potential effect upon the Company. There can be no assurance that future developments will be in accordance with management's expectations or that the effect of future developments on the Company will be those anticipated by management.

The Company wishes to caution readers that the assumptions which form the basis for forward-looking statements with respect to or that may impact earnings for the year ended December 31, 2008, and thereafter include many factors that are beyond the Company's ability to control or estimate precisely. These risks and uncertainties include, but are not limited to, the strength of the real estate market in the City of Daytona Beach in Volusia County, Florida; our ability to successfully execute acquisition or development strategies; any loss of key management personnel; changes in local, regional and national economic conditions affecting the real estate development business and income properties; the impact of environmental and land use regulations; the impact of competitive real estate activity; variability in quarterly results due to the unpredictable timing of land sales; the loss of any major income property tenants; and the availability of capital. Additional information concerning these and other factors that could cause actual results to differ materially from those forward-looking statements is contained from time to time in the Company's Securities and Exchange Commission filings, including, but not limited to, the Company's Annual Report on Form 10-K. Copies of each filing may be obtained from the Company or the SEC.

While the Company periodically reassesses material trends and uncertainties affecting its results of operations and financial condition, the Company does not intend to review or revise any particular forward-looking statement referenced herein in light of future events.



VIA TELECOPY AND FEDEX

May 30, 2008

#### Consolidated-Tomoka Land Co. c/o Linda Crisp, Corporate Secretary 1530 Cornerstone Blvd., Suite 100 Daytona Beach, FL 32117

# Re: Demand for Inspection of Corporate Records by Shareholder

Dear Ms. Crisp:

Wintergreen Advisers, LLC (the "Adviser"), may be deemed to beneficially own 1,481,474 shares of common stock, par value \$1.00 per share, of Consolidated-Tomoka Land Co. ("CTO"). The Adviser desires to inspect and copy certain of CTO's books and records. This letter constitutes a formal demand by the Adviser to inspect and copy such records pursuant to Section 607.1602, Florida Statutes. This inspection is being conducted pursuant to Florida law for the purpose of (a) enabling the Adviser to determine whether the affairs of CTO are being properly administered by CTO's corporate officers and (b) ascertaining the value of CTO's stock.

In fulfilling these purposes, the Adviser desires to inspect and copy the following books and records of CTO:

 Documents (for purposes of this letter, the word "documents" is defined in the broadest possible terms, and includes electronic records and e-mail) related to CTO's day-to-day financial operations over the past three years, including, but not limited to, any and all: (a) financial statements; and (b) documents showing CTO's cash expenses, categorized by type of expense.

2. Documents related to CTO's real property transactions, including Section 1031 exchanges, over the past five years, including, but not limited to: (i) closing statements; (ii) information regarding the buyers, sellers, lenders, title agents, attorneys, brokers. Section 1031 exchange consultants and any other individuals or institutions involved in such transactions; and (iii) information regarding how funds were transferred pursuant to such transactions and to whom such funds were transferred.

3. Documents related to the development of CTO's real estate properties over the past five years, including, but not limited to, any and all: (a) information regarding the developers, managers and other individuals or institutions involved in the ongoing development of such properties; and (b) advice or recommendations made in furtherance of the development of such properties, including, but not limited to, any and

Wintergreen Advisers, LLC | 333 Route 46 West | Suite 2041 Mountain Lakes, NJ 07046

Page 2 Consolidated-Tomoka Land Co. May 30, 2008

all documents, CTO board minutes and presentations reflecting how and why the development of the two 15,000 square foot office buildings currently under construction was accomplished.

4. Documents reflecting any and all fees paid in relation to CTO's real property transactions and the development of CTO's properties referenced in items 2 and 3 above, including, but not limited to: (a) to whom these fees were paid; and (b) how such fees were paid.

5. Documents reflecting CTO's evaluation of the strategies of purchase of income properties versus the self-development of properties and other alternatives for the development of properties, including, but not limited to, any and all: (a) presentations made to the CTO board; (b) financial projections relating to such evaluation; (c) CTO board minutes from meetings regarding such evaluation; and (d) reports of consultants.

6. Documents reflecting the day-to-day operations of CTO's income properties, including, but not limited to, documents reflecting: (a) the costs associated with, and the depreciation of, such properties; and (b) information relating to buyers, sellers, title agents, attorneys, brokers, managers and any other individuals or institutions involved with the purchase and ongoing business of these properties, including, but not limited to: (i) how such individuals or institutions are hired by CTO; (ii) why such individuals or institutions are hired by CTO; (ii) how such individuals or institutions are being compensated by CTO, if at all.

 Documents evidencing any and all plans for the numerous and geographically diverse parcels of land CTO will own once the leases on CTO's properties described in item 6 above expire.

 Copics of CTO's lease agreements for income-producing properties, including all exhibits.

9. Documents related to the day-to-day operations of the LPGA golf course since the commencement of its operations, including, but not limited to, any and all: (a) financial statements; (b) documents showing the golf course's gross and net income and losses; and (c) CTO board minutes and presentations from meetings regarding the operation of the golf course.

 Documents reflecting CTO's notification and level of awareness of Mr. Olivari's involvement with Halifax Hospital and its supporting foundation, including, but not limited to, CTO board and committee minutes from meetings regarding Mr. Olivari's nomination and election to the CTO board.

11. Documents reflecting CTO's notification and level of awareness that (a) William McMunn and members of his immediate family were the recipients of loans from SunTrust Bank granted during the interval between (i) the December 2004 sale by CTO subsidiary Indigo Group to SunTrust Bank of the property located at 2030 LPGA

Page 3 Consolidated-Tomoka Land Co. Mpy 30, 2008

Boulevard in Daytona Bcach and (ii) the June 2007 return sale of the same property by SunTrust Bank to Indigo Group and (b) Mr. McMunn sought election to and thereafter was elected in September 2005 to the board of directors of SunTrust Bank of East Central Florida.

12. Documents related to the decision to recommend the election of William Davison, outgoing president of a SunTrust regional subsidiary, to CTO's board of directors effective April 2007, including, but not limited, to any documents that relate to the consideration, if any, given by CTO to whether (a) outstanding loans from SunTrust to CTO, (b) outstanding loans from SunTrust to Mr. McMunn and members of his immediate family, or (c) SunTrust's failure to build its regional headquarters on the property located at 2030 LPGA Boulevard in Daytona Beach, were relevant to the recommendation of Mr. Davison's election to CTO's board.

 Documents related to CTO's ownership interest in, business dealings of, staffing of or acquisitions of real property in cooperation with, Indigo Clermont LLC since its formation in 2005.

14. Documents reflecting the list of properties CTO has available for sale in 2008, including, but not limited to, documents showing: (a) how and why such properties were determined to be sold; and (b) the size (in acres) of such properties.

 Minutes of all meetings of the board of directors and board committees from January 1, 2005 to the present.

 Minutes of all meetings of the board of directors and board committees prior to January 1, 2005 relating to any of CTO's Section 1031 exchanges or to the LPGA golf course.

 All internal memoranda, analyses and presentations that relate to any of the foregoing items.

The Adviser requests that the documents CTO produces in response to this demand be organized in accordance with the above list. In accordance with Florida law, the Adviser is prepared to inspect and copy such documents at CTO's principal office on June 9, 2008.

\*\* Page 4 Consolidated-Tomoka Land Co. May 30, 2008

....

Please direct any questions regarding the statutory demands contained in this correspondence to our special Florida counsel, Ronald Albert, Jr. (305.373.9474) of Broad and Cassel, One Biscayne Tower, 2 South Biscayne Boulevard, Miami, Florida 33131, or to our legal counsel, Patricia Poglinco (212.574.1247), or Fola Adamolekun (212.574.1320), of Seward & Kissel LLP, One Baltery Park Plaza, New York, New York 10004.

Sincerely yours,

David J. Winters

David J. Winters, Managing Member Wintergreen Advisers, LLC



August 29, 2008

#### VIA TELECOPY AND FEDEX

Consolidated-Tomoka Land Co. c/o Linda Crisp, Corporate Secretary 1530 Cornerstone Blvd., Suite 100 Daytona Beach, FL 32117

#### Re: Demand for Inspection of Corporate Records by Shareholder

Dear Ms. Crisp:

As we wrote to you on May 30, 2008, Wintergreen Advisers, LLC (the "Adviser") may be deemed to beneficially own 1,481,474 shares of common stock, par value \$1.00 per share, of Consolidated-Tomoka Land Co. ("CTO"). The Adviser desires to inspect and copy certain of CTO's books and records. In our May 30<sup>th</sup> letter, the Adviser made a formal demand to inspect and copy such records pursuant to Section 607.1602, Florida Statutes. The inspection is being conducted pursuant to Florida law for the purposes of (a) enabling the Adviser to determine whether the affairs of CTO are being properly administered by CTO's corporate officers and (b) ascertaining the value of CTO's stock.

In fulfilling these purposes, the Adviser met with CTO representatives at CTO's offices in Daytona Beach on various dates this summer to inspect and copy books and records of CTO. To date, the books and records made available to the Adviser have omitted numerous books and records described and sought in the initial demand. Although CTO is legally obligated under Florida law to be fully responsive to our initial requests, to this point CTO has been anything but fully responsive. We reiterate our initial demand and specifically demand full and complete responses. Set forth below are the items we described in our initial demand followed, on an item-by-item basis, by an explanation as to how the books and records produced to date by CTO do not adequately respond to the initial demand.

1. Documents (for purposes of this letter, the word "documents" is defined in the broadest possible terms, and includes electronic records and e-mail) related to CTO's day-to-day financial operations over the past three years, including, but not limited to, any and all: (a) financial statements; and (b) documents showing CTO's cash expenses, categorized by type of expense.

Wintergreen was not provided with any electronic documents relating to CTO's finances (i.e., files from any accounting software). There are many instances where the paper files Wintergreen scanned are truncated (see, for example, cto-

Wintergreen Advisers, LLC 1 333 Route 46 West 1 Suite 2041 Mountain Lakes, NJ 07046

Page 2 Consolidated-Tomoka Land Co. August 29, 2008

> 06-12-08-2005-IndigoDevGrp-fi-000037). Please provide all electronic documents which are responsive to our requests, whether such demands are onsite, archived or otherwise organized or maintained.

Wintergreen was not provided financial records related to CTO subsidiary Indigo Commercial Realty. Wintergreen demands these records, both paper and electronic documents, along with financial records for any other subsidiaries not previously provided.

Please provide a complete list of all subsidiaries, related parties, affiliated companies, special purpose entities, etc., whether active or dormant.

Please provide all management presentations or executive summaries, both paper and electronic format, that are responsive to all of the items in this letter (not specific to Item 1).

Please provide documents related to any loans outstanding on seller-financed transactions.

Please list all political and charitable contributions made (whether in cash or in kind, such as land or services) during the request period.

Please provide copies of all employment contracts for executives of CTO and its subsidiary companies.

Please provide all responsive documents related to these points or confirm that none exist.

2. Documents related to CTO's real property transactions, including Section 1031 exchanges, over the past five years, including, but not limited to: (i) closing statements; (ii) information regarding the buyers, sellers, lenders, title agents, attorneys, brokers, Section 1031 exchange constiltants and any other individuals or institutions involved in such transactions; and (iii) information regarding how funds were transferred pursuant to such transactions and to whom such funds were transferred.

A May 19, 2008 e-mail from William McMunn mentions a letter regarding the Halifax Hospital deal is in a "read around file." Neither this file nor "read around files" related to any of CTO's other real property transactions was produced. Please produce all these files, whether in paper or electronic format, or confirm that none exist.

Please provide all documents relating to transactions with Cornerstone Office Park Owners Association or confirm that none exist.

Please provide any documents describing CTO's relationship with the Charles Wayne Group. Apparently, the Charles Wayne group was at one time affiliated Page 3 Consolidated-Tomoka Land Co. August 29, 2008

> with CTO and now acts as a broker on many of CTO's land sales and income property transactions. Please provide all documents that relate to fees, commissions or other consideration paid to the Charles Wayne Group, as well as all documents detailing any existing business relationships between CTO and the Charles Wayne Group, or confirm that none exist.

> CTO did not provide any information regarding why CTO routinely chooses to utilize Volusia Title Services or Equity Title and Closing Corp. as the title and/or closing agent for its land sales. Please provide any documents that explain CTO's policy/procedure/practice in selecting such agents.

Please provide all documents showing that third-party transaction services are put out to competitive bidding or confirm that none exist.

Volusia Title Services also appears affiliated with First American Exchange Company, which acts as CTO's intermediary on most of its 1031 transactions. Please provide all documents detailing any existing business relationships between CTO, Volusia Title Services and/or First American Exchange Company and any of their subsidiary and/or parent companies or confirm that none exist.

Please provide any Excel spreadsheets or other similar charts or summary documents of corporate record-keeping to organize these transactions, such as the "Gorter report" mentioned several times in board minutes (e.g. cto-071408-MgmtMinutes2005-2008-000079), or confirm that none exist.

In addition, scanned document cto-062008-2004-SilverHolly-ContNotes-000056 refers to CTO's sale of approximately 4.5 acres of land to Silver Holly Development, LLC in December 2004 for \$1.074 million. As a part of this transaction, Tri-Square Realty, Inc. received a \$42,215.75 commission. CTO board member William Voges is vice president, director and registered agent of Tri-Square Realty. Please provide any documents given to the board or its audit committee that show that this transaction was reviewed and approved by independent directors, outside counsel and auditors, that the directors who approved this transaction were made aware of the commission being paid to Mr. Voges' firm, and that Mr. Voges recused himself from the discussion or confirm that none exist.

Was CTO's conflict of interest policy complied with in connection with this transaction with Silver Holly? Please produce all documents concerning such compliance for this and all other transactions during the timeframe of our demand or confirm that none exist.

The "Code of Business Conduct and Ethics" adopted April 28, 2004 and "Code of Ethical Conduct for Senior Financial Officers" adopted February 5, 2004 state that employees and directors should avoid all actual or apparent conflicts of interest, but do not provide any policy, practice or procedure for evaluating any Page 4 Consolidated-Tomoka Land Co. August 29, 2008

> actual, apparent or potential conflict of interest. Please provide copies of any such policy and procedures that existed before the January 23, 2007 adoption of CTO's "Related Party Transaction Policy and Procedures" or confirm that no such documents exist.

3. Documents related to the development of CTO's real estate properties over the past five years, including, but not limited to, any and all: (a) information regarding the developers, managers and other individuals or institutions involved in the ongoing development of such properties; and (b) advice or recommendations made in furtherance of the development of such properties, including, but not limited to, any and all documents, CTO board minutes and presentations reflecting how and why the development of the two 15,000 square foot office buildings currently under construction was accomplished.

Very few documents were produced with respect to this item. CTO spent a great deal of time and money on the development of the two 15,000 square foot office buildings, but CTO provided almost no documents, presentations, e-mails, etc. relating to these buildings (such as bids, contractor selection process, budgets, budget variances, tenant projections, commitments, updates to the board, ongoing income projections, etc. regarding the Gateway Commerce Center and any other developments for which CTO has coordinated development), and all related improvements, including clearing, drainage, zoning changes, variances and road and infrastructure development. Please provide all documents related to this or confirm that none exist.

4. Documents reflecting any and all fees paid in relation to CTO's real property transactions and the development of CTO's properties referenced in items 2 and 3 above, including, but not limited to: (a) to whom these fees were paid; and (b) how such fees were paid.

CTO has not produced any documents regarding any commissions paid to Indigo Commercial Realty, commissions paid by CTO to CTO employees, or information regarding "commissions paid outside closing" (see, for example, cto-06-18-08-2003-DaytonaBeachAuto-FinalDocs-000058 – "ICR Paid Outside Closing"). There are multiple references to commissions paid outside closing. Please provide all documents containing this information and any policy/practice/procedure related to the payment of commissions, fees and/or any other consideration or confirm that none exist.

5. Documents reflecting CTO's evaluation of the strategies of purchase of income properties versus the self-development of properties and other alternatives for the development of properties, including, but not limited to, any and all: (a) presentations made to the CTO board; (b) financial projections relating to such evaluation; (c) CTO board minutes from meetings regarding such evaluation; and (d) reports of consultants.

Page 5 Consolidated-Tomoka Land Co. August 29, 2008

> CTO has produced some parts of presentations on this matter, but they are not complete (see item 16 below). The required documents include presentations and summaries that were prepared for or delivered to committees or subcommittees as well as for the full board. Please provide full copies of all responsive presentations and other documents.

6. Documents reflecting the day-to-day operations of CTO's income properties, including, but not limited to, documents reflecting: (a) the costs associated with, and the depreciation of, such properties; and (b) information relating to buyers, sellers, title agents, attorneys, brokers, managers and any other individuals or institutions involved with the purchase and ongoing business of these properties, including, but not limited to: (i) how such individuals or institutions are hired by CTO; (ii) why such individuals or institutions are hired more often than others; and (iii) how such individuals or institutions are being compensated by CTO, if at all.

No presentations to the board or any committees or subcommittees regarding performance of income properties or management's plans for implementing the income property strategy were produced, nor were management reports on the status of these properties or reports by entity. Please provide these documents or confirm that none exist.

Please provide all documents showing CTO's efforts to re-lease or otherwise realize value from all income properties which are currently unoccupied by their contracted tenants, which apparently include CVS stores in Sanford, Melbourne, Sebring and Roseland, Florida, or confirm that none exist.

Who monitors the performance of income properties and the management companies that are responsible for the day-to-day operations of several of these properties (i.e., the Sembler Company) and how is this monitoring accomplished? Please provide all documents related to this or confirm that none exist.

 Documents evidencing any and all plans for the numerous and geographically diverse parcels of land CTO will own once the leases on CTO's properties described in item 6 above expire.

No documents were produced for this item. Please provide all documents related to this or confirm that none exist.

Has management or the board discussed what will be done with the various properties when the leases expire? Please provide all documents related to future plans or confirm that none exist.

 Copies of CTO's lease agreements for income-producing properties, including all exhibits. Page 6 Consolidated-Tomoka Land Co. August 29, 2008

> Please provide all documents related to this or confirm that all responsive documents were produced.

9. Documents related to the day-to-day operations of the LPGA golf course since the commencement of its operations, including, but not limited to, any and all: (a) financial statements; (b) documents showing the golf course's gross and net income and losses; and (c) CTO board minutes and presentations from meetings regarding the operation of the golf course.

No e-mails were produced from the lpgainternational.com e-mail domain, other than from e-mails incoming to CTO personnel from lpgainternational.com accounts. Please provide all responsive emails from the lpgainternational.com domain as well as any other internet domains or e-mail accounts owned or controlled by CTO.

Please provide all correspondence and e-mails between CTO and/or LPGAInternational.com, the Ladies Professional Golf Association or the management company, Buena Vista Hospitality Group ("BVHG").

As in item 1 above, no electronic documents or files related to the LPGA golf course's finances were produced. Please provide all documents related to this or confirm that none exist.

With respect to BVHG, only the contract was produced. Please provide all documents relating to the day-to-day operations of the golf course including, but not limited to, the following reports provided by BVHG (yearly, going back to inception): Annual Operating and Maintenance Plan and five-year Capital Program.

Please provide all documents detailing staffing levels and the BVHG charge account, as well as any business-related golf privileges and complimentary memberships, or confirm that none exist. Given that CTO's golf course operations have consistently lost money for approximately the past decade, these documents should be critical to understanding the valuation of the operation and whether or not the golf course affairs are being properly administered.

The January 23, 2008 presentation to the board states on page cto-071408-No9-BoardPresent-Golf-10310000306 "LPGA International operations as well as the LPGA International Financial Statements will be discussed at the Directors' meeting," while previous presentations provided an overview and commentary of LPGA International operations; the same is true of the April 23, 2008 presentation to the board (cto-071408-No9-BoardPresent-Golf-1031-000311). Please explain why this policy was changed and provide any documents that were provided and minutes of discussions that took place at these board meetings or confirm that none exist. Page 7 Consolidated-Tomoka Land Co. August 29, 2008

> Please provide all management presentations and executive summaries that have not been produced to date regarding rounds played (both paid and complementary), and membership (both paid and complementary, including a list of all persons who hold complementary membership). What services, amenities or privileges are included in the 'free passes'? Who has control of the passes for the free rounds of golf, greens fees, lunches, etc.? Please provide all documents related to this or confirm that none exist.

10. Documents reflecting CTO's notification and level of awareness of Mr. Olivari's involvement with Halifax Hospital and its supporting foundation, including, but not limited to, CTO board and committee minutes from meetings regarding Mr. Olivari's nomination and election to the CTO board.

CTO only produced Mr. Olivari's background file. Are there any other documents responsive to this item or more detailed documentation of discussions that were held by the board regarding Mr. Olivari's nomination and fitness to serve as an independent director? Please provide all documents or confirm that none exist.

Please provide any documents that explain the board's or CTO's reasoning behind nominating Mr. Olivari to the board of directors after the entity he is associated with (Halifax Hospital) refused to build the hospital it was contractually obligated to build on land bought from CTO. This broken deal would seem to have caused great financial harm to CTO and its shareholders by depressing the value of CTO-owned land surrounding the hospital site and would therefore raise the question of why CTO would then reward Halifax Hospital by placing Mr. Olivari on the board of directors. Please provide all documents related to this or confirm that none exist.

11. Documents reflecting CTO's notification and level of awareness that (a) William McMunn and members of his immediate family were the recipients of loans from SunTrust Bank granted during the interval between (i) the December 2004 sale by CTO subsidiary Indigo Group to SunTrust Bank of the property located at 2030 LPGA Boulevard in Daytona Beach and (ii) the June 2007 return sale of the same property by SunTrust Bank to Indigo Group and (b) Mr. McMunn sought election to and thereafter was elected in September 2005 to the board of directors of SunTrust Bank of East Central Florida.

No documents were produced that are responsive to this item. Please provide all documents related to this or confirm that none exist.

Was CTO's board made aware of this potential conflict of interest? Please provide all documents related to this or confirm that none exist.

12. Documents related to the decision to recommend the election of William Davison, outgoing president of a SunTrust regional subsidiary, to CTO's board of

Page 8 Consolidated-Tomoka Land Co. August 29, 2008

> directors effective April 2007, including, but not limited, to any documents that relate to the consideration, if any, given by CTO to whether (a) outstanding loans from SunTrust to CTO, (b) outstanding loans from SunTrust to Mr. McMunn and members of his immediate family, or (c) SunTrust's failure to build its regional headquarters on the property located at 2030 LPGA Boulevard in Daytona Beach, were relevant to the recommendation of Mr. Davison's election to CTO's board.

CTO only produced Mr. Davison's background file. No documents were produced that are responsive to clauses (b) or (c) of this item. Are there any other documents responsive to this item? Please provide any documents related to this or confirm that none exist.

In his background file, on page cto-071408-Davison-000032, Mr. Davison states that "the responsibility for the CTO banking relationship is with the bank officers who are part of the commercial banking unit located in Orlando, FL. Decisions and accountability for the CTO banking relationship are governed by these officers." This would seem to contradict documents cto-062508-2004-SunTrustBank-000205, cto-06-16-08-2003 Bayberry\_ColonyLLC-FinalDocs-000080, cto-06-16-08-2003-Bayberry\_ColonyLLC-GenCorr-000218 and cto-06-16-08-2003-Bayberry\_ColonyLLC-GenCorr-000219, which show that Mr. Davison clearly had a banking relationship with CTO. Please provide any documents showing that the board was made aware of this relationship, and that it was discussed and approved at the board level, or confirm that none exist.

Please provide any documents that explain the board's or CTO's reasoning behind nominating Mr. Davison to the board of directors after the entity both he and CTO Chief Executive Officer William McMunn are associated with (SunTrust Bank, East Central Florida) refused to build the bank it was contractually obligated to build on land bought from CTO. The pattern established with Mr. Olivari and Mr. Davison of CTO's board rewarding people whose affiliates refuse to honor contracts with CTO by nominating them to CTO's board of directors raises serious doubts that the affairs of CTO are being properly administered. Within the scope and timeframe of this demand, what documents exist to provide an explanation for this phenomenon? Please provide all documents related to this or confirm that none exist.

 Documents related to CTO's ownership interest in, business dealings of, staffing of or acquisitions of real property in cooperation with, Indigo Clermont LLC since its formation in 2005.

Please confirm that all responsive documents were produced.

Page 9 Consolidated-Tomoka Land Co. August 29, 2008

14, Documents reflecting the list of properties CTO has available for sale in 2008, including, but not limited to, documents showing: (a) how and why such properties were determined to be sold; and (b) the size (in acres) of such properties.

No documents were produced that are responsive to parts (a) and (b) of this item. Please provide a current list of the properties available for sale in 2008 or confirm that none exists.

Please provide all documents showing how CTO determines what acreage to sell and how it sets the prices, including all documents containing analysis and review of comparable listings and transactions, presentations to the board or committees or subcommittees showing that the sales prices reflect fair market value and that selling land at these prices is the best potential use of the land (versus self-development or holding the land until a future time), or confirm that no such documents exist.

15. Minutes of all meetings of the board of directors and board committees from January 1, 2005 to the present.

Please confirm that all minutes of board, committee and sub-committee minutes of CTO and all of its subsidiaries for the requested period were produced.

The July 27, 2005 board presentation (cto-071408-No9-BoardPresent-Golf-1031-000230) states that "management is constantly in the market for opportunities to acquire large tracts of raw land in the path of future development"; the October 26, 2005 Board presentation (cto-071408-No9-BoardPresent-Golf-1031-000239) states that "on an ongoing basis, Management will be comparing alternatives for funding wholesale acquisitions of raw land," and the April 23, 2008 report to directors mentions the possible acquisition of a "3,400 acre raw land opportunity in Ft. Myers, FL" (cto-071408-No9-BoardPresent-Golf-1031-000308). Please provide any analysis done, presentations given to the board or otherwise prepared by management or outside advisors, and any other documents related to the strategy of acquiring further raw acreage or confirm that no such documents exist.

Please provide all memos between CTO management and its board, such as the memorandum referenced at the bottom of page cto-071408-MgmtMinutes2005-2008-000079 ("WHM to send possible memo to the Board re: Charter Amendments after election").

Regarding the SunTrust repurchase (see cto-06-13-2007-BoardMinutes-000104), were any directors considered interested or related parties at the time of the transaction (given that CTO board member William Davison was President and CEO of SunTrust Bank of East Central Florida at the time, and CTO CEO William McMunn was on the board of SunTrust Bank of East Central Florida at the time)? What information, if any, was provided to the audit

Page 10 Consolidated-Tomoka Land Co. August 29, 2008

> committee, other committees or subcommittees, auditors and outside counsel regarding this potential conflict of interest? Please provide a copy of all related documents or confirm that no such documents exist.

The board minutes state that KPMG reviewed the SunTrust transaction. Please provide the documents relating to this review or confirm that none exist.

What other transactions has KPMG reviewed during the period covered by the Adviser's demand for books and records? Please provide all related documents or confirm that none exist.

The audit committee minutes do not reflect any discussion regarding the potential conflict of interest presented by CTO and LPGA International purchasing insurance policies from or through Brown & Brown, Inc., of which John C. Adams was executive vice president while also serving as a CTO board member and a member of CTO's audit committee. Do any documents exist relating to any discussion or analysis of this potential conflict of interest? Was this potential conflict reviewed by the audit committee, outside counsel and auditors? Did Mr. Adams recuse himself from any discussions related to this matter? Please provide all documents relating to such review or confirm that no such documents exist.

16. Minutes of all meetings of the board of directors and board committees prior to January 1, 2005 relating to any of CTO's Section 1031 exchanges or to the LPGA golf course.

Several presentations to the board are incomplete and are missing multiple pages (for example, cto071408-No9-BoardPresent-Gofi-1031-000191 goes from page 13 to page 16; cto-071408-No9-BoardPresent-Golf-1031-000226 presentation starts on page 14). Please provide full copies of all management presentations given to the board and all committees and subcommittees.

17. All internal memoranda, analyses and presentations that relate to any of the foregoing items.

Except for e-mail, no electronic documents have been produced by CTO. Surely, CTO has electronic documents, such as management presentations, executive summaries, financial accounting files, etc. These electronic documents must be produced.

CTO produced board presentations and certifications from Grant Thornton LLP from years prior to 2005, but not for later periods. Please produce all subsequent accountants' presentations and certifications or confirm that none exist. Page 11 Consolidated-Tomoka Land Co. August 29, 2008

> Finally, please provide a copy of CTO's document retention policy, practices and procedures, and advise who at CTO has primary responsibility for Sarbanes Oxley compliance, or confirm that no such documents exist.

The Adviser requests that the documents CTO produces in response to this demand be organized in accordance with the above list. In accordance with Florida law, the Adviser is prepared to inspect and copy such additional documents at CTO's principal office on Thursday and Friday, September 11 and 12, 2008.

Plcase direct any questions regarding the statutory demands contained in this correspondence to our special Florida counsel, Ronald Albert, Jr. (305.373.9474) or Mark F. Raymond (305.373.9425) of Broad and Cassel, One Biscayne Tower, 2 South Biscayne Boulevard, Miami, Florida 33131, or to our legal counsel, Patricia Poglinco (212.574.1247), or Fola Adamolekun (212.574.1320), of Seward & Kissel LLP, One Battery Park Plaza, New York, New York 10004.

Sincerely yours, David J. Hinters

David J. Winters, Managing Member Wintergreen Advisers, LLC



Consolidated-Tomoka Land Co. 1530 Cornerstone Blvd., Ste. 100 (32117) P.O. Box 10809 Daytona Beach, Florida 32120-0809 (386) 274-2202 (386) 274-1223 Facsimile E-mail: CTLC@consolidatedtomolca.com

VIA Federal Express

October 17, 2008

Mr. David J. Winters Wintergreen Advisers, LLC 333 Route 46 West, Suite 204 Mountain Lakes, NJ 07046

Dear Mr. Winters:

Below please find the responses of Consolidated-Tomoka Land Co. ("the Company") to your August 29, 2008 letter. We have attached a copy of that letter and marked the question subparts consistent with our responses to those subparts. As indicated in this letter, certain additional information is enclosed.

Question #1

- A. Consistent with the Florida law on shareholder inspections, the Company made available our original source records for the specified time period on all closed sales and 1031 income property purchases, as well as our financial records, corporate minutes and various other documents. Over a period of approximately five weeks, Wintergreen Advisers, LLC ("Wintergreen") inspected and scanned over 75,000 pages of records. We have included a separate vendor list (Exhibit A) so that Wintergreen can match the full name or vendor number with the truncated names in the financial reports.
- B. Indigo Commercial Realty Inc. ("ICR") financial records were inspected and scanned by Wintergreen as they are included in the financial statements of Indigo Development Inc. as a division.
- C. Attached as Exhibit B is a list of all subsidiaries, related parties, and special purpose entities of the Company. Any financial information relating to the

Company's subsidiaries or special purpose entities has been provided in the financial information previously inspected and scanned by Wintergreen.

D.

E.

F

To the best of our knowledge, all management presentations that were responsive to your prior requests have been provided.

To the best of our knowledge, all seller or subsidiary financing documents, if applicable to any such sale, were included in the contract files Wintergreen inspected and scanned, with the exception of two loan closing statements related to a MSKP Volusia Partners' transaction and to the Building Exchange Company transaction, copies of which are attached as Exhibit C.

All political contributions were made by checks drawn on the donor company's account and are shown in the financial records provided to Wintergreen. No inkind contributions were made. Charitable contributions are also shown on the financial records previously provided. The Company also transferred road impact fee credits to Halifax Habitat for Humanity as a donation toward the construction of two homes in 2008 at the rate of approximately \$2,174 per home. We have agreed to donate credits for a total of twelve Habitat homes.

Wintergreen inspected and scanned all sales transactions for the last 5 years. Two sales in 2006 (the sale of a surplus building in downtown Daytona Beach to Bethune-Cookman University for a new nursing school and the sale of a 28-acre site to the City of Daytona Beach for a new police headquarters facility near an area of current development on Company property) included the Company taking a charitable deduction on the difference between the appraised value and the contract price. The Company also donated 25.5 acres to the Volusia County School Board in 2007 for the immediate construction of a new elementary school, and also donated 11.4 acres to Volusia County in 2006 for a new gun range to move the existing range away from residential development. Charitable transactions were generally disclosed in our Annual Reports on Form 10-K for the fiscal years ended December 31, 2006 and December 31, 2007.

G.

There are no employment contracts.

H.

See responses above.

#### Question #2

Α.

A "Read Around" file is one or more file folders continuously routed around the office to all managers and includes, for example, such items as magazines, invitations to seminars, monthly letters from trade groups and charities, newspaper clippings, notices of new regulations, letters and thank you notes received, that may be of interest to one or more of our managers. After a read around file has been circulated, the contents are routinely thrown away. Therefore, there are no saved "read around" files for Wintergreen to inspect or scan. Enclosed is the letter referenced in the cited e-mail (Exhibit D), which relates to Halifax Hospital. This letter is in a current file on Halifax Hospital and was not part of closed sale file that Wintergreen scanned.

в.

C.

To the best of our knowledge, all responsive files and e-mails have been provided. Cornerstone Office Park Owners Association Inc. is a commercial property owners' association that manages and maintains the platted common areas of the office complex where the Company leases its office space.

Charles Wayne Group Ltd. ("CWLTD") was a development venture founded in 1987 between the Company and four local businessmen with development, building, and brokerage expertise. In 1990, the Company acquired all of those businessmen's interests in CWLTD and later changed the name to Indigo Group Ltd. ("IGL"). IGL is a wholly owned subsidiary of the Company. Its financial records for the requested period were provided to Wintergreen for inspection and scanning. Charles Wayne Properties ("CWP") is an unrelated company. One of the principals of CWP is one of the four CWLTD businessmen referenced above. CWP acted as the seller's broker in some of our 1031 purchases and has brought prospective purchasers to the Company for land purchases. To the best of our knowledge, CWP was paid a commission on only one sale of Company land during the requested inspection period.

As an introduction to our responses to questions 2.D, B, and F below, the Board of Directors of the Company (the "Board") entrusts management with the day-today operations of the Company's business. Our senior management team are talented professionals who know and understand our business, and have many years of experience. They are charged with the responsibility to use their best business judgment in discharging their responsibilities including the selection of title agents, environmental consultants, engineers, surveyors, appraisers, contractors, and other consultants to assist the Company in the sale, purchase, and development of real estate. In consultant selection, management uses good

> common sense and exercises sound business judgment and practices in selecting such service providers. Factors considered include, but are not limited to, price, quality of service, timeliness of service, knowledge, and expertise. Often multiple quotes are obtained for certain services or for acquisitions in other locales.

In Florida, the rates charged for title insurance are established by the State and are referred to by the title insurance industry as "promulgated" rates. The rates charged are based on the purchase price of the properties to be insured. Additionally, a Florida court decision allows a title agent's portion of the promulgated rate to be negotiated. As a result, in the sale of Company properties, we have negotiated with the title insurance agents that the premium charged to the Company is typically an amount equal to approximately two-thirds (2/3) of the promulgated rate (we also routinely negotiate other closing costs). We allow the buyer, if the buyer so chooses, to select its own title agent provided that the Company is not required to pay more than approximately two-thirds (2/3) of the promulgated rate. In addition to discounting the fee, title agents must have knowledge of our properties, be professional and responsive and provide accurate and timely services.

Please see paragraph immediately before response D above.

Please see paragraph immediately before response D above. First American Title Insurance Company is one of the largest national title insurance companies and is part of First American Corporation, a Fortune 500 company. First American Title purchased Volusia Title Services, Inc. in April 2005. After the purchase, we have continued to receive excellent, quality service at competitive prices from Volusia Title. First American Exchange Co., LLC ("First American Exchange") acts as our intermediary, and we believe that using Volusia Title and First American Exchange helps facilitate our sales that utilize Section 1031 exchanges. Our Company has no other relationship with Volusia Title Services or First American Exchange other than the business relationship disclosed herein.

First American Exchange provides the Company with 1031 intermediary services based on an agreed fee schedule. Our experience with First American Exchange has been excellent in terms of service, responsiveness, and reliability. For transactions outside of Florida, First American Exchange is one of the resources used by the Company in selecting and securing quality professionals to provide due diligence and other services in those 1031 acquisitions.

4

D.

E.

F.

G.

H.

I.

We are providing hard copies (Exhibit E) of the portion of the Gorter (activity) report listing all sale closings for the years 2003 to 2007. The portions not provided relate to transactions that did not close, or pending and non-publicly disclosed transactions.

Wintergreen has inspected and scanned the Silver Holly closing file. The sales contract provided that Tri-Square Realty, a company related to Silver Holly and the Root Company, was to be paid a "co-brokerage" commission consistent with Indigo Commercial Realty's published commission schedule. It is very common for real estate companies to have a related or captive brokerage company for cobroking transactions, no different than the Company's wholly owned subsidiary ICR.

As part of Mr. Voges' employment with the Root Company, he is the resident agent and a director of Tri-Square Realty, but he is not a licensed real estate broker or salesman. He did not receive any commission or other compensation from the transaction.

Because Silver Holly is a related entity of the Root Company, which is managed by Mr. Voges, who is also a director of the Company, the Company took the necessary steps to address any potential conflict of interest on the part of the Company or Mr. Voges.

Prior to management executing the contract, it met with then Chairman of the Board, Bob D. Allen, to review the contract terms. The contract was also discussed at an Audit Committee meeting with outside auditors in attendance. This contract, which was within management's approval authority and did not require Board approval, but was nonetheless disclosed and discussed at the next board meeting. It was determined that there was no interest that interfered in any material way with the interests of the Company because Silver Holly paid fair market price for the property and under similar market terms and conditions that would be offered to a third party buyer, including the real estate commission. The sale subsequently closed, and two office buildings were built by Silver Holly. The sale was disclosed in our Annual Report on Form 10-K for the fiscal year ended December 31, 2004 and the Proxy Statement for our 2005 Annual Meeting of Shareholders as a related party transaction.

See response H. above.

J.

Under our Code of Business Conduct and Ethics, it is the obligation of our directors, officers, and employees to disclose any conflict of interest. This policy does not prohibit a director, officer, or employee from buying property from the Company or doing business with a company that purchased property from the Company. A conflict of interest occurs when an individual's private interest interferes in any material way with the interests of the Company as a whole; for example, such a conflict would arise if the transaction was not an arm's length transaction at market terms and conditions or if special consideration was given that is not available to others and results in personal gain to that director or employee.

It is permissible for officers, directors, and employees to do business with vendors that are doing business with the Company provided that their private interest does not interfere in any material way with the interests of the Company as a whole, such as by receipt of special treatment or discounts not available to others because of their position with the Company. Other than our Code of Business and Ethics (which was adopted on April 28, 2004) and our Code of Ethical Conduct for Senior Financial Officers, we do not have any additional written policies on conflicts of interest.

#### Question # 3.

The Company has provided the relevant information sufficient for Wintergreen to perform its evaluation, including but not limited to our development manuals, pro forma financial statements, market studies, project budgets, financial documents, and contracts for vertical construction of our Mason Commerce Center.

Question # 4.

The term "paid outside of closing" refers to the fact that no commission was paid at closing to the Company's wholly owned subsidiary ICR. ICR is usually involved in Company transactions and named in the contract as our broker. This creates a co-broker situation common in the industry such that the buyer's broker has an expectation to receive only one-half (½) of the normal commission. Because ICR is an affiliate of the parent company, a commission check is not issued to ICR. Further, ICR does not pay any commissions to Company employees related to Company transactions. A review of the financial records already provided to Wintergreen will confirm this.

Question # 5.

The Company believes that it has provided all responsive information. The sections not provided to Wintergreen were either non-responsive or contained forward-looking non-public information.

Question # 6.

A. An income property report is provided to the Board at every Board meeting. In addition, a verbal presentation is presented by management followed by Board discussion. Wintergreen was provided with copies of these Board reports. Annually, at the July Board meeting, the Board reviews the currently approved business strategy and discusses and approves any modifications. Any significant modifications are reported in our Annual Report on Form 10-K.

- B. The Company is receiving full rent on 100% of its income property portfolio. One of our tenants, CVS, closed four stores after its acquisition of Eckerd drug stores. Notwithstanding a store closure, the lease remains in full force and effect with all obligations of the lessee being fulfilled. Under the leases, CVS has the sole right to sublease these properties if it chooses to do so. To date CVS has sublet two of these properties, but CVS remains obligated to the landlord under the lease terms.
- C. The majority of our portfolio of income properties are triple-net leases, and as such it is the lessee's responsibility to maintain the properties and pay all expenses. Two properties, a Best Buy and a Dick's Sporting Goods located near Atlanta, share certain common area maintenance. The Sembler Company manages the common maintenance, and the expense is billed back to the two lessees. Regarding other Company income properties, our corporate staff, working with our lessee's real estate/facilities managers and store managers, monitor each property including periodic site inspections by our staff.

Question # 7.

A. Wintergreen was provided with our three internal Development and Income Properties Operations Manuals, which contain the Company's strategies, plans, and operations. In addition the Company has consistently communicated its operating plan and any changes thereto through its Annual Reports on Form 10-K and other periodic reports and press releases.

> B. Most of the Company's leases include multiple options to extend the term with adjustments in rent. Our first requirement in evaluating a potential 1031 property is the potential long-term value of the real estate. We annually reevaluate each property.

Management and the Board are aware of the various options available to the Company if the lease term expires while the property is owned by the Company. The options available include the sale of the property, the lease of the property to a similar user or the same user, and the renovation of the property for another use, which could include the sale or lease of the renovated property. Part of Management's selection process is a short and long-term evaluation of each property based on location, strength of the market area, and opinion of potential residual value at the end of the lease term.

#### Question # 8.

The Company has provided this information to Wintergreen.

#### Question # 9.

- A. The Company has provided Wintergreen with all relevant copies of e-mails sent to and received from the Ladies Professional Golf Association, LPGA International, and Buena Vista Hospitality Group ("BVHG"). The Company believes that your request to also receive copies of all e-mails between BVHG employees that were not sent to the Company is beyond the reasonable scope and stated purpose of Wintergreen's initial request.
- B. Regardless of response A above, BVHG is willing to provide copies of its employees' e-mails relevant to LPGA International daily operations, provided that a mutually acceptable confidentially agreement is signed and that it is compensated by Wintergreen for the full direct and indirect cost of reviewing and providing such e-mails. These terms were outlined in our counsel's letter to your counsel dated September 16, 2008.
- C. Wintergreen was provided with hard copies of all relevant LPGA International financial information, which was inspected and scanned by Wintergreen. The Company has no additional obligation to provide the same information in an electronic format.

- D. The Company believes that the financial information provided to Wintergreen, which included financial statements and a journal of every check written, is sufficient for Wintergreen's stated purpose. There is no reasonable business purpose in your request to have the Company provide boxes full of information that would include such things as weather reports, mechanics' inspection reports, food order lists, banquet contracts, starters' check off sheets, advertising copy, menus, and similar such items. The Company does not have the time, manpower, or other resources to allocate to provide Wintergreen with such minute detail.
- E. To accommodate Wintergreen's stated purpose, we have provided a year over year (2001-2007) comparative summary (Exhibit F) of annual operations by operating units, which include average rounds, complimentary ("comp") golf rounds, average rates, and food and beverage ratios. LPGA capital plans were previously provided to you. We are including a current staffing level summary (Exhibit G-1). BVHG does have a charge account established. The charge account records are attached as Exhibit G-2 and show a total of \$764.79 charged for meals from January 1, 2003 through September 30, 2008.
- F. The former on-site General Manager of LPGA International operations, a BVHG employee, provided written and oral reports at each Board meeting. In February 2007 that employee resigned, and the LPGA International management team was subsequently reorganized. The GM position was not filled. The CEO, as president of Indigo International Inc., has been meeting regularly with the BVHG management team for LPGA International to more closely monitor performance. After the reorganization, the Board reports were changed with the Controller presenting the financial performance, and the CEO updating the Board on all operational issues. Any relevant board presentations have been provided.
- G. As part of the relocation of the Ladies Professional Golf Association ("LPGA") to Daytona Beach, the LPGA was to receive certain comp golf rounds for their players, headquarters staff, and business guests. These rounds are included within the comp golf round totals. The Company also provides 12 complimentary social memberships to key LPGA managers. The LPGA is responsible for all charges made on these membership accounts.

All LPGA International full-time employees can play golf during non-working hours on a "space available" basis. All employee rounds are counted in the comp golf round totals.

> The Company currently has five full golf memberships for its senior managers. Those employees, their family members, and guests receive complimentary golf, but must pay for their personal food and merchandise. Other Company managers may play golf on the same space available basis as LPGA International employees. All Company play is included in the comp golf round totals.

The majority of our golf play is daily fee. The Club currently has 74 full golf memberships and 34 social memberships. Our former Chairman, Bob. D. Allen, currently enjoys an honorary full golf membership (no monthly dues), but pays all personal charges. There are no other honorary, complimentary, or reduced rate memberships. LPGA International or the Company donates a modest number of "complimentary" golf rounds to certain local charities for fundraising purposes. Comp golf rounds donated to charities are generally restricted to off peak play.

The Company limits this practice to local charities that it supports. The Director of Golf Operations is responsible for monitoring all comp golf rounds.

#### Question # 10.

The Company previously addressed this question in its May 14, 2008 response to Wintergreen. Mr. Olivari is a well-respected, local businessman and principal of a local CPA firm. The Board was interested in recruiting Mr. Olivari, in part, because of the additional expertise he would add to our Audit Committee. During initial discussions with Mr. Olivari, he disclosed that he had recently joined the Halifax Foundation Board, which raises money for special needs of Daytona Beach's local tax-supported public hospital. This was several years after the Company closed on the sale with Halifax Hospital. He also volunteers his professional services (as do other financial experts) on Halifax Hospital's Finance and Budget Committee, which provides budget recommendations and financial review. It is purely an advisory committee. After thorough questioning, it was determined that Mr. Olivari's positions did not cause a conflict of interest based on the following facts:

- Mr. Olivari is not an employee or board member of Halifax Hospital.
- The sale to Halifax Hospital was consummated several years before Mr. Olivari was considered for a Company Board seat and before he volunteered his services on the Foundation Board and Finance and Budget Committee.

> The Foundation and Finance and Budget Committee have no involvement in or decision making over the Halifax land purchase or its development.

Additionally, Mr. Olivari has stated that should any Halifax Hospital issues come before the Board he would recuse himself. He likewise would recuse himself if any Company issues come before either of his voluntary positions with Halifax.

The Halifax Hospital sale did not require Halifax Hospital to build a hospital on the purchased property as approval of new hospitals is regulated by the State of Florida. It simply restricted the land to medical uses including a hospital and required Halifax to construct a hospital office building and a medical services building within two certain time periods. Halifax's failure to meet either of these obligations would terminate the one mile non-competitive hospital restriction placed on other Company property at closing. Further, the covenants provided the Company with the option to repurchase each of the two prime corners at the original purchase price if the required buildings were not constructed by the dates specified in the covenants. Wintergreen's assumption that Halifax's actions to date have hurt the values of the Company's adjacent property is incorrect.

#### Question #11

The Board was not notified of any loans Mr. McMunn or his family members received from SunTrust. The Company has no policy prohibiting employees from doing business with companies that purchase Company land or have an ongoing business relationship with the Company so long as the individual's private interest does not interfere in any material way with the interests of the Company as a whole. (See response to question #2.J)

Mr. McMunn has provided the Board with a written explanation of the personal and family SunTrust loans and his SunTrust Advisory Board position. That letter is attached as Exhibit H.

#### Question #12

А.

As to Wintergreen's question #12(b), please see response to question #11 above and Exhibit H. Mr. Davison's abilities and qualifications were well known to the

> Company and its directors. When Mr. Davison announced his decision to retire from SunTrust, the Board recruited him as a Board candidate. As stated in other correspondence to you, the Company notified SunTrust of its election to repurchase the property before Mr. Davison became a member of the Board. Only the actual closing took place after his election to the Board. There are no relevant documents related to Wintergreen's question #12(c) as the Board considered the qualifications of Mr. Davison as a director nominee not those of his then employer.

- B. As the senior Volusia County bank official for SunTrust, Mr. Davison periodically executed documents such as partial releases of mortgages. No releases related to the Company's SunTrust loan were signed by Mr. Davison after he became a director.
- C. Mr. Davison was chosen for his business and banking knowledge and local contacts. SunTrust's decision not to build a branch bank within the specified time period was the result of a change in SunTrust's corporate strategy, and was not a consideration in our Company's decision to vet him as a director. The contract terms provided for a mutually agreeable remedy for non-construction repurchase at our option at the original sales price. In fact, SunTrust asked the Company to waive the build obligation to allow them to "land bank" the site for future use, which request was not granted by the Company because we did not believe it was in the Company's best long-term interest. We believe the market value of this property at the date of the repurchase was considerably higher than that paid by SunTrust in 2004.

#### Question #13

Indigo Clermont LLC is an entity that was formed for the 1031 purchase of one of our CVS stores in Clermont. Special purpose entities are utilized in reverse 1031 transactions. None of our special purpose entities have separate bank accounts. We believe that all responsive documents were produced.

#### Question #14

A. .

We are again providing a copy of our current inventory of land available for sale or lease (Exhibit I). In March 2008, the Company met with Fred Perlstadt of Wintergreen and your independent real estate consultants and provided them with written and oral information.

B. The Company's CEO, Chief Financial Officer, and Manager-Land Holdings work together as a committee to set asking prices for property. The Company strives to keep a diversified inventory of properties based on our master "Activity Center" plan. Prices are determined based on the location, proposed use and density. The Manager-Land Holdings monitors various real estate information, tracks current real estate closings, and contacts Realtors and appraisers to keep current on land prices and sales. This information is used to periodically modify our current price list as needed.

The Company receives feedback from our potential customers, Realtors, and appraisers that our prices are consistently at the top of the market. As Daytona Beach's largest owner of vacant land, the Company's pricing largely sets the market.

Because the Company prices our land at the top of the local market and generally does not discount to make a sale, the absorption of our land is naturally controlled by market conditions.

The Company's self-development is limited to certain types of uses. For example, the Company would not attempt to self-develop such uses as schools, hospitals, hotels, franchised restaurants, and retail shopping. The selfdevelopment of office buildings with some pre-leasing, flex office warehouses, and large warehouse buildings tied to pre-leases are examples of currently approved self-development projects. We have our greatest expertise with these uses, our current staffing levels are sufficient to manage them professionally, and these projects would qualify for future 1031 tax treatment.

Question #15

A. We believe that all relevant and responsive information has been provided.

B. The Company looks for possible large land acquisitions with potential similar to our existing land holdings, provided the purchase does not create significant new debt. During the recent real estate boom, prices were driven up to the point where it did not make business sense to acquire and hold large tracts of land for future development. With today's real estate devaluation, it is possible that certain potential large land acquisitions will arise and make good business sense. The 3,400-acre property mentioned was not an appropriate investment because it was overpriced, and consequently it was not presented to the Board.

- C. This memo was sent to the Board and the issue had been discussed at Board meetings prior to the date of the memo. This memo related to certain ballot initiatives proposed by Volusia County that our Company, the City of Daytona Beach, and many others opposed. All amendments but one, school concurrency, were defeated. A copy of the memo is attached as Exhibit J. All relevant information requested has been provided to the best of our knowledge.
- D. Your question was addressed in our response to questions 11 and 12 above. You also have copies of various Company minutes regarding your inquiry.
- E. KPMG reviewed the same documents that were provided to Wintergreen. The Company has no access to any KPMG work papers.
- F. KPMG, together with other audit functions, reviews Company sales closings and 1031 purchases. The Company has no access to any internal work papers of KPMG done by their employees during the audit.
- G. The Audit Committee and the Board were well aware of Mr. Adams' employment with Brown & Brown, Inc. ("Brown & Brown"), a major national insurance brokerage business headquartered in Daytona Beach. Mr. Adams, prior to his retirement, was principally engaged in Brown & Brown's acquisitions of new insurance agencies and was not the agent for our business, nor did he receive any compensation from our account. Mr. Adams is the Board's resident expert on insurance coverage and market rates.

Brown & Brown's responsibilities as our independent agent are to advise the Company on suitable coverages and to bring multiple quotes for each line of business. Final selection of vendors is a management decision, not a Board decision. Consequently, Mr. Adams never voted on Company insurance coverage or the retention of Brown & Brown as our agent.

In 2006, the Company employed an out of the area independent insurance professional to review our coverages and check quotes and ratings of companies recommended. Aside from a few minor recommendations that were adopted by the Company, the report indicated that the Company was getting quality coverage from strong companies at very competitive prices.

Mr. David J. Winters Wintergreen Advisers, LLC October 17, 2008

Question #16

Sections that are missing were not provided because they were non-responsive to your request.

Question #17

A. To the best of our knowledge, Wintergreen has been provided with hard copies of all relevant and responsive documentation which Wintergreen scanned.

- B. Grant Thornton L.L.P. ("Grant Thornton") was engaged by the Audit Committee to document and test the Company's system of internal controls. In that role, Grant Thornton essentially acts as the internal auditor of the Company. Pursuant to the Company's agreement with Grant Thornton, all work product/or reports are prepared solely for the internal use of the Company's management, employees, and Board of Directors.
- C. We are providing a copy of our records retention policy (Exhibit K). Our Audit Committee has the primary responsibility for oversight of Sarbanes Oxley compliance for the Company.

It is the Company's view that we have provided more than sufficient information and explanations to fully address all of the concerns raised in the last several Wintergreen letters.

The Company believes that the underlying and unresolved issues that have created the current strained relations involve a philosophical difference, centered around Wintergreen's desire that the Company: (1) discontinue the outright sale of our lands in favor of self-development or land leases; (2) discontinue our 1031 tax-fee exchange and diversified reinvestment strategy into triple-net lease properties throughout the southeast; (3) discontinue our current quarterly dividend; and (4) establish an aggressive stock repurchase program.

If we have incorrectly stated any of these core differences that separate the parties, which we base on our interpretation of your prior correspondence and conversations with the Board and management, we would respectfully request that you inform us so we may properly address them.

Mr. David J. Winters Wintergreen Advisers, LLC October 17, 2008

In today's turbulent economic and real estate markets, the Company, Wintergreen, and all of the other shareholders would best be served if we sit down and attempt to reach a consensus on the major issues of disagreement, rather than continue to exchange letters and fulfill information requests that take up valuable management time and corporate resources or both companies.

We look forward to scheduling a meeting.

Sincerely,

William H. McMunn President and Chief Executive Officer

Enclosures

cc: Board of Directors of Consolidated-Tomoka Land Co. Robert F. Apgar, Esq. David A. Jones, Esq., Holland & Knight Tom McAleavey, Esq., Holland & Knight

F:/CORPORATE/WINTERGREEN/wesponse WG Aug 29 08.DOC

SEP - 2 2008



August 29, 2008

#### VIA TELECOPY AND FEDEX

Consolidated-Tomoka Land Co. c/o Linda Crisp, Corporate Secretary 1530 Cornerstone Blvd., Suite 100 Daytona Beach, FL 32117

#### Re: Demand for Inspection of Corporate Records by Shareholder

Dear Ms. Crisp:

As we wrote to you on May 30, 2008, Wintergreen Advisers, LLC (the "Adviser") may be deemed to beneficially own 1,481,474 shares of common stock, par value \$1.00 per share, of Consolidated-Tomoka Land Co. ("CTO"). The Adviser desires to inspect and copy certain of CTO's books and records. In our May 30<sup>th</sup> letter, the Adviser made a formal demand to inspect and copy such records pursuant to Section 607.1602, Florida Statutes. The inspection is being conducted pursuant to Florida law for the purposes of (a) enabling the Adviser to determine whether the affairs of CTO are being properly administered by CTO's corporate officers and (b) ascertaining the value of CTO's stock.

In fulfilling these purposes, the Adviser met with CTO representatives at CTO's offices in Daytona Beach on various dates this summer to inspect and copy books and records of CTO. To date, the books and records made available to the Adviser have omitted numerous books and records described and sought in the initial demand. Although CTO is legally obligated under Florida law to be fully responsive to our initial requests, to this point CTO has been anything but fully responsive. We reiterate our initial demand and specifically demand full and complete responses. Set forth below are the items we described in our initial demand followed, on an item-by-item basis, by an explanation as to how the books and records produced to date by CTO do not adequately respond to the initial demand.

 Documents (for purposes of this letter, the word "documents" is defined in the broadest possible terms, and includes electronic records and e-mail) related to CTO's day-to-day financial operations over the past three years, including, but not limited to, any and all: (a) financial statements; and (b) documents showing CTO's cash expenses, categorized by type of expense.

A Wintergreen was not provided with any electronic documents relating to CTO's finances (i.e., files from any accounting software). There are many instances where the paper files Wintergreen scanned are truncated (see, for example, cto-

Wintergreen Advisers, LLC | 333 Route 46 West | Suite 204 | Mountain Lakes, NJ 07046

age 2 Consolidated-Tomoka Land Co. August 29, 2008

> 06-12-08-2005-IndigoDevGrp-fi-000037). Please provide all electronic documents which are responsive to our requests, whether such demands are onsite, archived or otherwise organized or maintained.

- B Wintergreen was not provided financial records related to CTO subsidiary Indigo Commercial Realty. Wintergreen demands these records, both paper and electronic documents, along with financial records for any other subsidiaries not previously provided.
- C Please provide a complete list of all subsidiaries, related parties, affiliated companies, special purpose entities, etc., whether active or dormant.
- D Please provide all management presentations or executive summaries, both paper and electronic format, that are responsive to all of the items in this letter (not specific to Item 1).
- E Please provide documents related to any loans outstanding on seller-financed transactions.
- F Please list all political and charitable contributions made (whether in cash or in kind, such as land or services) during the request period.
- G Please provide copies of all employment contracts for executives of CTO and its subsidiary companies.
- H Please provide all responsive documents related to these points or confirm that none exist.

2. Documents related to CTO's real property transactions, including Section 1031 exchanges, over the past five years, including, but not limited to: (i) closing statements; (ii) information regarding the buyers, sellers, lenders, title agents, attorneys, brokers, Section 1031 exchange constituants and any other individuals or institutions involved in such transactions; and (iii) information regarding how funds were transferred pursuant to such transactions and to whom such funds were transferred.

- A May 19, 2008 e-mail from William McMunn mentions a letter regarding the Halifax Hospital deal is in a "read around file." Neither this file nor "read around files" related to any of CTO's other real property transactions was produced. Please produce all these files, whether in paper or electronic format, or confirm that none exist.
- B Please provide all documents relating to transactions with Cornerstone Office Park Owners Association or confirm that none exist.
- C Please provide any documents describing CTO's relationship with the Charles Wayne Group. Apparently, the Charles Wayne group was at one time affiliated

with CTO and now acts as a broker on many of CTO's land sales and income property transactions. Please provide all documents that relate to fees, commissions or other consideration paid to the Charles Wayne Group, as well as all documents detailing any existing business relationships between CTO and the Charles Wayne Group, or confirm that none exist.

- D CTO did not provide any information regarding why CTO routinely chooses to utilize Volusia Title Services or Equity Title and Closing Corp. as the title and/or closing agent for its land sales. Please provide any documents that explain CTO's policy/procedure/practice in selecting such agents.
- E Please provide all documents showing that third-party transaction services are put out to competitive bidding or confirm that none exist.
- F Volusia Title Services also appears affiliated with First American Exchange Company, which acts as CTO's intermediary on most of its 1031 transactions. Please provide all documents detailing any existing business relationships between CTO, Volusia Title Services and/or First American Exchange Company and any of their subsidiary and/or parent companies or confirm that none exist.
- G Please provide any Excel spreadsheets or other similar charts or summary documents of corporate record-keeping to organize these transactions, such as the "Gorter report" mentioned several times in board minutes (e.g. cto-071408-MgmtMinutes2005-2008-000079), or confirm that none exist.
- In addition, scanned document cto-062008-2004-SilverHolly-ContNotes-000056 refers to CTO's sale of approximately 4.5 acres of land to Silver Holly Development, LLC in December 2004 for \$1.074 million. As a part of this transaction, Tri-Square Realty, Inc. received a \$42,215.75 commission. CTO board member William Voges is vice president, director and registered agent of Tri-Square Realty. Please provide any documents given to the board or its audit committee that show that this transaction was reviewed and approved by independent directors, outside counsel and auditors, that the directors who approved this transaction were made aware of the commission being paid to Mr. Voges' firm, and that Mr. Voges recused himself from the discussion or confirm that none exist.
- Was CTO's conflict of interest policy complied with in connection with this transaction with Silver Holly? Please produce all documents concerning such compliance for this and all other transactions during the timeframe of our demand or confirm that none exist.
- J The "Code of Business Conduct and Ethics" adopted April 28, 2004 and "Code of Ethical Conduct for Senior Financial Officers" adopted February 5, 2004 state that employees and directors should avoid all actual or apparent conflicts of interest, but do not provide any policy, practice or procedure for evaluating any

actual, apparent or potential conflict of interest. Please provide copies of any such policy and procedures that existed before the January 23, 2007 adoption of CTO's "Related Party Transaction Policy and Procedures" or confirm that no such documents exist.

3. Documents related to the development of CTO's real estate properties over the past five years, including, but not limited to, any and all: (a) information regarding the developers, managers and other individuals or institutions involved in the ongoing development of such properties; and (b) advice or recommendations made in furtherance of the development of such properties, including, but not limited to, any and all documents, CTO board minutes and presentations reflecting how and why the development of the two 15,000 square foot office buildings currently under construction was accomplished.

Very few documents were produced with respect to this item. CTO spent a great deal of time and money on the development of the two 15,000 square foot office buildings, but CTO provided almost no documents, presentations, e-mails, etc. relating to these buildings (such as bids, contractor selection process, budgets, budget variances, tenant projections, commitments, updates to the board, ongoing income projections, etc. regarding the Gateway Commerce Center and any other developments for which CTO has coordinated development), and all related improvements, including clearing, drainage, zoning changes, variances and road and infrastructure development. Please provide all documents related to this or confirm that none exist.

4. Documents reflecting any and all fees paid in relation to CTO's real property transactions and the development of CTO's properties referenced in items 2 and 3 above, including, but not limited to: (a) to whom these fees were paid; and (b) how such fees were paid.

CTO has not produced any documents regarding any commissions paid to Indigo Commercial Realty, commissions paid by CTO to CTO employees, or information regarding "commissions paid outside closing" (see, for example, cto-06-18-08-2003-DaytonaBeachAuto-FinalDocs-000058 – "ICR Paid Outside Closing"). There are multiple references to commissions paid outside closing. Please provide all documents containing this information and any policy/practice/procedure related to the payment of commissions, fees and/or any other consideration or confirm that none exist.

5. Documents reflecting CTO's evaluation of the strategies of purchase of income properties versus the self-development of properties and other alternatives for the development of properties, including, but not limited to, any and all: (a) presentations made to the CTO board; (b) financial projections relating to such evaluation; (c) CTO board minutes from meetings regarding such evaluation; and (d) reports of consultants.

Page 5 Consolidated-Tomoka Land Co. August 29, 2008

> CTO has produced some parts of presentations on this matter, but they are not complete (see item 16 below). The required documents include presentations and summaries that were prepared for or delivered to committees or subcommittees as well as for the full board. Please provide full copies of all responsive presentations and other documents.

6. Documents reflecting the day-to-day operations of CTO's income properties, including, but not limited to, documents reflecting: (a) the costs associated with, and the depreciation of, such properties; and (b) information relating to buyers, sellers, title agents, attorneys, brokers, managers and any other individuals or institutions involved with the purchase and ongoing business of these properties, including, but not limited to: (i) how such individuals or institutions are hired by CTO; (ii) why such individuals or institutions are hired thore often than others; and (iii) how such individuals or institutions are being compensated by CTO, if at all.

- A No presentations to the board or any committees or subcommittees regarding performance of income properties or management's plans for implementing the income property strategy were produced, nor were management reports on the status of these properties or reports by entity. Please provide these documents or confirm that none exist.
- B Please provide all documents showing CTO's efforts to re-lease or otherwise realize value from all income properties which are currently unoccupied by their contracted tenants, which apparently include CVS stores in Sanford, Melbourne, Sebring and Roseland, Florida, or confirm that none exist.
- C Who monitors the performance of income properties and the management companies that are responsible for the day-to-day operations of several of these properties (i.e., the Sembler Company) and how is this monitoring accomplished? Please provide all documents related to this or confirm that none exist.

7. Documents evidencing any and all plans for the numerous and geographically diverse parcels of land CTO will own once the leases on CTO's properties described in item 6 above expire.

No documents were produced for this item. Please provide all documents related to this or confirm that none exist.

Has management or the board discussed what will be done with the various properties when the leases expire? Please provide all documents related to future plans or confirm that none exist.

8. Copies of CTO's lease agreements for income-producing properties, including all exhibits.

Please provide all documents related to this or confirm that all responsive documents were produced.

9. Documents related to the day-to-day operations of the LPGA golf course since the commencement of its operations, including, but not limited to, any and all: (a) financial statements; (b) documents showing the golf course's gross and net income and losses; and (c) CTO board minutes and presentations from meetings regarding the operation of the golf course.

- A No e-mails were produced from the lpgainternational.com e-mail domain, other than from e-mails incoming to CTO personnel from lpgainternational.com accounts. Please provide all responsive emails from the lpgainternational.com domain as well as any other internet domains or e-mail accounts owned or controlled by CTO.
- B Please provide all correspondence and e-mails between CTO and/or LPGAInternational.com, the Ladies Professional Golf Association or the management company, Buena Vista Hospitality Group ("BVHG").
- C As in item 1 above, no electronic documents or files related to the LPGA golf course's finances were produced. Please provide all documents related to this or confirm that none exist.
- D With respect to BVHG, only the contract was produced. Please provide all documents relating to the day-to-day operations of the golf course including, but not limited to, the following reports provided by BVHG (yearly, going back to inception): Annual Operating and Maintenance Plan and five-year Capital Program.
- E Please provide all documents detailing staffing levels and the BVHG charge account, as well as any business-related golf privileges and complimentary memberships, or confirm that none exist. Given that CTO's golf course operations have consistently lost money for approximately the past decade, these documents should be critical to understanding the valuation of the operation and whether or not the golf course affairs are being properly administered.
  - F The January 23, 2008 presentation to the board states on page cto-071408-No9-BoardPresent-Golf-10310000306 "LPGA International operations as well as the LPGA International Financial Statements will be discussed at the Directors' meeting," while previous presentations provided an overview and commentary of LPGA International operations; the same is true of the April 23, 2008 presentation to the board (cto-071408-No9-BoardPresent-Golf-1031-000311). Please explain why this policy was changed and provide any documents that were provided and minutes of discussions that took place at these board meetings or confirm that none exist.

Page 7 Consolidated-Tomoka Laud Co. August 29, 2008

**G** Please provide all management presentations and executive summaries that have not been produced to date regarding rounds played (both paid and complementary), and membership (both paid and complementary, including a list of all persons who hold complementary membership). What services, amenities or privileges are included in the 'free passes'? Who has control of the passes for the free rounds of golf, greens fees, lunches, etc.? Please provide all documents related to this or confirm that none exist.

 Documents reflecting CTO's notification and level of awareness of Mr. Olivari's involvement with Halifax Hospital and its supporting foundation, including, but not limited to, CTO board and committee minutes from meetings regarding Mr. Olivari's nomination and election to the CTO board.

CTO only produced Mr. Olivari's background file. Are there any other documents responsive to this item or more detailed documentation of discussions that were held by the board regarding Mr. Olivari's nomination and fitness to serve as an independent director? Please provide all documents or confirm that none exist.

Please provide any documents that explain the board's or CTO's reasoning behind nominating Mr. Olivari to the board of directors after the entity he is associated with (Halifax Hospital) refused to build the hospital it was contractually obligated to build on land bought from CTO. This broken deal would seem to have caused great financial harm to CTO and its shareholders by depressing the value of CTO-owned land surrounding the hospital site and would therefore raise the question of why CTO would then reward Halifax Hospital by placing Mr. Olivari on the board of directors. Please provide all documents related to this or confirm that none exist.

11. Documents reflecting CTO's notification and level of awareness that (a) William McMunn and members of his immediate family were the recipients of loans from SunTrust Bank granted during the interval between (i) the December 2004 sale by CTO subsidiary Indigo Group to SunTrust Bank of the property located at 2030 LPGA Boulevard in Daytona Beach and (ii) the June 2007 return sale of the same property by SunTrust Bank to Indigo Group and (b) Mr. McMunn sought election to and thereafter was elected in September 2005 to the board of directors of SunTrust Bank of East Central Florida.

No documents were produced that are responsive to this item. Please provide all documents related to this or confirm that none exist.

Was CTO's board made aware of this potential conflict of interest? Please provide all documents related to this or confirm that none exist.

12. Documents related to the decision to recommend the election of William Davison, outgoing president of a SunTrust regional subsidiary, to CTO's board of

Page 8 Consolidated-Tomoka Land Co. August 29, 2008

directors effective April 2007, including, but not limited, to any documents that relate to the consideration, if any, given by CTO to whether (a) outstanding loans from SunTrust to CTO, (b) outstanding loans from SunTrust to Mr. McMunn and members of his immediate family, or (c) SunTrust's failure to build its regional headquarters on the property located at 2030 LPGA Boulevard in Daytona Beach, were relevant to the recommendation of Mr. Dayison's election to CTO's board.

- A CTO only produced Mr. Davison's background file. No documents were produced that are responsive to clauses (b) or (c) of this item. Are there any other documents responsive to this item? Please provide any documents related to this or confirm that none exist.
- B In his background file, on page cto-071408-Davison-000032, Mr. Davison states that "the responsibility for the CTO banking relationship is with the bank officers who are part of the commercial banking unit located in Orlando, FL. Decisions and accountability for the CTO banking relationship are governed by these officers." This would seem to contradict documents cto-062508-2004-SunTrustBank-000205, cto-06-16-08-2003 Bayberry\_ColonyLLC-FinalDocs-000080, cto-06-16-08-2003-Bayberry\_ColonyLLC-GenCorr-000218 and cto-06-16-08-2003-Bayberry\_ColonyLLC-GenCorr-000219, which show that Mr. Davison clearly had a banking relationship with CTO. Please provide any documents showing that the board was made aware of this relationship, and that it was discussed and approved at the board level, or confirm that none exist.
- C Please provide any documents that explain the board's or CTO's reasoning behind nominating Mr. Davison to the board of directors after the entity both he and CTO Chief Executive Officer William McMunn are associated with (SunTrust Bank, East Central Florida) refused to build the bank it was contractually obligated to build on land bought from CTO. The pattern established with Mr. Olivari and Mr. Davison of CTO's board rewarding people whose affiliates refuse to honor contracts with CTO by nominating them to CTO's board of directors raises serious doubts that the affairs of CTO are being properly administered. Within the scope and timeframe of this demand, what documents exist to provide an explanation for this phenomenon? Please provide all documents related to this or confirm that none exist.

13. Documents related to CTO's ownership interest in, business dealings of, staffing of or acquisitions of real property in cooperation with, Indigo Clermont LLC since its formation in 2005.

Please confirm that all responsive documents were produced.

Page 9 Consolidated-Tomoka Land Co. August 29, 2008

14. Documents reflecting the list of properties CTO has available for sale in 2008, including, but not limited to, documents showing: (a) how and why such properties were determined to be sold; and (b) the size (in acres) of such properties.

- A No documents were produced that are responsive to parts (a) and (b) of this item. Please provide a current list of the properties available for sale in 2008 or confirm that none exists.
- B Please provide all documents showing how CTO determines what acreage to sell and how it sets the prices, including all documents containing analysis and review of comparable listings and transactions, presentations to the board or committees or subcommittees showing that the sales prices reflect fair market value and that selling land at these prices is the best potential use of the land (versus self-development or holding the land until a future time), or confirm that no such documents exist.

15. Minutes of all meetings of the board of directors and board committees from January 1, 2005 to the present.

- A Please confirm that all minutes of board, committee and sub-committee minutes of CTO and all of its subsidiaries for the requested period were produced.
- B The July 27, 2005 board presentation (cto-071408-No9-BoardPresent-Golf-1031-000230) states that "management is constantly in the market for opportunities to acquire large tracts of raw land in the path of future development"; the October 26, 2005 Board presentation (cto-071408-No9-BoardPresent-Golf-1031-000239) states that "on an ongoing basis, Management will be comparing alternatives for funding wholesale acquisitions of raw land," and the April 23, 2008 report to directors mentions the possible acquisition of a "3,400 acre raw land opportunity in Ft. Myers, FL" (cto-071408-No9-BoardPresent-Golf-1031-000308). Please provide any analysis done, presentations given to the board or otherwise prepared by management or outside advisors, and any other documents related to the strategy of acquiring further raw acreage or confirm that no such documents exist.
  - C Please provide all memos between CTO management and its board, such as the memorandum referenced at the bottom of page cto-071408-MgmtMinutes2005-2008-000079 ("WHM to send possible memo to the Board re: Charter Amendments after election").
  - D Regarding the SunTrust repurchase (see cto-06-13-2007-BoardMinutes-000104), were any directors considered interested or related parties at the time of the transaction (given that CTO board member William Davison was President and CEO of SunTrust Bank of East Central Florida at the time, and CTO CEO William McMunn was on the board of SunTrust Bank of East Central Florida at the time)? What information, if any, was provided to the audit

Page 10 Consolidated-Tomoka Land Co. August 29, 2008

> committee, other committees or subcommittees, auditors and outside counsel regarding this potential conflict of interest? Please provide a copy of all related documents or confirm that no such documents exist.

- E The board minutes state that KPMG reviewed the SunTrust transaction. Please provide the documents relating to this review or confirm that none exist.
- F What other transactions has KPMG reviewed during the period covered by the Adviser's demand for books and records? Please provide all related documents or confirm that none exist.
- **G** The audit committee minutes do not reflect any discussion regarding the potential conflict of interest presented by CTO and LPGA International purchasing insurance policies from or through Brown & Brown, Inc., of which John C. Adams was executive vice president while also serving as a CTO board member and a member of CTO's audit committee. Do any documents exist relating to any discussion or analysis of this potential conflict of interest? Was this potential conflict reviewed by the audit committee, outside counsel and auditors? Did Mr. Adams recuse himself from any discussions related to this matter? Please provide all documents relating to such review or confirm that no such documents exist.

16. Minutes of all meetings of the board of directors and board committees prior to January 1, 2005 relating to any of CTO's Section 1031 exchanges or to the LPGA golf course.

Several presentations to the board are incomplete and are missing multiple pages (for example, cto071408-No9-BoardPresent-Gofl-1031-000191 goes from page 13 to page 16; cto-071408-No9-BoardPresent-Golf-1031-000226 presentation starts on page 14). Please provide full copies of all management presentations given to the board and all committees and subcommittees.

17. All internal memoranda, analyses and presentations that relate to any of the foregoing items.

- A Except for e-mail, no electronic documents have been produced by CTO. Surely, CTO has electronic documents, such as management presentations, executive summaries, financial accounting files, etc. These electronic documents must be produced.
- B CTO produced board presentations and certifications from Grant Thornton LLP from years prior to 2005, but not for later periods. Please produce all subsequent accountants' presentations and certifications or confirm that none exist.

Page 11 Čonsolidated-Tomoka Land Co. August 29, 2008

C Finally, please provide a copy of CTO's document retention policy, practices and procedures, and advise who at CTO has primary responsibility for Sarbanes Oxley compliance, or confirm that no such documents exist.

The Adviser requests that the documents CTO produces in response to this demand be organized in accordance with the above list. In accordance with Florida law, the Adviser is prepared to inspect and copy such additional documents at CTO's principal office on Thursday and Friday, September 11 and 12, 2008.

Please direct any questions regarding the statutory demands contained in this correspondence to our special Florida counsel, Ronald Albert, Jr. (305.373.9474) or Mark F. Raymond (305.373.9425) of Broad and Cassel, One Biscayne Tower, 2 South Biscayne Boulevard, Miami, Florida 33131, or to our legal counsel, Patricia Poglinco (212.574.1247), or Fola Adamolekun (212.574.1320), of Seward & Kissel LLP, One Battery Park Plaza, New York, New York 10004.

Sincerely yours,

David J. Hinters

David J. Winters, Managing Member Wintergreen Advisers, LLC

# EXHIBITS

Question 1 –	Exhibit A Exhibit B Exhibit C	Vendor List List of Companies and Subsidiaries and Related Parties Builders Exchange and MSKP Loan Closing Statements
Question 2 -	Exhibit D Exhibit E	Letter from Halifax Hospital dated May 13, 2008 Gorter (Activity) Report 2003-2007
Question 9 -	Exhibit F Exhibit G-1 Exhibit G-2	LPGA Summary of Operations – 2001-2007 LPGA Staffing Summary BVHG Charge Account Activity -1/01/03-9/30/08
Question 11-	Exhibit H	William H. McMunn Letter to Board dated October 15, 2008
Question 14-	Exhibit I	Inventory of Lands Available for Sale or Lease
Question 15-	Exhibit J	Memo to Board from William H. McMunn dated November 14, 2006
Question 17-	Exhibit K	Company's Records Retention Policy

F:/CORPORATE/WINTERGREEN/EXHIBIT'S 8.29.2008.doc

Vendor listings for Consolidated-Tomoka Land Co., Palms Del Mar, Indigo Development Inc., Indigo Group Inc., Indigo Group Ltd., W. Hay LLC, and Indigo International Inc.

Attached is a sample of the vendor listing pages, if you would like to see the full set (approximately 200 pages) please let us know.

All Vendors

Consolidated Tomoka Land Co. (CTL)

lumber	Name/Address	Teleph	one	Extension	
011000	A A WILBERT JR				
	54-A VINING COURT				
	LAND SURVEYING INC			QUESTION 1	
	ORMOND BEACH, FL 32176			Exhibit A	
0011002	ALZHEIMER'S ASSOCIATION				
	988 WOODCOCK RD, SUITE 200				
	ORLANDO, FL 32803				
	USA United States of America				
0011003	MARCH OF DIMES				
	VOLUSIA DIVISION				
	200 BILL FRANCE BLVD				
	DAYTONA BEACH, FL 32114				
0011004	COUNTY OF VOLUSIA				
0011005	SECOND HARVEST FOOD BANK				
	330 NORTH STREET DAYTONA BEACH, FL 32114				
	DATIONA BEAGH, PL 32114				
0011006	CLERK OF CIRCUIT COURT				
	LEE COUNTY				
0011007	COLINGIE ON ACING				
0011007	COUNCIL ON AGING PO BOX 671				
	DAYTONA BEACH, FL 32115				
0011008	HALIFAX HISTORICAL SOCIETY INC				
	252 SOUTH BEACH STREET DAYTONA BEACH, FL 32114				
	BATTOR BERGINE CETT				
0011009	CLERK OF CIRCUIT COURT				
	HIGHLAND COUNTY				
0011010	ELECTRONIC AWARDS				
0011010	1831 NORTH NOVA ROAD				
	HOLLY HILL, FL 32117				
	SEASURAE COMPUTING FROM NO				
0011011	RESOURCE COMMUNICATIONS INC RCI CONFERENCE CENTER				
	1211 HAMBURG TURNPIKE				
	WAYNE, NJ 7470				
	UNIX CODAL OF THE OPPORT				
0011012	UNIVERSAL CITY DEVELOPMENT PARTNERS, LTD				
	Protineno, etc				
0011013	FORESTECH CONSULTING INC	(850) 3	85-3667	3910	
	DBA LANDMARK SYSTEMS				
	3059 HIGHLAND OAKS TERRACE				
	TALLAHASSEE, FL 32301 USA United States of America				
0011014	FLORIDA FORESTRY ASSOCIATION				
	PO BOX 1696 TALLAHASSEE, FL 32302-1696				
	USA United States of America				

.

Run Date: 10/8/2008 4:10:41PM A/P Date: 10/8/2008

All Vendors

Consolidated Tomoka Land Co. (CTL)

Vendor Number	Name/Address	Telephone	Extension
0011015	MEDI+PHYSICALS, INC	(800) 929-6334	244
	ASAP PROGRAMS 4920 W CYPRESS STREET, STE 102		
	TAMPA, FL 33607-3837 USA United States of America		
0011016	VIP PRINTING		
	133 WI NTL SPEEDWAY BLVD DAYTONA BEACH, FL 32114		
0011017	FLORIDA POWER & LIGHT CO		
	GENERAL MAIL FACILITY Acct#04777-65259 MIAMI, FL 33188-0001		
0011018	CINDY AHERN		
0011019	FUTURES FOUNDATION		
	PO BOX 2118 DELAND, FL 32721-2118		
0011021	SEASIDE MUSIC THEATER INC		
	PO BOX 2835 DAYTONA BEACH, FL 32120		
0011023	WEST PAYMENT CENTER		
	PO BOX 6292 CAROL STREAM, IL 60197-6292		
0011024	MGM WINDOW DECOR		
·	104 RUSH STREET NEW SMYRNA BEACH, FL 32168		
0011025	APGAR, ROBERT F.		
0011027	FLORIDA U.C. FUND		
0011028	TAX COLLECTOR JACK TEDDER		
	P O BOX 30 PERRY, FL 32347-0030		
0011029	SANDY METZGER		
	117 SHARPE DRIVE GUN BARREL CITY, TX		
0011030	TAX COLLECTOR-FLAGLER COUNTY		
	SUZETTE PELLICER P. O. BOX 846 BUNNELL, FL 32110	¢	
0011031	MARVIN SMITH		
	RTE 3 BOX 1542 LAKE BUTLER, FL 32050		
0011033	HEALTHY COMMUNITIES SAFE KIDS COALITION	<b>1</b> .	

A/P Date: 10/8/2008

CONSOLIDATED-TOMOKA LAND CO. QUESTION 1 Revised August 19, 2008 Exhibit B Date of Incorporation: 1910\* State of Incorporation: Florida - 5/1/93 Delaware - prior to 5/1/93# Name Changed From CTLC, Inc.: May 1, 1993# E. I. Number: 59-0483700 Charter Numbers: Florida P93000014887 (800204 prior to 5/1/93) Delaware 38-0800204 - prior to 5/1/93# Directors: Class I John C. Adams Class II William H. Davison Gerald L. DeGood Class III' Class III James E. Gardner Class II William H. McMunn Class II William L. Olivari Class I John C. Myers, III Class III William J. Voges Class I expires April 2010 Class II expires April 2011 Class III expires April 2009 Officers: William H. McMunn Chairman of the Board, President, and Chief Executive Officer Sr. VP-Finance and Treasurer Bruce W. Teeters Robert F. Apgar Sr. VP-General Counsel and Assistant Secretary Linda Crisp VP and Corporate Secretary Gary Moothart VP and Controller ANNUAL MEETING: April or as designated by the Board of Directors

Authorized Shares: 25,000,000 (increased from 10,000,000 5/1/93; from 5,000,000 4-25-86) common shares @ \$1.00 par value; 50,000 (eff. 4-25-86) preferred shares @ \$100.00 par value.

Registered Agent: Robert F. Apgar, 1530 Cornerstone Blvd., Ste. 100, Daytona Beach, FL 32117

\*Consolidated-Tomoka Land Co. is successor to Tomoka Land Company, incorporated in 1910. The major portion of CTLC's properties came to it through Consolidated Naval Stores Company, incorporated in 1902. CNSCo. changed its name to Consolidated Financial Corporation in 1961. In 1969, when Tomoka Land Company changed its name to C-TLC, CFC deeded its operating properties to C-TLC. CFC later (1971) merged its securities into Baker, Fentress & Co.

#Consolidated-Tomoka Land Co., a Delaware corporation, merged into a new and wholly owned subsidiary, CTLC, Inc., a Florida corporation, and then changed name to Consolidated-Tomoka Land Co. effective May 1, 1993.

NOTE: Consolidated Tomoka has registered with the Secretary of State for State of Georgia

#### SUBSIDIARIES OF CONSOLIDATED-TOMOKA LAND CO.

#### CTD SURVEYING, INC. (Dissolved 3/28/88)

ŝ

. •

# CTLC, INC. (Merged with Consolidated-Tomoka Land Co. 5/1/93)

FOREST CENTER UTILITIES, INC. (Transferred to Azalea Limited Partnership ) Sold 6/26/98

INDIGO BUILDERS INC.	(Dissolved 3/31/88) (New Charter dissolved 11/93	3)			
INDIGO CLERMONT LLC Date of Formation: State of Formation:	(A limited liability company) November 17, 2005 Florida				
Charter #:	L05000111284				
E.I. Number:	N/A (Use IDI FEIN)				
Members:	Indigo Development Inc. (Managing Member)	100%			
Registered Agent:	Robert F. Apgar, 1530 Corners	tone Blvd., Ste. 100, Daytona Beach, FL 32117			
INDIGO COMMERCIAL REALT Name changed from INDIGO LAK		, 1997			
Date of Incorporation:	October 22, 1981				
State of Incorporation:	Florida				
E. I. Number:	59-2174065				
Charter Number:	F50659				
Directors:	Robert F. Apgar William H. McMunn Bruce W. Teeters				
Officers:	William H. McMunn Bruce W. Teeters Robert F. Apgar Gary Moothart	President Sr. Vice President Sr. Vice President-General Counsel Secretary & Treasurer			
ANNUAL MEETING:	April				
Authorized Shares:	7,500 common shares @ \$1.00	par value			
Registered Agent:	Robert F. Apgar, 1530 Cornerstone Blvd., Ste. 100, Daytona Beach, FL 32117				

NDIGO DEVELOPMENT IN Date of Incorporation:	March 31, 1988 (New charter filed to prese	rve name)
State of Incorporation:	Florida	
E. I. Number:	59-2911284	
Charter Number:	M74751	
Directors:	Robert F. Apgar William H. McMunn Bruce W. Tecters	•
Officers:	William H. McMunn Bruce W. Teeters Robert F. Apgar Linda Crisp Gary Moothart	President Senior Vice President Sr. Vice President-General Counsel and Asst. Sec. Secretary Treasurer
ANNUAL MEETING: Authorized Shares:	April 7,500 common shares @ \$ 150,000 preferred shares @	1.00 par value § \$100 par value
Registered Agent:	Robert F. Apgar, 1530 Con	merstone Blvd., Ste. 100, Daytona Beach, FL 32117
NOTE: Indigo Development Inc.	has registered with the Secreta	ry of State for State of Georgia
INDIGO GROUP INC. Date of Incorporation:	September 27, 1984	
Name Change From Indigo Development Inc.	April 7, 1987	
Name Change From The Charles Wayne Group Inc.	July 23, 1991	
State of Incorporation:	Florida	
E. I. Number:	59-2447230	
Charter Number:	H23094	
Directors:	William H. McMunn Bruce W. Teeters Robert F. Apgar	
Officers:	Bruce W. Teeters Robert F. Apgar Linda Crisp Gary Moothart	President Sr. Vice President-General Counsel and Asst. Sec. Secretary Treasurer
ANNUAL MEETING: Authorized Shares:	April 7,500 common shares @ 1 75,000 (increased from 3 preferred shares @ \$100.0 Referred shares @ \$100.0	0,000 4/26/85) Series
Registered Agent:	Kobert F. Apgar, 1550 Cc	and some pirtuit cost root, and some period and a second

INDIGO GROUP LTD. (A Limite Date of Formation: State of Formation:	d Partnership) April 30, 1987 Florida					
Name Change from The Charles Wayne Group Ltd.	August 1, 1991					
B. I. Number:	59-2777093					
Partners: Indigo Group Inc. (Managing General Partners) Consolidated-Tomoka Land Co.	1.0% 99.0%					
Registered Agent:	Robert F. Apgar, 1530 Cornerstone Blvd., Ste. 100, Daytona Beach, FL 32117					
INDIGO LAKES RESORT INC.	<ul> <li>C. (Dissolved 3/31/88) (New Charter 3/31/88) (Name changed to Indigo International Inc. 7/11/94) Right to use name Indigo Lakes Resort Ltd. transferred on sale of Resort 7/14/94</li> </ul>					
INDIGO HENRY LLC Date of Formation:	(A limited liability company) May 24, 2006					
State of Formation:	Florida					
Charter Number:	L06000053610					
E.I. Number	N/A (use IDI FEIN)					
Members:	Consolidated-Tomoka Land Co.100% (Managing Member)					
Registered Agent:	Robert F. Apgar, 1530 Cornerstone Blvd., Ste. 100, Daytona Beach, FL 32117					
NOTE: Indigo Henry LLC has regis	tered with the Secretary of State for State of Georgia					

.

.

.'

INDIGO INTERNATIONAL INC Date of Incorporation:	March 31, 1988	
State of Incorporation:	Florida	
Name Change from Indigo Lakes Resort Inc.:	July 11, 1994	÷
E. I. Number:	59-1777233	
Charter Number:	M74748	
Directors:	Robert F. Apgar Bruce W. Teeters William H. McMunn	
Officers:	William H. McMunn Bruce W. Teeters Robert F. Apgar Linda Crisp Gary Moothart	President Sr. Vice Pres. Sr. Vice President and Assistant Secretary Secretary Treasurer
Annual Meeting:	Aprii	
Registered Agent:	Robert F. Apgar, 1530 Corr	nerstone Blvd., Ste. 100, Daytona Beach, FL 32117
INDIGO MALLARD CREEK LI Date of Formation: State of Formation	<u>C</u> (a limited liability company March 12, 2008 Florida	ny)
Charter #:	L08000025881	
E.I. Number:	N/A (Use IDI FEIN)	
Members:	Indigo Development Inc. (Managing Member)	100%
Registered Agent:	Robert F. Apgar, 1530 Corr	nerstone Blvd., Ste. 100, Daytona Beach, FL 32117
INDIGO MELBOURNE LLC Date of Formation: State of Formation:	(a limited liability compar February 24, 2003 Florida	y)
Charter #:	L0300006649	
E.I. Number:	N/A (Use IDI FEIN)	
Members:	Indigo Development Inc. (Managing Member)	100%
Registered Agent:	Robert F. Apgar, 1530 Corr	nerstone Blvd., Ste. 100, Daytona Beach, FL 32117

INDIGO SANFORD LLC (A limited liability company) October 17, 2001 Date of Formation: Florida State of Formation: L01000017788 Charter #: N/A (Use IDI FEIN) E.I. Number: 100% Indigo Development Inc. Members: (Managing Member) Robert F. Apgar, 1530 Cornerstone Blvd., Ste. 100, Daytona Beach, FL 32117 Registered Agent: PALMS DEL MAR INC. May 12, 1978 (Acquired by CTLC 3/27/87) Date of Incorporation: Florida State of Incorporation: 59-1838037 E. I. Number: Charter Number: 572025 Linda Crisp Bruce W. Teeters Directors: Gary Moothart Robert F. Apgar Bruce W. Teeters President Officers: Sr. Vice President Robert F. Apgar Secretary & Asst. Treasurer Linda Crisp Treasurer & Asst. Secretary Gary Moothart 2nd Thursday in January ANNUAL MEETING: 1,000 common shares @ \$1.00 par value Authorized Shares: Robert F. Apgar, 1530 Cornerstone Blvd., Ste. 100, Daytona Beach, FL 32117 Registered Agent: PLACID UTILITIES COMPANY (Sold assets 11/17/94) (Dissolved March 24, 2000) SORRELLS BROS. PRODUCE CO., INC. (Dissolved by State of GA 1989)

VILLAGE AT INDIGO LAKES CONDOMINIUM ASSOCIATION, INC. (Transferred to Indigo Lakes Resort Ltd. (Flautt) 7/14/94

VILLAGE AT INDIGO LAKES INC. (Dissolved 3/31/88) (New charter dissolved by State 9/30/95) W. HAY LLC Date of Formation: State of Formation:

Charter Number:

E.I. Number:

Member:

Registered Agent:

W. HAY INC.

Date of Incorporation:

State of Incorporation:

E.I. Number:

Charter Number:

Directors:

Officers:

ANNUAL MEETING:

Authorized Shares:

Registered Agent:

(A limited liability company) December 22, 2004 Florida

L04000092611

N/A (use IGI FEIN)

Indigo Group Inc. 100% (Managing Member)

Robert F. Apgar, 1530 Cornerstone Blvd., Ste. 100, Daytona Beach, FL 32117

December 21, 2004

Florida

04-3802329

P04000170640

William H. McMunn Robert F. Apgar Linda H. Crisp

William H. McMunn Robert F. Apgar Linda Crisp Gary Moothart President Sr. Vice President and Asst. Secretary Secretary Treasurer

April

1,000 common shares, \$1.00 par value

Robert F. Apgar, 1530 Cornerstone Blvd., Ste. 100, Daytona Beach, FL 32117

#### RELATED PARTIES

Directors of Consolidated-Tomoka Land Co.

1. John C. Adams, Jr.

2. William H. Davison

3. Gerald L. DeGood .

4. James E. Gardner

5. William H. McMunn, Chairman of the Board

6. John C. Myers, III

7. William L. Olivari

8. William J. Voges

9. Open

Officers William H. McMunn\* Bruce W. Teeters\* Robert F. Apgar Linda Crisp Gary Moothart

President and Chief Executive Officer Sr. VP-Finance and Treas. Sr. VP-General Counsel and Asst. Corp. Secretary VP and Corp. Secretary VP and Controller

\*Executive Officer

5% Majority Shareholders Barrington Capital Group, LP (5.85%) Pico Holdings, Inc. (5.41%) Third Avenue Management LLC (10.39%) Wintergreen Advisers, LLC (25.9%)

Other Holland & Knight KPMG LLP SunTrust The Root Organization (William Voges' company purchases property from the Company)

F:\LINDA\WP\Related Parties Rev.wpd

#### LOAN CLOSING STATEMENT

Date of Closing: December 28, 2006

Borrower:	Burrower: BUILDING EXCHANGE		CO	MP.	ANY, a Virgin	ia corporatio	on	
Lender:		INDIGO GROUP INC., a Florida corporation						
Legal Description:		See Exhibit A attached hereto and made a part hereof						
Closing Agent:		KOREY SWEET MCKINNON SIMPSON & VUKELJA						
instructions	o Closi to Clo	Loan ng Agent under sing Agent from Lender)				.\$	700,000.00	
Less Closing C	Costs:							
А.	Record	ling Mortgage (7 pages)	\$		61.00			
в.	Intangi	ible Tax			1,400.00			
C,	Docum	ientary Stamps			2,450.00			
	Total C	Closing Costs:				-	3,911.00	
Net Loan Proc	eeds					\$	696,089.00	

Net Loan Proceeds

The undersigned has reviewed and approved the foregoing Loan Closing Statement.

# BUILDING EXCHANGE COMPANY By: Carla Polkinhorg Vice President

#### EXHIBIT A

#### LEGAL DESCRIPTION

#### LEGAL DESCRIPTION:

A portion of Sections 10 and 15, Township 15 South, Range 32 East, Volusia County, Florida, being more particularly described as follows: Commencing at the northwesterly corner of Section 15, Township 15 South, Range 32 East, aforesaid, monumented by a 4" x 4" concrete monument stamped D.D. Moody, Registered Surveyor No. 261; Thence N89°40'56ºE, 1101.17 feet along the northerly line of said Section 15 to an intersection with the northwesterly extension of the easterly line of Parcel No. 5215-00-00-0032, recorded in Official Records Book 5824, pages 20-27, inclusive, Public Records of Volusia County, Florida, and the easterly line of Parcel No. 5215-00-00-0033, recorded in Official Records Book 5729, pages 4553-4561, inclusive, Public Records Volusia County, Florida; Thence departing said northerly section line N32<sup>5</sup>06'34"W, 79.94 feet, along said northwesterly extension and the casterly line of Parcel No, 5215-00-00-0033, recorded in Official Records Book 5729, pages 4553-4561, inclusive, Public Records of Volusia County, Florida, aforesaid, to an intersection with the southerly line of Parcel No. 5210-00-00-001A; as recorded in Official Records Book 5329, page 2040, Public Records of Volusia County, Florida, and the POINT OF BEGINNING; Thence N89°29'38"E, 745.84 feet along said southerly line to an intersection with the westerly right-of-way line of Williamson Boulevard, a 140 foot right-of-way of record, as recorded in Official Records Book 1866, page 992, Public Records of Volusia County, Florida; Thence departing said southerly line S13°52'51"E, 89.15 feet, along said westerly right-of-way; Thence continuing along said westerly right-of-way S13°30'14"E, 733.04 feet to an intersection with the southerly line of a Florida Power and Light Company Easement being 305 feet wide and recorded in Official Records Book 170, pages, 347-349, inclusive, and Official Records Book 511, pages 86-88, inclusive, Public Records of Volusia County, Florida; Thence departing said westerly right-of-way S36°53'26"W, 400.00 feet, along the southerly line of said easement to an intersection with the easterly line of Parcel No. 5215-00-00-0032, aforesaid; Thence N32°06'34"W, 1313.56 feet along said easterly line and the northwesterly extension thereof, and along the casterly line of Parcel No. 5215-00-00-0033, aforesaid, to the southerly line of Parcel No. 5210-00-001A and the POINT OF BEGINNING. Containing 12.49 acres, more or less. Subject to any casements or right-of-ways of record. Bearing Basis is Grid, Florida East Zone S13°30'14"E, established along the westerly right-of-way of Williamson Boulevard.

## LOAN CLOSING STATEMENT

Date of Closing: December 18, 2007

Borrower:	MSKP VOLUSIA PART company	MSKP VOLUSIA PARTNERS, L.L.C., a Delaware limited liability company					
Lender: PALMS DEL MAI		., a Flor	ida corporation				
Legal Descrip	tion: See Exhibit A attached he	See Exhibit A attached hereto and made a part hereof					
Closing Agen	KINSEY VINCENT PY	KINSEY VINCENT PYLE, P.A.					
	o Closing Agent under to Closing Agent from Lender)			\$	2,158,316.61		
А.	Recording Mortgage (20 pages)	\$	171.50				
в.	Intangible Tax		4,316.64				
С.	Documentary Stamps		7,554.40				
	Total Closing Costs:			_	12,042.54		
Net Loan Proceeds		\$	2,146,274.07				

## [SIGNATURE PAGES FOLLOW.]

The undersigned has reviewed and approved the foregoing Loan Closing Statement.

PALMS DEL MAR INC., a Florida corporation

By Bruce W. Teeters, President

The undersigned has reviewed and approved the foregoing Loan Closing Statement.

MSKP VOLUSIA PARTNERS, L.L.C., a Delaware limited liability company, By: 1homeo M. to Name: Thomeo M. to Title: Vice Puesidus m

{01214221;1}

.

#### EXHIBIT A

#### LEGAL DESCRIPTION

A portion of Sections 28, 29, 32 and 33, Township 15 South, Range 32 East, Volusia County, Florida, being more particularly described as follows: As a Point of Reference, commence at 4" x 4" concrete monument marking the Northeast corner of said Section 29, being also the Northwest corner of said Section 28; thence run North 89°31'30" East, along the North line of said Section 28, a distance of 670.56 feet to an intersection with the Easterly line of the City of Daytona Beach Sewage Treatment Plant, as described in Official Records Book 1875, Page 1551, of the Public Records of Volusia County, Florida; thence, departing said Section line, run South 00°37'36" East, along the East line of said City of Daytona Beach Sewage Treatment Plant, a distance of 1,719.32 feet to the Southeasterly corner thereof; thence run South 89°33'36" West, along the South line of said City of Daytona Beach Sewage Treatment Plant, a distance of 2,000.46 feet to the Southwesterly corner thereof, said point also lying on the Easterly line of the City of Daytona Beach Municipal Stadium property, as described in Official Records Book 2918, Page 767, of the Public Records of Volusia County, Florida; thence run South 00°38'29" East, along the Easterly line of said City of Daytona Beach Municipal Stadium property, a distance of 1,285.90 feet to the Southeasterly corner thereof; thence run South 89°53'48" West, along the South line of said City of Daytona Beach Municipal Stadium property, a distance of 656.00 feet to a point therein and the POINT OF BEGINNING of this description; thence, departing said South line of the City of Daytona Beach Municipal Stadium property, run South 02°24'26" West, a distance of 77.53 feet;

thence run South 10°43'12" West, a distance of 85.00 feet;

thence run South 77°38'06" West, a distance of 12.85 feet;

thence run South 01°44'48" East, a distance of 16.64 feet to an intersection with a curve, concave Easterly; thence run Southerly and Easterly, along said curved line, having a radius of 3,054.93 feet, an arc distance of 2048.37 feet, a central angle of 38°25'03", a chord distance of 2,010.21 feet and a chord bearing of South 17°03'19" East to an intersection with a curve, concave Easterly; thence run Southerly and Easterly, along said curved line, having a radius of 2,687.93 feet, an arc distance of 838.63 feet, a central angle of 17°52'34", a chord distance of 835.23 feet, and a chord bearing of South 29°18'16" East to a non-tangent point on said curve;

thence run South 41°12'10" East, a distance of 477.31 feet;

thence run South 42°57'21" East, a distance of 90.60 feet;

thence run South 38°53'10" East, a distance of 1,014.72 feet;

to the Point of Cusp of a curve, concave Northwesterly; thence run Northerly and Easterly, along said curved line, having a radius of 241.56 feet, an arc length of 104.48 feet, a central angle of 24°46′54″, a chord distance of 103.67 feet, and a chord bearing of North 22°42′00″ East to a Point of Cusp;

thence run North 22°33'37" East, a distance of 64.03 feet;

thence run South 86°59'45" East, a distance of 8.01 feet to an intersection with a curve, concave Westerly; thence run Northerly and Westerly, along said curved line, having a radius of 245.58 feet, an arc length of 237.53 feet, a central angle of 55°25'05", a chord distance of 228.38 feet, and a chord bearing of North 10°16'04" West to an intersection with a curve, concave Northeasterly; thence run Northerly and Westerly, along said curved line, having a radius of 4,327.35 feet, an arc length of 524.01 feet, a central angle of 06°56'17", a chord distance of 523.69 feet, and a chord bearing of North 44°22'18" West to an intersection with a curve, concave Easterly; thence run Northerly and Westerly, along said curved line, having a radius of 1555.70 feet, an arc length of 961.16 feet, a central angle of 35°23'57", a chord distance of 945.95 feet, and a chord bearing of North 25°26'42" West to a non-tangent point; thence run North 04°43'50" East, a distance of 84.82 feet;

thence run North 01°14'39" East, a distance of 105.37 feet; thence run North 03°49'44" West, a distance of 66.00 feet; thence run North 50°27'33" East, a distance of 75.97 feet; thence run North 23°38'56" East, a distance of 54.47 feet; thence run North 61°30'02" East, a distance of 79.62 feet;

thence run North 29'41'39" East, a distance of 67.52 feet; thence run South 78'25'28" East, a distance of 111.37 feet; thence run North 83'42'48" East, a distance of 60.34 feet; thence run South 74'04'21" East, a distance of 84.15 feet; thence run North 57'57'33" East, a distance of 38.01 feet; thence run North 53'20'42" East, a distance of 31.44 feet; thence run North 52'09'33" East, a distance of 34.82 feet; thence run North 52'09'33" East, a distance of 34.82 feet; thence run North 45'25'02" East, a distance of 140.66 feet; thence run South 38'53'09" East, a distance of 93.12 feet; thence run South 11'13'47" East, a distance of 93.12 feet;

thence run South 01"21'42" East, a distance of 43.31 feet;

to an intersection with a non-tangent curve, concave Northerly; thence run Southerly and Easterly, along said curved line, having a radius of 295.07 feet, an arc distance of 454.67 feet, a central angle of 88°17'12", a chord distance of 411.00 feet, and a chord bearing of South 66°38'01" East to a non-tangent point;

thence run North 69"35'56" East, a distance of 53.57 feet;

thence run North 70°37'41" East, a distance of 73.19 feet;

thence run North 71"00'46" East, a distance of 36.40 feet;

to an intersection with a non-tangent curve, concave Southwesterly; thence run Southerly and Easterly, along said curved line, having a radius of 197.27 feet, an are distance of 304.12 feet, a central angle of 88°19'51", a chord distance of 274.89 feet, and a chord bearing of South 52°18'42" East to an intersection with a non-tangent curve, concave Westerly; thence run Southerly and Westerly, along said curved line, having a radius of 781.44 feet, an arc distance of 443.50 feet, a central angle of 32°31'04", a chord distance of 437.57 feet, and a chord bearing of South 04°56'01" West to an intersection with a non-tangent curve, concave Easterly; thence run Southerly and Easterly, along said curved line, having a radius of 834.27 feet, an arc distance of 829.50 feet, a central angle of 56°58'06", a chord distance of 795.75 feet, and a chord bearing of South 05'06'58" East to a non-tangent point;

thence run South 39'48'10" East, a distance of 143.82 feet;

thence run South 36'45'11" East, a distance of 106.35 feet;

thence run South 04'00'58" East, a distance of 106.35 feet;

thence run South 06\*47'54" West, a distance of 60.36 feet;

thence run South 55'19'06" West, a distance of 75.14 feet;

thence run South 41\*43'00" West, a distance of 205.26 feet to an intersection with a non-tangent curve, concave Easterly; thence run Southerly and Easterly, along said curved line, having a radius of 49.66 feet, an arc distance of 96.12 feet, a central angle of 110\*53'37", a chord distance of 81.80 feet, and a chord bearing of South 13\*10'21" East to an intersection with a non-tangent curve, concave Northerly; thence run Southerly and Easterly, along said curved line, having a radius of 610.58 feet, an arc distance of 312.08 feet, a central angle of 29'17'07", a chord distance of 308.69 feet, and a chord bearing of South 82\*43'05" East to a non-tangent point;

thence run North 83'31'09" East, a distance of 66.55 feet;

thence run South 63'42'53" East, a distance of 56.69 feet to an intersection with a non-tangent curve, concave Northeasterly; thence run Southerly and Easterly, along said curved line, having a radius of 2,104.21 feet, an arc distance of 561.06 feet, a central angle of 15'16'38", a chord distance of 559.40 feet, and a chord bearing of South 30'52'35" East to an intersection with the Westerly line of a Florida Power and Light Company Sub-Station, as described in Official Records Book 3783, Page 2241, of the Public Records of Volusia County, Florida; thence run South 00'36'07" East, along the Westerly line of said sub-station, a distance of 357.95 feet to the Southwesterly corner thereof; thence run South 84'07'07" East, along the South line of said sub-station, a distance of 417.14 feet to a point therein; thence, departing the boundary of said Florida Power and Light Company sub-station, run South 58'08'10" East, a distance of 30.25 feet;

thence run South 00'36'06" East, a distance of 205.59 feet; thence run South 88'26'38" West, a distance of 50.56 feet;

thence run North 85°58'49" West, a distance of 91.44 feet; thence run North 20'36'46" West, a distance of 37.92 feet; thence run North 78°32'28" West, a distance of 48.10 feet; thence run South 47"49'10" East, a distance of 20.99 feet; thence run South 32'17'02" East, a distance of 52.65 feet; thence run South 29\*37'26" East, a distance of 82.23 feet; thence run South 12'50'14" East, a distance of 42.55 feet; thence run South 27°54'40" Bast, a distance of 68.29 feet; thence run South 15"37'06" East, a distance of 36.89 feet; thence run North 47"18'36" East, a distance of 2.35 feet; thence run South 57°15'53" East, a distance of 40.37 feet; thence run South 16'06'35" East, a distance of 79.39 feet; thence run South 02°32'04" East, a distance of 35.62 feet; thence run South 08°26'39" East, a distance of 45.45 feet; thence run South 06°26'24" East, a distance of 46.73 feet; thence run South 00"36'07" East, a distance of 71.11 feet; thence run South 74°48'29" West, a distance of 90.62 feet; thence run North 70°21'39" West, a distance of 17.94 feet; thence run North 41\*55'20" West, a distance of 50.11 feet; thence run North 22°34'01" West, a distance of 34.44 feet; thence run North 37\*02'16" West, a distance of 54.16 feet; thence run North 24'40'01" West, a distance of 64.23 feet; thence run North 18'35'49" East, a distance of 23.82 feet to an intersection with a non-tangent curve, concave Southwesterly; thence run Northerly and Westerly, along said curved line, having a radius of 562.63 feet, an arc distance of 398.09 feet, a central angle of 40"32'23", a chord distance of 389.83 feet, and a chord bearing of North 63\*46'16" West to an intersection with a non-tangent curve, concave Southerly; thence run Southerly and Westerly, along said curved line, having a radius of 2,135.08 feet, an arc distance of 504.05 feet, a central angle of 13'31'35", a chord distance of 502.88 feet, and a chord bearing of South 86'21'50" West to a non-tangent point; thence run South 09°16'12" East, a distance of 87.24 feet; thence run South 68"37"23" East, a distance of 68.27 feet; thence run South 15\*49'30" East, a distance of 57.61 feet; thence run South 18"46'02" East, a distance of 29.55 feet; thence run South 54°25'35" East, a distance of 170.82 feet; thence run North 75°53'13" West, a distance of 267.91 feet; thence run North 61°39'47" West, a distance of 589.66 feet to an intersection with the Easterly right-of-way line of the 200-foot wide right-of way of LPGA Boulevard (formerly the Eleventh Street Extension) as shown on the State of Florida Department of Transportation right-of-way map, Section 79507-2602, revision dated October 29, 1974; thence run North 39'02'45" West, along said Easterly right-of-way line, a distance of 2,420.19 feet; thence, departing said Easterly right-of-way line, run North 19\*26'15" East, a distance of 41.66 feet; thence run North 41°54'39" East, a distance of 61.80 feet; thence run North 02°01'34" West, a distance of 83.30 feet; thence run North 66"57"31" East, a distance of 39.71 feet; thence run North 01\*25'10" East, a distance of 83.00 feet; thence run North 30°43'16" West, a distance of 59.45 feet; thence run North 28°34'27" East, a distance of 81.56 feet; thence run South 52\*49'14" East, a distance of 64.72 feet; thence run North 32°25'59" East, a distance of 46.64 feet; thence run North 31"04'30" West, a distance of 18.65 feet; thence run North 76°35'45" West, a distance of 42.96 feet;

thence run North 53\*22'25" West, a distance of 106.76 feet; thence run North 28\*01'29" East, a distance of 43.76 feet; thence run South 62\*37'59" West, a distance of 45.52 feet; thence run South 66\*55'33" West, a distance of 16.58 feet; thence run South 84\*09'34" West, a distance of 74.90 feet; thence run North 78'42'28" West, a distance of 74.30 feet; thence run North 50'54'08" West, a distance of 72.60 feet; thence run North 64"45'45" West, a distance of 54.12 feet; thence run North 03°49'16" West, a distance of 74.28 feet; thence run North 21"12'35" East, a distance of 52.81 feet; thence run North 27"01'45" West, a distance of 72.68 feet; thence run North 20"37'02" East, a distance of 33.71 feet; thence run North 34"05'02" West, a distance of 352.58 feet; thence run North 47°53'07" West, a distance of 353.14 feet; thence run South 50°20'28" West, a distance of 112.14 feet; thence run South 43°49'16" West, a distance of 149.77 feet; thence run North 04°04'19" East, a distance of 172.50 feet; thence run North 12°44'15" West, a distance of 22.63 feet; thence run North 57\*57'39" West, a distance of 53.30 feet; thence run North 15'09'32" West, a distance of 47.89 feet; thence run North 89\*19'51" West, a distance of 63.22 feet; thence run North 87'11'58" West, a distance of 20.34 feet; thence run South 56'22'10" West, a distance of 71.95 feet to an intersection with the Easterly right-of-way line of the aforementioned LPGA Boulevard, said point lying on a curve, concave Easterly; thence run Northerly and

Westerly, along said curved right-of-way line, having a radius of 1,841.86 feet, an arc distance of 393.62 feet, a central angle of 12°14'40", a chord distance of 392.87 feet, and a chord bearing of North 28°01'16" West to a point therein; thence, departing said Easterly right-of-way line, run North 68°00'46" East, a distance of 55.60 feet; thence run North 73°35'04" East, a distance of 25.28 feet;

thence run North 03\*58'30" East, a distance of 28.58 feet;

thence run North 46\*11'04" East, a distance of 70.07 feet;

thence run North 62'22'48" East, a distance of 60.77 feet;

thence run North 39'16'24" East, a distance of 120.48 feet to an intersection with a non-tangent curve, concave Westerly; thence run Northerly and Easterly, along said curved line, having a radius of 89.91 feet, an arc distance of 100.74 feet, a central angle of 64'11'51", a chord distance of 95.55 feet, and a chord bearing of North 15'59'35" East to a non-tangent point;

thence run North 13'40'42" West, a distance of 102.96 feet;

thence run North 87"16'40" East, a distance of 28.74 feet;

thence run North 09'37'33" West, a distance of 554.84 feet;

thence run North 16'16'15" West, a distance of 554.84 feet;

thence run South 78'50'14" West, a distance of 68.25 feet;

thence run South 49'36'09" West, a distance of 75.20 feet;

thence run South 11°17'01" West, a distance of 40.72 feet;

thence run South 36'23'05" West, a distance of 72.35 feet to an intersection with the Easterly right-of-way line of the aforementioned LPGA Boulevard; thence run North 00'06'49" West, along said Easterly right-of-way line, a distance of 685.33 feet to the Southwesterly comer of the aforementioned City of Daytona Beach Municipal Stadium property; thence, departing said Easterly right-of-way line, run North 89'53'48" East, along the South line of said City of Daytona Beach Municipal Stadium property, a distance of 278.28 feet; thence, departing said South line of the City of Daytona Beach Municipal Stadium property, run South 08'02'46" West, a distance of 51.13 feet; thence run South 63'15'51" East, a distance of 4.89 feet;

thence run South 10'18'17" West, a distance of 28.68 feet; thence run South 58'12'03" East, a distance of 36.56 feet;

thence run North 43°15'20" East, a distance of 19.52 feet;

thence run North 16\*45'00" East, a distance of 35.84 feet;

thence run North 56'56'46" East, a distance of 95.13 feet to an intersection with the South line of the aforementioned City of Daytona Beach Municipal Stadium property; thence run North 89°53'48" East, along said South line, a distance of 245.34 feet to to the POINT OF BEGINNING of this description, said parcel containing 174.22 acres, more or less, said parcel being subject to any other easements or rights-of-way of record.

#### TOGETHER WITH

A portion of Sections 28 and 29, Township 15 South, Range 32 East, Volusia County, Florida, being more particularly described as follows: As a Point of Reference, commence at 4" x 4" concrete monument marking the Northeast corner of said Section 29, being also the Northwest corner of said Section 28; thence run North 89°31'30" East, along the North line of said Section 28, a distance of 670.56 feet to an intersection with the Easterly line of the City of Daytona Beach Sewage Treatment Plant, as described in Official Records Book 1875, Page 1551, of the Public Records of Volusia County, Florida; thence, departing said Section line, run South 00°37'36" East, along the East line of said City of Daytona Beach Sewage Treatment Plant, a distance of 11.13 feet to a point therein and the POINT OF BEGINNING of this description, said point lying on a non-tangent curve, concave Northwesterly; thence, departing the boundary of said City of Daytona Beach Sewage Treatment Plant, a distance of 115.15 feet, a central angle of 46°03'19", a chord distance of 1140.08 feet and a chord bearing of South 31°37'27" East, to a non-tangent point; thence run Southerly and Easterly, along said curved line, having a radius of 149.72 feet to an intersection with a non-tangent curve concave Southwesterly; thence run Southerly and Easterly, along said curved line, having a radius of 374.75 feet, and a chord bearing of South 53°23'41" East to a non-tangent point;

thence run South 20\*46'17" East, a distance of 738.50 feet;

thence run South 14'56'02" East, a distance of 522.74 feet;

thence run South 02'10'05" East, a distance of 520.86 feet to an intersection with a non-tangent curve concave Northeasterly; thence run Southerly and Easterly, along said curved line, having a radius of 228.28 feet, an arc distance of 316.82 feet, a central angle of 79'31'05", a chord distance of 291.99 feet, and a chord bearing of South 35'46'10" East to a non-tangent point;

thence run South 87"53'01" East, a distance of 96.77 feet;

thence run South 00°28'47" East, a distance of 1,520.76 feet;

thence run North 06'24'36" West, a distance of 155.30 feet;

thence run North 25'50'36" West, a distance of 63.95 feet;

thence run North 76'17'57" West, a distance of 34.69 feet;

thence run North 44\*06'41" West, a distance of 59.12 feet;

thence run North 89°03'07" West, a distance of 60.23 feet to an intersection with a non-tangent curve concave Easterly; thence run Southerly and Easterly, along said curved line, having a radius of 626.35 feet; an arc distance of 323.77 feet, a central angle of 29°37'02", a chord distance of 320.18 feet, and a chord bearing of South 13°28'19" West to an intersection with a non-tangent curve concave Northwesterly; thence run Southerly and Westerly, along said curved line, having a radius of 125.08 feet, an arc distance of 258.56 feet, a central angle of 118°26'00", a chord distance of 214.92 feet, and a chord bearing of South 59°08'59" West to an intersection with a non-tangent curve concave Southerly; thence run Northerly and Westerly, along said curved line, having a radius of 911.77 feet, an arc distance of 384.77 feet, a central angle of 24°10'45", a chord distance of 381.93 feet, and a chord bearing of

North 73"38'46" West to a non-tangent point;

thence run South 05'39'03" West, a distance of 21.64 feet; thence run South 69'13'50" East, a distance of 90.34 feet;

thence run South 75\*11'39" West, a distance of 54.94 feet to an intersection with a non-tangent curve concave Southwesterly, thence run Southerly and Easterly, along said curved line, having a radius of 512.12 feet, an arc distance of 470.12 feet, a central angle of 52°35'49", a chord distance of 453.78 feet, and a chord bearing of South 31"06'11" East to a non-tangent point; thence run South 59°55'54" East, a distance of 38.04 feet; thence run South 15°48'33" West, a distance of 90.26 feet; thence run South 03"09'23" East, a distance of 73.13 feet; thence run South 08\*19'47" West, a distance of 87.49 feet; thence run South 00°10'31" East, a distance of 62.79 feet; thence run South 76"05'50" East, a distance of 58.43 feet; thence run South 49'52'49" West, a distance of 104.74 feet; thence run South 29'11'34" West, a distance of 152.19 feet to an intersection with a non-tangent curve concave Northerly; thence run Southerly and Westerly, along said curved line, having a radius of 202.68 feet, an arc distance of 222.33 feet, a central angle of 62\*51'04", a chord distance of 211.35 feet, and a chord bearing of South 70\*40'41" West to the Point of Tangency thereof: thence run North 77\*25'36" West, a distance of 865.19 feet; thence run South 72°43'42" West, a distance of 17.16 feet; thence run South 88'10'48" West, a distance of 70.54 feet; thence run North 67'24'15" West, a distance of 15.48 feet; thence run South 87\*22'06" West, a distance of 16.05 feet; thence run North 47"23'46" West, a distance of 19.99 feet; thence run North 67'24'15" West, a distance of 56.11 feet; thence run South 34'26'25" West, a distance of 21.83 feet; thence run South 86'37'20" West, a distance of 26.22 feet; thence run South 65'04'16" West, a distance of 7.19 feet; thence run South 65"29'03" West, a distance of 32.06 feet; thence run South 46'57'59" West, a distance of 74.64 feet; thence run North 35'40'37" West, a distance of 33.38 feet; thence run South 45"09'08" West, a distance of 66.03 feet; thence run North 82\*36'17" West, a distance of 68.46 feet; thence run South 76\*29'56" West, a distance of 54.18 feet; thence run.North 34:18'19" West, a distance of 30.21 feet; thence run North 51\*52\*22" West, a distance of 13.04 feet; thence run South 58"12'49" West, a distance of 28.36 feet; thence run South 74\*45'24" West, a distance of 54.11 feet; thence run North 85°01'25" West, a distance of 70.68 feet; thence run South 69'10'44" West, a distance of 49.13 feet; thence run South 19'54'26" East, a distance of 46.39 feet; thence run South 83'07'38" West, a distance of 75.99 feet; thence run South 72'18'22" West, a distance of 33.52 feet; thence run South 66'57'53" West, a distance of 43.90 feet; thence run South 48'36'02" West, a distance of 29.19 feet; thence run South 44\*44'52" West, a distance of 62.33 feet; thence run North 68°10'58" West, a distance of 45.66 feet; thence run South 49"11'16" West, a distance of 21.08 feet; thence run North 74°56'41" West, a distance of 79.19 feet; thence run North 84\*36'24" West, a distance of 63.92 feet; thence run North 02°01'38" West, a distance of 82.21 feet; thence run North 14°52'44" East, a distance of 22.30 feet;

б

thence run North 84"16'33" West; a distance of 9.58 feet; thence run North 24°13'14" West, a distance of 48.15 feet; thence run North 49°28'25" West, a distance of 84.31 feet; thence run South 62\*50'42" West, a distance of 112.86 feet; thence run North 28\*26'08" East, a distance of 91.54 feet; thence run North 48"18'51" West, a distance of 36.12 feet; thence run South 74°55'15" West, a distance of 36.50 feet; thence run North 33"37"04" West, a distance of 59.46 feet; thence run North 43"50'28" West, a distance of 64.12 feet; thence run North 24"22'16" West, a distance of 10.54 feet; thence run North 56'19'06" West, a distance of 38.91 feet; thence run North 71'21'56" West, a distance of 22.44 feet; thence run North 57'26'48" West, a distance of 83.58 feet; thence run North 27"34'32" East, a distance of 10.76 feet; thence run North 61\*10'52" West, a distance of 62.58 feet; thence run North 07"45'08" West, a distance of 82.98 feet; thence run North 37"13'04" East, a distance of 112.75 fect; thence run South 75'06'20" East, a distance of 61.03 feet; thence run South 57'45'21" East, a distance of 44.04 feet; thence run North 86"12'37" East, a distance of 20.08 feet; thence run North 12'38'00" East, a distance of 43.69 feet; thence run North 01\*03'19" West, a distance of 64.88 feet; thence run North 55'57'06" East, a distance of 29.86 feet; thence run North 53"20'19" West, a distance of 19.80 feet; thence run North 57\*55'32" East, a distance of 97.71 feet; thence run North 34\*17'37" East, a distance of 88.40 feet; thence run South 84"58'33" East, a distance of 38.16 feet; thence run North 78\*49'51" East, a distance of 61.33 feet; thence run North 18"47'40" West, a distance of 61.76 feet; thence run South 70°57'06" East, a distance of 31.55 feet; thence run North 56\*57'08" West, a distance of 58.40 feet; thence run North 06'49'11" West, a distance of 5.41 feet; thence run North 00°55'40" West, a distance of 20.28 feet; thence run South 66\*06'56" West, a distance of 18.17 feet; thence run North 31"52'15" East, a distance of 20.94 feet; thence run North 00"28'28" West, a distance of 19.91 feet; thence run North 16'16'43" East, a distance of 73.20 feet; thence run North 35'29'11" East, a distance of 33.43 feet; thence run North 05'51'22" West, a distance of 19.76 feet; thence run North 70'32'01" West, a distance of 54.36 feet; thence run North 26'52'05" West, a distance of 86.37 feet; thence run North 25'45'57" West, a distance of 60.12 feet; thence run North 01'35'17" West, a distance of 43.16 feet; thence run North 26\*27'46" West, a distance of 40.80 feet; thence run North 46"27"02" West, a distance of 64.61 feet; thence run North 10°06'17" East, a distance of 49.90 feet; thence run North 85"21'28" West, a distance of 37.79 feet; thence run North 40°42'29" West, a distance of 18.98 feet; thence run North 84"26'17" East, a distance of 1.43 feet;

۰.

thence run North 42\*54'01" West, a distance of 30.67 feet; thence run North 50°17'07" West, a distance of 16.86 feet; thence run South 73\*43'44" West, a distance of 31.77 feet; thence run South 32\*43'41" West, a distance of 58.92 feet; thence run North 09\*30'58" East, a distance of 59.15 feet; thence run North 42"21'33" West, a distance of 67.84 feet; thence run North 17"11'44" West, a distance of 69.60 feet; thence run North 57'09'30" East, a distance of 50.41 feet; thence run North 33'08'10" West, a distance of 27.88 feet; thence run North 67'01'54" West, a distance of 42.55 feet; thence run North 22\*27'34" East, a distance of 60.33 feet; thence run North 54\*24'05" West, a distance of 26.94 feet; thence run North 00'08'06" East, a distance of 46.64 feet; thence run South 27'40'26" West, a distance of 37.07 feet; thence run South 89'38'47" West, a distance of 64.17 feet; thence run North 22'40'41" West, a distance of 79.22 feet; thence run North 05°24'44" East, a distance of 42.58 feet;

thence run North 28'04'51" West, a distance of 65.56 feet to an intersection with the Southerly line of the City of Daytona Beach Municipal Stadium property, as described in Official Records Book 2918, Page 767, of the Public Records of Volusia County, Florida; thence run North 89'53'48" East, along said Southerly line, a distance of 204.15 feet to the Southeasterly corner thereof; thence run North 00'37'40" West, along the Easterly line of said property, a distance of 6.69 feet; thence, departing the Easterly line of said City of Daytona Beach Municipal Stadium property, run South 89'55'29" East, a distance of 50.79 feet;

thence run North 60"43'57" East, a distance of 13.55 feet;

thence run South 65\*37'06" East, a distance of 18.45 feet;

thence run South 88\*26'22" East, a distance of 56.13 feet;

thence run South 83'51'33" East, a distance of 17.91 feet to an intersection with a non-tangent curve concave Southwesterly; thence run Southerly and Easterly, along said curved line, having a radius of 696.26 feet, an arc distance of 485.12 feet, a central angle of 39'55'14", a chord distance of 475.37 feet, and a chord bearing of South 48'30'37" East to a non-tangent point;

thence run South 64\*58'05" East, a distance of 123.10 feet;

thence run South 21°01'10" East, a distance of 122.30 feet;

thence run South 48°24'00" East, a distance of 125.05 feet;

thence run South 58°12'03" East, a distance of 48.60 feet to an intersection with a non-tangent curve concave Southwesterly; thence run Southerly and Easterly, along said curved line, having a radius of 659.17 feet, an arc distance of 286.45 feet, a central angle of 24°53'54", a chord distance of 284.20 feet, and a chord bearing of South 29°56'09" East to a non-tangent point;

thence run South 04"45'55" East, a distance of 50.21 feet;

thence run South 28'58'17" West, a distance of 59.60 feet to an intersection with a non-tangent curve concave Easterly; thence run Southerly and Easterly, along said curved line, having a radius of 25.00 feet; an arc distance of 49.86 feet, a central angle of 114'16'43", a chord distance of 42.00 feet, and a chord bearing of South 11'17'59" East to a Point of Compound Curvature of a curve to the left, having a radius of 2,326.70 feet and a central angle of 23'16'46"; thence Southerly and Easterly along the arc of said curve, an arc distance of 945.35 feet, having a chord distance of 938.86 feet and a chord bearing of South 80°04'43" East, to a non-tangent point;

thence run North 69"16'33" East, a distance of 64.52 feet;

thence run North 50°41'13" East, a distance of 375.37 feet;

thence run North 07"22'40" East, a distance of 43.62 feet;

thence run North 64\*06'19" West, a distance of 109.39 feet; thence run North 52\*22'04" East, a distance of 106.67 feet;

thence run North 14'13'40" West, a distance of 37.98 feet; thence run North 33"38'42" West, a distance of 91.32 feet; thence run North 23'37'09" West, a distance of 62.51 feet; thence run North 42°28'37" West, a distance of 70.84 feet; thence run North 30'02'57" West, a distance of 85.55 feet; thence run North 24\*46'11" West, a distance of 62.66 feet; thence run North 49°50'45" West, a distance of 61.26 feet; thence run North 24\*05'10" West, a distance of 54.09 feet; thence run North 18'08'51" West, a distance of 38.39 feet; thence run North 11°22'39" West, a distance of 81.88 feet; thence run North 21'27'23" West, a distance of 63.40 feet; thence run North 31"30'14" West, a distance of 87.12 feet; thence run North 09'24'38" East, a distance of 55.39 feet; thence run North 22'28'41" West, a distance of 55.96 feet; thence run North 21°13'48" West, a distance of 77.16 feet; thence run North 18'18'34" West, a distance of 36.60 feet; thence run North 24°22'20" East, a distance of 44.39 feet; thence run North 39'07'39" West, a distance of 120.32 feet; thence run North 04"21'01" East, a distance of 93.35 feet; thence run North 20°54'13" West, a distance of 61.03 feet; thence run North 36'03'04" West, a distance of 95.57 feet; thence run North 10°17'44" East, a distance of 54.59 feet; thence run North 15'05'02" West, a distance of 90.46 feet; thence run North 25'11'07" East, a distance of 67.64 feet; thence run North 42°01'45" East, a distance of 99.30 feet; thence run South 77'18'15" East, a distance of 82.36 feet; thence run South 26'19'13" East, a distance of 108.61 feet; thence run South 15'16'30" East, a distance of 76.49 feet; thence run South 25"26'40" East, a distance of 100.99 feet; thence run South 34'52'47" East, a distance of 163.30 feet; thence run South 02'09'18" West, a distance of 87.16 feet; thence run South 20°14'07" East, a distance of 133.50 feet; thence run South 00"36'54" East, a distance of 55.43 feet; thence run North 76'39'15" East, a distance of 235.88 feet to an intersection with a non-tangent curve concave Northwesterly; thence run Northerly and Easterly, along said curved line, having a radius of 1,717.33 feet, an arc distance of 408.67 feet, a central angle of 13'38'04", a chord distance of 407.71 feet, and a chord bearing of North 50'08'29" East to an intersection with a non-tangent curve concave Westerly; thence run Northerly and Easterly, along said curved line, having a radius of 481.45 feet, an arc distance of 365.21 feet, a central angle of 43°27'45", a chord distance of 356.52 feet, and a chord bearing of North 12°27'56" East to a non-tangent point; thence run North 20'01'12" West, a distance of 169.13 fect; thence run North 37°53'36" West, a distance of 58.73 feet; thence run North 26"34'25" West, a distance of 74.47 feet; thence run North 58'12'03" West, a distance of 24.50 feet; thence run South 42'24'57" West, a distance of 67.26 feet; thence run South 87'01'18" West, a distance of 127.79 feet; thence run North 23°08'02" West, a distance of 72.34 feet; thence run North 66'00'53" West, a distance of 102.20 feet;

thence run North 07°34'28" West, a distance of 128.60 feet; thence run North 16°02'55" West, a distance of 46.40 feet;

thence run North 44°06'52" West, a distance of 84.08 feet;

thence run North 30°40′48" West, a distance of 314.11 feet to an intersection with the Easterly line of the aforementioned City of Daytona Beach Sewage Treatment Plant property; thence run North 00°37'36" West, along said Easterly property line, a distance of 1,368.60 feet to the POINT OF BEGINNING of this description, said parcel containing 129.05 acres, said parcel also being subject to any other easements or rights of way of record.

#### TOGETHER WITH

A portion of Section 29, Township 15 South, Range 32 East, Volusia County, Florida, being more particularly described as follows: As a Point of Reference, commence at 4" x 4" concrete monument marking the Northeast corner of said Section 29, being also the Northwest corner of Section 28, Township 15 South, Range 32 East, Volusia County, Florida; thence run North 89'31'30" East, along the North line of said Section 28, a distance of 670.56 feet to an intersection with the Easterly line of the City of Daytona Beach Sewage Treatment Plant, as described in Official Records Book 1875, Page 1551, of the Public Records of Volusia County, Florida; thence, departing said Section line, run South 00'37'36" East, along the East line of said City of Daytona Beach Sewage Treatment Plant, a distance of 1,719.32 feet to the Southeasterly corner thereof; thence run South 89'33'36" West, along the South line of said City of Daytona Beach Sewage Treatment Plant, a distance of 1,600.46 feet to the Southwesterly corner thereof, said point also lying on the Easterly line of the City of Daytona Beach Municipal Stadium property, as described in Official Records Book 2918, Page 767, of the Public Records of Volusia County, Florida; thence, departing said Easterly line of the City of Daytona Beach Municipal Stadium property, a distance of 355.41 feet to a point therein and the POINT OF BEGINNING of this description; thence, departing said Easterly line of the City of Daytona Beach Municipal Stadium property, run South 55'28'47" East, a distance of 174.70 feet;

thence run South 62'09'45" East, a distance of 63.24 feet; thence run South 89'26'33" East, a distance of 69.26 feet; thence run South 59'58'58" East, a distance of 85.16 feet; thence run South 70'16'44" East, a distance of 35.75 feet;

thence run South 80'34'26" East, a distance of 547.25 feet to an intersection with a non-tangent curve concave Westerly; thence run Southerly and Easterly, along said curved line, having a radius of 49.30 feet, an arc distance of 134.15 feet, a central angle of 155'54'52", a chord distance of 96.43 feet, and a chord bearing of South 02'30'07" East to an intersection with a non-tangent curve concave Northerly; thence run Southerly and Westerly, along said curved line, having a radius of 2,535.02 feet, an arc distance of 231.45 feet, a central angle of 05'13'52", a chord distance of 231.37 feet, and a chord bearing of South 78'37'25" West to an intersection with a non-tangent curve concave Northerly; thence run Southerly and Westerly, along said curved line, having a radius of 6,960.41 feet, an arc distance of 648.72 feet, a central angle of 05'20'24", a chord distance of 648.48 feet, and a chord bearing of South 86'13'33" West to a non-tangent point;

thence run South 73\*17'38" West, a distance of 43.35 feet to an intersection with the Easterly line of the aforementioned City of Daytona Beach Sewage Treatment Plant; thence run North 00\*38'29" West, along said Easterly line, a distance of 470.65 feet to the POINT OF BEGINNING of this description, said parcel containing 5.38 acres, said parcel also being subject to any other easements or rights-of-way of record.

### TOGETHER WITH

A portion of Section 29, Township 15 South, Range 32 East, Volusia County, Florida, being more particularly described as follows: As a Point of Reference, commence at 4" x 4" concrete monument marking the Northeast corner of said Section 29, being also the Northwest corner of Section 28, Township 15 South, Range 32 East, Volusia County, Florida; thence run North 89°31'30" East, along the North line of said Section 28, a distance of 670.56 feet to an intersection with the Easterly line of the City of Daytona Beach Sewage Treatment Plant, as described in Official Records Book 1875, Page 1551, of the Public Records of Volusia County, Florida; thence,

departing said Section line, run South 00°37'36" East, along the East line of said City of Daytona Beach Sewage Treatment Plant, a distance of 1,719.32 feet to the Southeasterly corner thereof; thence run South 89°33'36" West, along the South line of said City of Daytona Beach Sewage Treatment Plant, a distance of 2,000.46 feet to the Southwesterly corner thereof, said point also lying on the Easterly line of the City of Daytona Beach Municipal Stadium property, as described in Official Records Book 2918, Page 767, of the Public Records of Volusia County, Florida; thence run South 00°38'29" East, along the Easterly line of said City of Daytona Beach Municipal Stadium property, a distance of 874.52 feet to a point therein and the POINT OF BEGINNING of this description; thence, departing said Easterly line of the City of Daytona Beach Municipal Stadium property, run South 42°52'22" East, a distance of 65.02 feet; thence run South 58°12'03" East, a distance of 17.04 feet;

thence run North 58'31'38" East, a distance of 66.46 feet;

thence run North 79°16'15" East, a distance of 76.49 feet;

thence run South 44'08'34" East, a distance of 158.05 feet; thence run South 04'39'05" West, a distance of 91.94 feet; thence run South 84'32'18" West, a distance of 57.01 feet; thence run South 71'44'03" West, a distance of 47.44 feet; thence run North 76'13'20" West, a distance of 67.22 feet;

thence run North 72°23'11" West, a distance of 74.37 feet;

thence run North 79'10'20" West, a distance of 6.08 feet;

thence run South 05"15'18" West, a distance of 88.42 feet;

thence run South 26'09'03" West, a distance of 84.43 feet to an intersection with the Easterly line of the aforementioned City of Daytona Beach Municipal Stadium property; thence run North 00"38'29" West, along said Easterly property line, a distance of 357.23 feet to the POINT OF BEGINNING of this description, said parcel containing 1.29 acres, more or less, said parcel also being subject to any other easements or rights-of-way of record.

### TOGETHER WITH

A portion of the Southwest one-quarter of Section 33, Township 15 South, Range 32 East, Volusia County, Florida, being more particularly described as follows: As a Point of Reference, commence at a concrete monument marking the West 1/4 corner of said Section 33; thence run South 01°01'10" East, along the West line of said Section 33, a distance of 364.98 feet to an intersection with the Easterly right-of-way line of the 200-foot wide right-of-way of LPGA boulevard (formerly the Eleventh Street Extension), as shown on the State of Florida Department of Transportation right-of-way map, Section 79507-2602, sheet 3, revision dated October 25, 1974; thence run South 39°02'50" East (South 39°08'15" East per said FDOT map); a distance of 384.15 feet to a point therein, said point being the POINT OF BEGINNING of this description, said point also being the Northwesterly corner of that parcel of land deeded from the County of Volusia to Indigo Group Inc., as described in Official Records Book 4190, Page 4903, of the Public Records of Volusia County, Florida; thence run along the boundary of said parcel the following courses and distances:

thence run South 61°39'47" East (South 61°45'12" East per FDOT map) a distance of 589.66 feet; thence run South 75°51'50" East (South 75°57'15" East per FDOT map) a distance of 747.19 feet;

thence run North 74°43'54" East (North 74°38'29" East per FDOT map) a distance of 390.65 feet to a point in the Northerly right of way line of State Road 600, as shown on the aforementioned right-of-way map; thence run South 50°57'10" West (South 50°51'45" West per FDOT map), along said Northerly right of way line, a distance of 388.00 feet to the Point of Curvature of a curve to the right; thence run Northerly and Westerly, along said curved right-ofway line, having a radius of 644.00 feet, an arc distance of 1011.59 feet, a central angle of 90°00'00", having a chord distance of 910.75 feet, and a chord bearing of North 84°02'50" West, to the Point of Tangency thereof; thence run North 39°02'50" West (North 39°08'15" West per FDOT map), along said right of way line, a distance of 656.00 feet to the POINT OF BEGINNING of this description, said parcel containing 8.65 acres, said parcel also being subject to any other easements or rights of way of record.

LESS

·.· ·.

A portion of the Southwest one-quarter of Section 33, Township 15 South, Range 32 East, Volusia County, Florida, being more particularly described as follows: As a Point of Reference, commence at a concrete monument marking the West 1/4 corner of said Section 33; thence run South 01'01'10" East, along the West line of said Section 33, a distance of 364.98 feet to an intersection with the Easterly right-of-way line of the 200-foot wide right-of-way of LPGA boulevard (formerly the Eleventh Street Extension), as shown on the State of Florida Department of Transportation right-of-way map, Section 79507-2602, sheet 3, revision dated October 25, 1974; thence run South 39'02'50" East (South 39'08'15" East per said FDOT map), a distance of 384.15 feet to a point therein, said point also being the Northwesterly corner of that parcel of land deeded from the County of Volusia to Indigo Group Inc., as described in Official Records Book 4190, Page 4903, of the Public Records of Volusia County, Florida; thence run along the boundary of said parcel the following courses and distances:

thence run South 61°39'47" East (South 61°45'12" East per FDOT map) a distance of 589.66 feet; thence run South 75°57'15" East per FDOT map) a distance of 747.19 feet to the POINT OF BEGINNING of this description; thence run North 74°43'54" East (North 74°38'29" East per FDOT map) a distance of 390.65 feet to a point in the Northerly right of way line of State Road 600, as shown on the aforementioned right-of-way map; thence run South 50°57'10" West (South 50°51'45" West per FDOT map), along said Northerly right of way line, a distance of 388.00 feet to the Point of Curvature of a curve to the right; thence run Southerly and Westerly, along said curved right-of-way line, having a radius of 644.00 feet, an arc distance of 85.00 feet, a central angle of 07°33'46", having a chord distance of 84.94 feet, and a chord bearing of South 54°44'03" West, to a point therein; thence, departing said right-of-way line, run North 01°51'46" West a distance of 190.81 feet to the POINT OF BEGINNING of this description, said parcel containing 0.86 acres, said parcel also being subject to any other easements or rights of way of record.

02/14/2007 12:17 PM Instrument# 2007-036129 # 1 Book: 6007 Page: 3933

This instrument prepared Robert F. Apgar, Esquire Post Office Box 10809 out prepared by: Daytona Beach, Florida 32120-0809

#### CORRECTIVE PARTIAL RELEASE OF MORTGAGE

[This Corrective Partial Release of Meetgage is given to correct that costain Partial Release of Moetgage dated January 25, 2007, and recorded January 29, 2007, In Official Records Book 5997, Page 3225, of the Public Records of Volusia Correly, Florida, in ceden to include the 1999 Modification of Premissory Mode, Modification ed Moetgage and Security Agreemant and Other Descanded date March 31, 1999.]

KNOW ALL MEN BY THESE PRESENTS, that the property described below ("Released Property") is hereby released and discharged from that certain 1999 Modification of Promissory Note, Modification of Mortgage and Security Agreement and Other Documents dated March 31, 1999, and recorded in Official Records Book 4421, Page 639, of the Public Records of Volusia County, Florida, made and executed by CONSOLIDATED-TOMOKA LAND CO., in favor of THE PRUDENTIAL INSURANCE COMPANY OF AMERICA, as the same has been modified from time to time, the last Note and Mortgage Modification and Additional Advance Agreement being dated July 1, 2002 and recorded in OR Book 4915, Page 3753 of the Public Records of Volusia County, Florida and as assigned to SUNTRUST BANK by Assignment of Mortgage dated July 1, 2002, and recorded August 22, 2002, in Official Records Book 4915, Page 3744, Public Records of Volusia County, Florida:

The Released Property is described as set forth on Exhibit A attached hereto and made a part hereof.

This Partial Release of Mortgage shall also serve to release those certain financing statements recorded in Official Records Book 4915, Page 3761, and in Official Records Book 4421, Page 675, as continued in Official Records Book 5224, Page 3544, Public Records of Volusia County, Florida as to the Released Property.

The undersigned owner and holder of said mortgage and financing statements does hereby release Released Property from said mortgage and consent that the same be discharged of record as to the Released Property.

WITNESS MY HAND and seal this 6 day of February, 2007.

Signed, sealed and delivered

in the presence of: Cu Sunda Frinted Name: LINON CRISP

W. Landa Duce-Printed Name: BRUAR W. TRETERS

By: Willam A NA in

SUNTRUST BANK

William H. Davison President and CEO

#### STATE OF FLORIDA COUNTY OF VOLUSIA

I HEREBY CERTIFY that on this day before me, an officer duly authorized to take acknowledgments, personally appeared William H. Dayison, President and CRO of Surfarst Bank, who is known to me as the person described above and who executed the foregoing Partial Release of Mortgage and he acknowledged before me that he executed the same. He is personally known to me.

IN WITNESS WHEREOF I have set my hand and official seal in the place aforesaid this Le day of February, 2007. 6

ny Public String Porkia ya H Deli enmüsslon 00537299 1 05057299

MyCa

er 

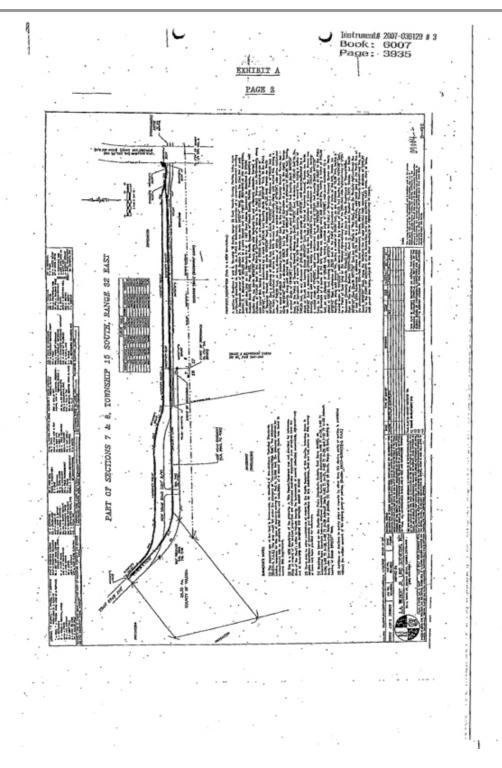
Instrument# 2007-036129 # 2 Book: 6007------Page: 3934

EZHIBIT A

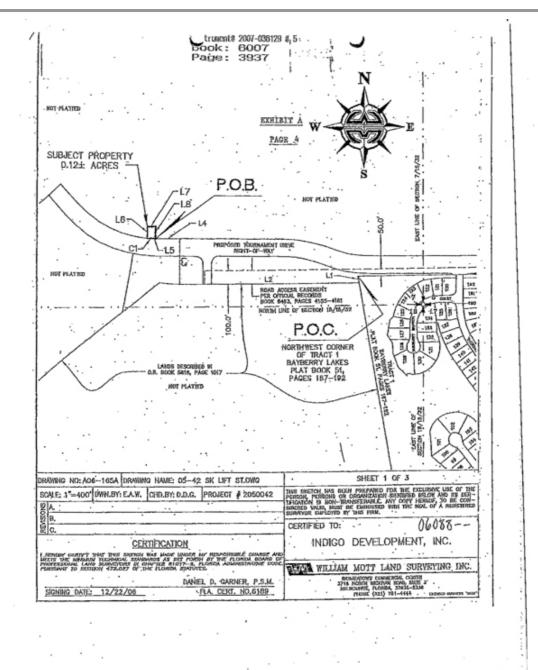
45. 144

1

A partier of Sections 7 and 8, Tommitip 15 South, Ronge 32 East, Valueia County, Florida, being more particularly described as follows: As a Point of Reference, commence at a concrete monument marking the Southeast corner of sold Section 7; thence run North 00'27'41" West, along the East line of sold Section 7, a distance of 200.55 feet to a point therein and the PONT OF BECINNNG of this description, sold point also lying on the Northerly fine of a 100° Road Accesse Eesement os described in Official Records Book 545, Poge 4155, of the Public Records of Volusia County, Fiorida; thence, departing sold Section 1, nr., run South B3920'50" West, doing sold Northerly line and a Westerly extension thereof, a distance of 1724.61 feet to the Point of Europarty in a dia to Westerly extension thereof, a distance of 1734.61 feet to the Point of Sol 40.56 feet bearing North 8650'49" West, is the Point of Tangency thereof; thence run North 4302'28" Kest, a distance of 471.35 feet; thence run North 4302'28". East a distance of 190.26 feet to the Point of Curvature of a curve to the left; thence run South 43'22'28" East a distance of 190.26 feet to the Point of Curvature of a curve to the left; thence run South 43'22'28" East a distance of 190.26 feet to the Point of Curvature of a curve to the 192.31 feet, a central angle of 47'30'50', eoid curve sublended by a chord of 592.31 feet to the Point of Tangency thereof; thence run South 43'22'28" East a distance of 190.26 feet to the Point of Curvature of a curve to the left; thence run South 43'22'28" East a distance of 100.43 feet to the Point of Tangency thereof; thence run South 71'16'50" East a distance of 100.43 feet to the Point of Curvature of a curve to the left; thence run South 71'16'50" East a distance of 100.43 feet to the Point of Caryoture of a curve to the left; thence run South 71'16'50". East a distance of 100.43 feet to the Point of Caryoture of a curve to the left; thence run South 71'16'50". East a distance of 100.43 feet to the Point of Caryoture of a curve t



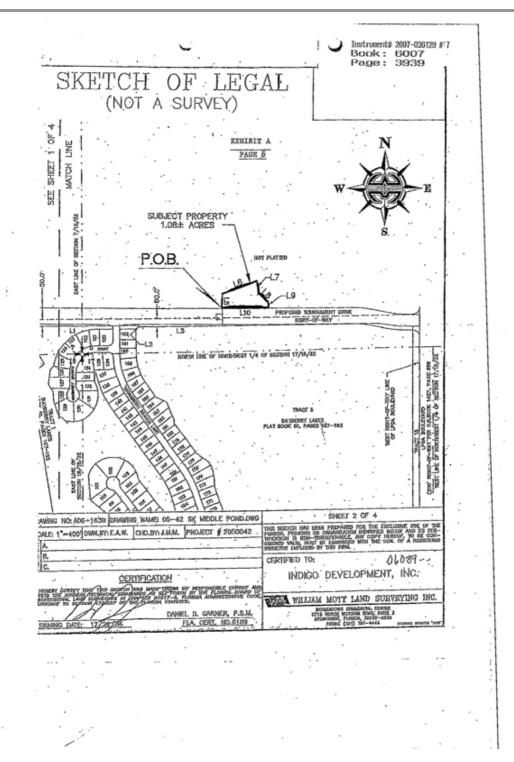
	Instruments 2007-036129 # 4
1	Page: 3936
1	
SKETCH OF I (not a surve	Y)
LEGAL DESCRIPTION: (BY SURV	
A portion of land lying in Section Volusia County, Florida, being m	7, Township 16 South, Range 32 East, ore particularly described as follows:
according to the Plat thereof, as 192, of the Public Records of the South 09°49'41" East along the V of 50.65 Feet to the Northeast co 5818, Page 1017, as recorded i County; thence South 89°20'50" described in said O.R. Book 58 Feet; thence leaving said Northeast distance of 318.25 Feet to the	comer of Tract 1, Bayberry Lakes, recorded in Plat Book 51, Pages 167- said Volusia County, Florida; thence Vest line of the said Tract 1, a distance orner of Lands described in O.R. Book in the Public Records of said Volusia West along the North line of Lands 18, Page 1017, a distance of 1,268.27 th line run North 00°03'18" West, a North Right-of-Way line of proposed
Tournament Drive; thence Sou Right-of-Way line, a distance BEGINNING; thence continue So Right-of-Way line, a distance of a circular curve concave to the No a central angle of 04°01'29"; the Right-of-Way line and the arc of Feet; thence leaving said North West, a distance of 83.18 Feet; the	th 89°56'42" West along said North of 175.49 Feet to the POINT-OF- outh 89°56'42" West along said North 3.06 Feet to the point of curvature of a rth, having a radius of 740.00 Feet, and hence run Westerly along said North f said curve an arc distance of 51.98 Right-of-Way line run North 00°03'18" hence North 89°56'42" East, a distance 13'18" East, a distance of 85.00 Feet to
Containing 0.12 Acres of land mo	ore or less.
DRAWING NO: ADS-165C DRAWING NAME: 05-42 SK LIFT S SCALE: N/A. DWN.BY:E.A.W. CHD.BY:J.M.M. PROJECT	2050042 The sistent Has each phenymetr from the Exclusive use or the method, precision on diservations in a similar to a single for the for- treaction is non-impartmentation and form the single for the con- sequence with the consistence of the single for the single form is provided with a blost be consistent with the single of a redistinges is plancing a single for the first.
<u> 数</u> 日、	INDIGO DEVELOPMENT, INC.
CERTIFICATION	
I HEREET GERIEVT THAT THE BOTTON HAR HALL UNDER AT RESPONSE WEETS THE ANALYSIS TERMONE BURNARS AS BET FORM BY THE AL PROFESSION LAND BURNERS BI CONTERT BOTTON BY THE AL PURISHING TO BEFORE 472,007 OF THE FLORIDG BARDIES	WILLIAM MOTT LAND SURVEYING INC.
SIGNING DATE: 12/22/09 FLA. ODATE:	
يريده بالالتان الرأ	والالا المالية المتحد مترامين
and the second	



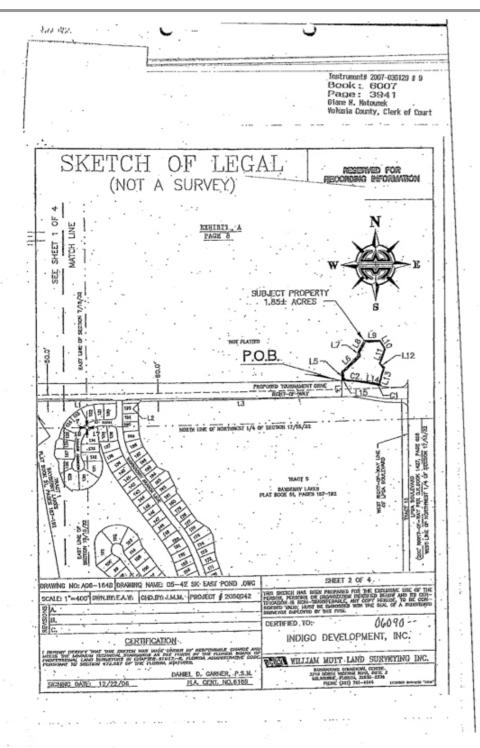
. ....

.....

11	CIZEUDOTT OF TECAT Book: 6007	
1	SKETCH OF LEGAL	
	(NOT A SURVEY)	
	BXILIPIT A	
	LEGAL DESCRIPTION: (BY SURVEYOR)	
	A portion of land lying in Section 8, Township 15 South, Range 32 East, Volusia County, Florida, being more particularly described as follows:	
	Commence at the Northwest corner of Tract 1, of Bayberry Lakes, according to the Plat thereof, as recorded in Plat Book 51, Pages 167-192, of the Public Records of the said Volusia County; thence run along the North line of said Bayberry Lakes for the following three calls: North 89°20'50" East, a distance of 900.57 Feet; thence South 00°39'10" East, a distance of 10.00 Feet; thence North 89°20'50" East, a distance of 635.82 Feet; thence leaving said North line run North 00°05'30" West, a distance of 131.63 Feet to the North Right-of-Way line of proposed Tournament Drive and the POINT-OF-BEGINNING; thence leaving said North Right-of- Way line run North 00°05'30" West, a distance of 105.28 Feet; thence North 69°55'30" East, a distance of 275.08 Feet; thence South 06°58'35" East, a distance of 86.65 Feet; thence South 46°56'39" East, a distance of 101.13 Feet; thence South 00°07'24" West, a distance of 44.32 Feet to the said	
	North Right-of-Way line of proposed Tournament Drive; thence South 89°56'42" West along said North Right-of-Way line, a distance of 342.52 Feet to the POINT-OF-BEGINNING.	
	89°56'42" West along said North Right-of-Way line, a distance of 342.52	
	89°56'42" West along said North Right-of-Way line, a distance of 342.52 Feet to the POINT-OF-BEGINNING.	
	89°56'42" West along said North Right-of-Way line, a distance of 342.52 Feet to the POINT-OF-BEGINNING.	
	89°56'42" West along said North Right-of-Way line, a distance of 342.52 Feet to the POINT-OF-BEGINNING.	
	89°56'42" West along said North Right-of-Way line, a distance of 342.52 Feet to the POINT-OF-BEGINNING.	
	89°56'42" West along said North Right-of-Way line, a distance of 342.52 Feet to the POINT-OF-BEGINNING.	1.1.1.1.1.1.1.1.1.1.1.1.1.1.1.1.1.1.1.
	89°56'42" West along said North Right-of-Way line, a distance of 342.52 Feet to the POINT-OF-BEGINNING. Containing 1.08 Acres of land more or less.	1. 1. 1. 1. 1. 1. 1. 1. 1. 1. 1. 1. 1. 1
	89°56'42" West along said North Right-of-Way line, a distance of 342.52         Feet to the POINT-OF-BEGINNING.         Containing 1.08 Acres of land more or less.         DRAWING NO: ADG-163D DRAWING NAME: 05-42 SK MROLE POND.0W0         SHEET 4 OF 4         SCALE: N/A         DWN.BY: E.A.W. CHD.SYN J.M.M. PROJECT # 2050042.	
	89°56'42" West along said North Right-of-Way line, a distance of 342.52         Feet to the POINT-OF-BEGINNING.         Containing 1.08 Acres of land more or less.         DRAWING NO: AGG-163D DRAWING NAME: 05-42 SK MIROLE POND.DWO         SCALE: N/A       DWALMY-EA.W. CHD.BY J.M.M. PROJECT # 2050042.         Year of the point of the provide the point of the provide the pro	
	89°56'42" West along said North Right-of-Way line, a distance of 342.52         Feet to the POINT-OF-BEGINNING.         Containing 1.08 Acres of land more or less.         DRAWING NO: ADG-163D DRAWING NAME: 05-42 SK MIDDLE POND.DWD         SCALE: N/A       DIRAWING NAME: 05-42 SK MIDDLE POND.0WD	
	89°56'42" West along said North Right-of-Way line, a distance of 342.52         Feet to the POINT-OF-BEGINNING.         Containing 1.08 Acres of land more or less.         DRAWING NO: ADG-163D DRAWING NAME: 05-42 SK MIDDLE POND.DWO         SCALE: N/A       DWN.BY: E.A.W. CHD.SY: J.M.M. PROJECT # 2050042.         PERMING NO: ADG-163D DRAWING NAME: 05-42 SK MIDDLE POND.DWO         SCALE: N/A       DWN.BY: E.A.W. CHD.SY: J.M.M. PROJECT # 2050042.         PERMING REPORT: TO:       DWO.BY: CHD.SY: J.M.M. PROJECT # 2050042.         PERMING REPORT: TO:       DWO.BY: CHD.SY: J.M.M. PROJECT # 2050042.         PERMING REPORT: TO:       DWO.BY: SHEET 4: OF 4         CERTIFICATION       CERTIFICATION	
	89°56'42" West along said North Right-of-Way line, a distance of 342.52         Feet to the POINT-OF-BEGINNING.         Containing 1.08 Acres of land more or less.         DRAWING NO: A06-163D DRAWING NAME: 05-42 SK MEDDLE POND.DWO         SCALE: N/A         DWN.BY: EAW.         CHD.SY J.M.M.         PROPERT 4: 0F 4         SCALE: N/A         DWN.BY: EAW.         CHD.SY J.M.M.         PROPERT 4: 0F 4         SCALE: N/A         DWN.BY: EAW.         CHD.SY J.M.M.         PROPERT 4: 0F 4         C.         CERTIFICATION         CERTIFICATION         LABSE TO STANDARD STREAM OF THE PROPERT AND SURVEY FING INC.         CERTIFICATION         LABSE TO STREAM OF THE PROPERT AND SURVEY FING INC.	
	89°56'42" West along said North Right-of-Way line, a distance of 342.52         Feet to the POINT-OF-BEGINNING.         Containing 1.08 Acres of land more or less.         DRAWING NO: A06-163D DRAWING NAME: 05-42 SK MEDDLE POND.DWO         SCALE: N/A         DWN.BY: EAW.         CHD.SY J.M.M.         PROPERT 4: 0F 4         SCALE: N/A         DWN.BY: EAW.         CHD.SY J.M.M.         PROPERT 4: 0F 4         SCALE: N/A         DWN.BY: EAW.         CHD.SY J.M.M.         PROPERT 4: 0F 4         C.         CERTIFICATION         CERTIFICATION         LABSE TO STANDARD STREAM OF THE PROPERT AND SURVEY FING INC.         CERTIFICATION         LABSE TO STREAM OF THE PROPERT AND SURVEY FING INC.	
	89°56'42" West along said North Right-of-Way line, a distance of 342.52         Feet to the POINT-OF-BEGINNING.         Containing 1.08 Acres of land more or less.         DRAWING NO: ADG-163D DRAWING NAME: 05-42 SK MIODLE POND.DWD         SCALE: N/A       DWALBY: E.A.W. CHD.BY: J.M.M. PROJECT # 2050042.         The exercise of additional and more or less.         SCALE: N/A       DWALBY: E.A.W. CHD.BY: J.M.M. PROJECT # 2050042.         The exercise of additional addit	
	89°56'42" West along said North Right-of-Way line, a distance of 342.52         Feet to the POINT-OF-BEGINNING.         Containing 1.08 Acres of land more or less.         DRAWING NO: A06-163D DRAWING NAME: 05-42 SK MEDDLE POND.DWO         SCALE: N/A         DWN.BY: EAW.         CHD.SY J.M.M.         PROPERT 4: 0F 4         SCALE: N/A         DWN.BY: EAW.         CHD.SY J.M.M.         PROPERT 4: 0F 4         SCALE: N/A         DWN.BY: EAW.         CHD.SY J.M.M.         PROPERT 4: 0F 4         C.         CERTIFICATION         CERTIFICATION         LABSE TO STANDARD STREAM OF THE PROPERT AND SURVEY FING INC.         CERTIFICATION         LABSE TO STREAM OF THE PROPERT AND SURVEY FING INC.	
	89°56'42" West along said North Right-of-Way line, a distance of 342.52         Feet to the POINT-OF-BEGINNING.         Containing 1.08 Acres of land more or less.         DRAWING NO: A06-163D DRAWING NAME: 05-42 SK MEDDLE POND.DWO         SCALE: N/A         DWN.BY: EAW.         CHD.SY J.M.M.         PROPERT 4: 0F 4         SCALE: N/A         DWN.BY: EAW.         CHD.SY J.M.M.         PROPERT 4: 0F 4         SCALE: N/A         DWN.BY: EAW.         CHD.SY J.M.M.         PROPERT 4: 0F 4         C.         CERTIFICATION         CERTIFICATION         LABSE TO STANDARD STREAM OF THE PROPERT AND SURVEY FING INC.         CERTIFICATION         LABSE TO STREAM OF THE PROPERT AND SURVEY FING INC.	
	89°56'42" West along said North Right-of-Way line, a distance of 342.52         Feet to the POINT-OF-BEGINNING.         Containing 1.08 Acres of land more or less.         DRAWING NO: ADG-1630 DRAWING NAME: 05-42 SK MODALE POND.DWG         SCALE: N/A       DWM.EM.E. 05-42 SK MODALE POND.DWG         SCALE: N/A       DWM.EM.EM.E. 05-42 SK MODALE POND.DWG         SCALE: N/A       DWM.EM.E. 05-42 SK MODALE POND.DWG         SCALE: N/A       DWM.EM.E. 05-42 SK MODALE POND.DWG         SCALE: N/A       DWM.EM.E. 05-42 SK MODALE POND.EM.E. 05-45 SK MODALE POND.	
	89°56'42" West along said North Right-of-Way line, a distance of 342.52         Feet to the POINT-OF-BEGINNING.         Containing 1.08 Acres of land more or less.         DRAWING NO: ADG-1630 DRAWING NAME: 05-42 SK MODALE POND.DWG         SCALE: N/A       DWM.EM.E. 05-42 SK MODALE POND.DWG         SCALE: N/A       DWM.EM.EM.E. 05-42 SK MODALE POND.DWG         SCALE: N/A       DWM.EM.E. 05-42 SK MODALE POND.DWG         SCALE: N/A       DWM.EM.E. 05-42 SK MODALE POND.DWG         SCALE: N/A       DWM.EM.E. 05-42 SK MODALE POND.EM.E. 05-45 SK MODALE POND.	



1	5/					: 6007 : 3940	
1	/						_
	SKE	and the state of the state		EGAL		545.	
		(NUT P	SURVE	EXELETY A			
	LEGAL DESC	RIPTION: (E		the second se			
	A portion of County, Florid	land lying in da, being m	1 Section 8, T ore particular	ownship 15 S ly described a	outh, Range follows:	32 East, Volusia	a
	the Plat ther Records of t Bayberry Lak 900.67 Feet; 1 89°20'50'' Ea: North 00°06'4 proposed Too North Right- thence North East, a distai Feet; thence 29°30'10'' East of 113.66 Fee South 19°28'' line of propose circular curve angle of 00,'2 Westerly alor	reof, as rec the said Vol tes for the f thence Sout st, a distan- 15" West, a urnament Di of-Way line 148°15'02" I nce of 38.44 North 89°t st, a distanc et, thence s 16" West, a, sed Tournan a concave to 25'39"; then 19 the said J 6.74 Feat; t urnament Di	arded in Pla lusia County, ollowing thre th 00°39'10" E ce of 1,593.11 distance of 11 run North () East, a distant East, a distant East, a distant East, a distant South 50°19'0 distance of 1 nent Drive an o the North; h ce from a fan North Right o thence run a rive for the fo the point of c	t Book 61, P t Hence run e calls: North ast, a distance 3 Feet; thence 21.64 Feet to the POINT-OF-BEG 000645" West oc of 179.35 a North 30°183 a distance of at; thence Sou 6" East, a dist 46.86 Feet to d to the point aving a radius gent bearing f-Way line and long the said lowing three curvature of a	ages 167-192 along the No 89°20'50" Ea e of 10,00 Fe e leaving said the North Rigg NNING; the t, a distance Feet; thence 82" East, a d 125.99 Feet th 21°45'00" 1 tance of 48. the said North of curvature of 740.00 Fe of North 78°4 the arc of s North Righ calls: North 7 curvalar curve	es, according to 2, of the Public rth line of said at, a distance of et; thence North 1 North line run to of Way line of to 69.91 Feet North 05°42'55 istance of 96.92 ; thence South Mest, a distance th Right-of-Way of a non tangen et, and a centra 9'02" West, run ald curve an arc 5°2'23" West, a concave to the 140755" thence	cdffnnffd F" Sheevituncfae
	distance of 9 South, having Westerly alor	g a radius of ng the arc of	fsaid curve a	n arc distance	of 175.34 Fe	et; thence South	e h
	distance of 9 South, having Westerly alor 89°56'42" We	g a radius o ng the arc of st, a distanc	fsaid curve a	n arc distance at to the POINT	of 175.34 Fe	et; thence South	e h
	distance of 9 South, having Westerly alor 89°56'42" We	g a radius on ng the arc of st, a distanc .85 Acres of	f said curve a e of 25.47 Fee land more or	n arc distance at to the POINT less.	of 175.34 Fe -OF-BEGINN sheer 4	NG. NG.	h
	distance of 90 South, having Westerly alor 89°56'42" We Containing 1. DRAWING NO: AGE-194 GCALE N/A DWN.4	g a radius on ng the arc of st, a distanc .85 Acres of to pawmic name	f said curve a e of 25.47 Fee land more or	n arc distance at to the POINT less.	of 175.34 Fe -OF-BEGINN sheer 4	NG. NG.	h
	distance of 90 South, having Westerly alor 89°56'42" We Containing 1. DRWMMA NO: A06-194 SOLLE N/A DWH.4 2014. 2014. 2014.	g a radius on ng the arc of st, a distanc .85 Acres of to pawmic name	f said curve a e of 25.47 Fee land more or	n arc distance at to the POINT less.	of 175.34 Fe -OF-BEGINN siter 4 144 both respector to any construction with the second second second the second se	et; thence South NG. 0F 4 The Vill Dougent UNE OF 7 The Vill Doug And The Col Network Col And States	h
	distance of 90 South, having Westerly alor 89°56'42" We Containing 1. br/www.no: Add-194 soute: N/A DWN.4 80/12 N/A DWN.4 80/1	g a radius on ng the arc of st, a distance 85 Acres of he pawme name break. OHD. CERTIFICAL	F said curve a e of 25.47 Fee land more or 05-42 SK EXST P J.M.M. PROJECT #	n arc distance at to the POINT less. 2050042 Teless month research res research research research research research rese	of 175.34 Fe -OF-BEGINN siter 4 144 both respector to any construction with the second second second the second se	et; thence South NG. 66 4 The Vill Dotument Line of 7 Instrument Bold of A month Hard Het Bold of A month Bold Het Bold of A month Old OGO -	h
	distance of 90 South, having Westerly alor 89°56'42" We Containing 1. DRWMMA NO: A06-194 SOLLE N/A DWH.4 2014. 2014. 2014.	g a radius on ng the arc of st, a distance 85 Acres of he pawme name break. OHD. CERTIFICAL	F said curve a e of 25.47 Fee land more or : 06-42 SK EAST P : JM.M. PROJECT # : JM.M. PROJECT #	n arc distance at to the POINT less.	of 175.34 Fe -OF-BEGINN SHEET 4 LIMA BOTH FREME BOTH FREME BOTH FREME BOTH FREME D TO: IDIGO DEVELO	et; thence South NG. CF 4 The HE DOLLSON UNE OF 1 ISDISTIC BLOW AND IN COM- HER THE SOL OF A BROSH OGOON - OF A BROSH OG	1 1186 119-
	distance of 90 South, having Westerly alor 89°56'42" We Containing 1. br/www.no: Add-194 soute: N/A DWN.4 80/12 N/A DWN.4 80/1	g a radius on ng the arc of st, a distance 85 Acres of b pawming nume b pawming nume cernificat the average nume cernificat the average nume cernificat the average nume cernificat the average nume the average nume	F said curve a e of 25.47 Fee land more or 05-42 SK EXST P J.M.M. PROJECT #	n arc distance at to the POINT less. 2050042 The second person person person of the second person person compared was compared was person of the second person of the second pers	of 175.34 Fe -OF-BEGINN sheet 4 - UK4, both THENNED both GO DEVIDATION IN MUST PE CHOOSEND D TO: IDIGO DEVELO	et; thence South NG. CF 4 The HE DOLLSON UNE OF 1 ISDISTIC BLOW AND IN COM- HER THE SOL OF A BROSH OGOON - OF A BROSH OG	
	Idistance of 90         South, having         Westerly alor         89*56'42" We         Containing 1.         DRAWING NO: AGE-194         SCALE N/A         DRAWING NO: AGE-194         BCALE N/A         DRAWING NO: AGE-194         BCALE N/A         DRAWING NO: AGE-194         BCALE N/A         DRAWING NO: AGE-194         DRAWING NO: AGE-194         BCALE N/A         DRAWING NO: AGE-194	g a radius on ng the arc of st, a distance 85 Acres of b pawming nume b pawming nume cernificat the average nume cernificat the average nume cernificat the average nume cernificat the average nume the average nume	F said curve a e of 25.47 Fee land more or D6-42 SK EAST P SJM.M. PROJECT # DOM SWOOD AT APPROACHES SUPPORT AT APPROACHES SUPPORT AT APPROACHES SUPPORT AT APPROACHES	n arc distance at to the POINT less. 2050042 The second person person person of the second person person compared was compared was person of the second person of the second pers	of 175.34 Fe -OF-BEGINN SHEET 4 LIMA BOTH FREME BOTH FREME BOTH FREME BOTH FREME D TO: IDIGO DEVELO	et; thence South NG. CF 4 The HE DOLLSON UNE OF 1 ISDISTIC BLOW AND IN COM- HER THE SOL OF A BROSH OGOON - OF A BROSH OG	
	Idistance of 90         South, having         Westerly alor         89*56'42" We         Containing 1.         DRAWING NO: AGE-194         SCALE N/A         DRAWING NO: AGE-194         BCALE N/A         DRAWING NO: AGE-194         BCALE N/A         DRAWING NO: AGE-194         BCALE N/A         DRAWING NO: AGE-194         DRAWING NO: AGE-194         BCALE N/A         DRAWING NO: AGE-194	g a radius on ng the arc of st, a distance 85 Acres of b pawming nume b pawming nume cernificat the average nume cernificat the average nume cernificat the average nume cernificat the average nume the average nume	F said curve a e of 25.47 Fee land more or D6-42 SK EAST P SJM.M. PROJECT # DOM SWOOD AT APPROACHES SUPPORT AT APPROACHES SUPPORT AT APPROACHES SUPPORT AT APPROACHES	n arc distance at to the POINT less. 2050042 100 second 2050042 100 second 100 second 10	of 175.34 Fe -OF-BEGINN SHEET 4 LIMA BOTH FREME BOTH FREME BOTH FREME BOTH FREME D TO: IDIGO DEVELO	et; thence South NG. CF 4 The HE DOLLSON UNE OF 1 ISDISTIC BLOW AND IN COM- HER THE SOL OF A BROSH OGOON - OF A BROSH OG	
	distance of 90 South, having Westerly alor 89°56'42" We Containing 1. DRAWNA NO: ADD-194 SCALE: N/A DWN.4 BCALE: N/A DWN.4 BC	g a radius on ng the arc of st, a distance 85 Acres of b pawming nume b pawming nume cernificat the average nume cernificat the average nume cernificat the average nume cernificat the average nume the average nume	F said curve a e of 25.47 Fee land more or D6-42 SK EAST P SJM.M. PROJECT F IDM LON E PROJECT F STATUTE AN ADVISOR FOR A STATUTE DANIEL D. GARNET FLA. CERL N	n arc distance at to the POINT less. 2050042 100 second 2050042 100 second 100 second 10	of 175.34 Fe -OF-BEGINN sheet 4 1 MA. BOTH PRENARD boths of Decisional Con- man and the Second Second both Second Second D TO: IDIGO DEVELO MULLIAM MOTT! Li INVERSE Second Secon	et; thence South NG. CF 4 The HE DOLLSON UNE OF 1 ISDISTIC BLOW AND IN COM- HER THE SOL OF A BROSH OGOON - OF A BROSH OG	



### QUESTION 2 Exhibit D



JEFF FEASEL, A.C.H.E. PRESIDENT AND CEO

May 13, 2008

Mr. William H. McMunn, President Indigo Development, Inc. P.O. Box 10809 Daytona Beach, FL 32120-0809

Re: Demand to Construct the First Building

i

Dear Bill:

In response to your letter of April 22, 2008, regarding the formal demand letter requiring Halifax Health the begin construction of the first building. I am in receipt of your letter and will be arranging a meeting with you in the next week to review our plans to comply with the covenants of the original Land Purchase Agreement.

Cordially Jef Feasel

President and C.E.O.



PO Box 9718 Daytona Beach, FL 32120 Ti 386.322.4771 F:386.322.4772

halifaxhealth.org

Extimuted Profit Profit Before Taxes 43,226 43,226 22,00,300 410,475 602,370 602,370 632,754 533,274 533,274 211,005 (31,875 24,641,477 Page 1 Extinuation Cash Flow (\*) 41,000 41,705 2331,705 200,500 436,173 631,875 631,875 25,051,726 04:13:56 PM 8-04-08 Usuable 9,003 9,003 15,500 15,500 10,500 114,340 152,426 324,319 152,426 324,319 152,426 254,319 152,426 254,319 152,426 254,319 152,426 254,319 152,426 254,319 152,426 254,319 152,426 254,319 152,426 254,319 152,426 254,319 152,426 254,319 152,426 154,566 154,5666 154,5666 154,5666 154,5666 154,56666 154,56666 Per Acre QUESTION 2 Exhibit E Total 9,603 10,508 57,571 7,571 70,380 91,105 91,105 74,237 74,237 76,582 75,582 75,582 75,582 (144056) 3.02 3.02 4.12 4.12 4.12 4.25 6.42 6.42 6.42 2.14 2.14 2.14 2.14 2.14 2.14 2.13 5.25 6.23 324,85 Apprion. Acres. Total Us. 3.02 4.12 4.12 4.12 5.68 8.08 5.68 8.05 2.14 2.13 4.13 7.38 7.38 652.83 L Mocation Let 2, Pareol A, Boars Den Let 2, Pareol A, Boars Den Jinney Ann Dheo Daytera West Eryo CARI, SiO Stir Parthese Cyde Moria & LPCA/CMB SiO anat comer LPCA/CMB Add Mill Phase II Auto Mal Phase II Auto Mal Phase II ZOUS GOMIENCEN NEPTONI Jan 2003 Mar 2003 Mar 2003 Mar 2003 Ary 2003 Ary 2003 Cost. 2003 ... • . . Various Impact Fee Credits Various Subsurface Interests TOTAL CONTRACTS CLOSED 2003 CONTRACTS CLOSED 2869 Const Harvestrice, Inc. U.O. Property Management, LLC U.O. Property Collery, LLC (Calitation) MEE'A MEE' 

			COMMENCIAL LAND SALES						8-04-08	04:15:00 PM	Page 1	
				Approx. Acres	ş	Per	Per Acro	Per		Estimated Cash	Extimated	
			Location	Total	Usable	Total	Usable	ž	Total	Plow (")	Before Taxos	
	Feb. 2004	10	Mason Commerce Canter	8.11	0.11	04.570	00,675	2.22	763,179	733,657	\$30,235	
¥	# Jun 2004	5	Williereon S/O Mason Commerce Center	11.30	0715	127,250	127,258	3.00	1,420,024	1,204,005	1.309.448	
_	B AV 2004	3	NO LPOA, WO JIWINY ANI Drive	45.20	24.83	14,110	「大学の	80	002,500	625,715	500,505	
	8 5npt 2001	100	SVO PREDMONT	97.6	97.6	101,405	101,466	239	000,506	001,000	201,605	
	8 Oct 20	NO	UPGA Resort Parcel	N2.52	96.16	81,604	64,008	1.40	3.520.200	3,402,535	2.079.914	
	# OUL2004	NO.	Nov.	064.01	401.68	14,579	35,745	CI10	14,359,062	14,228,403	12,547,429	
	B Oct 2004	101	UPGA	0.00	0.60	20,252	の町間	040	17,417	17,267	50,222	
0 glace0	B Dec. 2004	904	CMB north of Lakeside Professional Cir	4.57	413	234,960	260,014	5.67	1,073,856	1,019,311	1,000,367	
	B Dec 200	804	North side LFOA E/O Willamson	4,46	545	200,645	300,046	28	1,420,082	1,415,041	1,415,000	
en o	# Dec.200	904	Daytoea West Phase II	507,245	344.03	10,810	18,786	0.43	6,403,005	6,404,731	5,941,797	
	Dec. 2004	9004	Usianco of Tomoka Neights	35.00	35.00	10,4230	11,429	870	S75,000	106,419	101,906	
									541,302	0071190	263,335	
									200,713	200,713	200,713	
50D 2004				1,758,66	69.54				82/063/028	31,173,478	26(512)92	

MAP BRLAR MAP 2010, 0,000 2011, 0,000 20	RACTS CLOSED 2004	en Combot RV Resort Inc. Udday Hones - Phase II to Beverages	Partners Partners Partners	Holly Development, LLC (Rox ust cost Onione 11.0 (Ontoined)	a import free Credits a impact free Credits a Subourface interests	TOTAL CONTRACTS CLOSED 2
	CONTRAC	Mar-O Bouth-	P C C C C C C C C C C C C C C C C C C C	Steel a	Verfou	TOT
MULTER MU	AN U	- ~ ~ *	000	0 ~ 0	•	
	107106	Caro Caro Caro	= 2 2	o a curo	Martin Martin	

Page 1	Extimated	Beflice Taxes	1.031.223	15,475,081	500,544	605,718	1371,360	5,782,605	588,862	5 045, 944	500.805	4.522.864	201.530	200,000	720,800	1,105,403	1,152,268	535,617	042,12	N Page and	dol/wortre	
00:15:02 PM	Extimated	C) with	1 042.510	15.008.540	172,812	700,009	1,879,700	2 000 000	500,687	1 045 100	612,252	4,522,912	204,705	029,444	20112	1,408,202	1,347,679	100,060	000'164	10000	295 DIK 14	
0-04-08		1004	1 100.040	570,000,82	\$75,000	736,564	1,200,000	2.074.218	012.562	1 500,000	GAD NOT	4 564,652	300,400	620,202	773, 900	1,367,506	1,415,281	637,283	000/101	a fill of	20/1001/00	
	ž	5	1.0	203	0.67	978	8.72	0.60	140	13.005	3.97	100	220	3.54	141	280	12.1	233		l		
	Par Acro	Umable A4 275	24.072	210,467	20, 107	433,265	200,000	414,946	2007 200	FOR FOR	173.054	220.600	163.347	545,508	64,155	113,133	50,817	127,457				
		1014	00000	151.010	8,834	418.514	200,000	228,000	004 MOE	NON MOR	004,002	100.001	795.547	145,508	30,850	113,833	59,817	116,00				
		Usable 100	W.W	80.27	6.00	1.70	200	000	1.444	1	375	10.00	2.30	4.37	\$2.05	¥2.00	23.06	2.00		12.100	2022	
	Approx. Acres	Total	00 10	119.40	10.01	1.76	200	0.00	1.000	1.00	200	24.14	2.30	4.30	26,00	12.00	23,00	101		114.00	311.20	
COMMENCIAL LAND SALES		Location. Toward State Lates Placed	ALC Court Descents	Invested Child and and and and and and and and and an	Bears Den - Laka Placid	Chelle Montie Bhell, BAD CVIS	Conservations Lat 1	Jun Made	Chain Marvis Fluet	ALL COMMAN CARD & L DCA	PART ME 3	Judication 1	Dill FranceMason	Bill Franco-Mason	avoend Preserve	Galeway Commerce Park	Indian Lakes Rid MIMERY Park	Gateway Corren. Park (Across from Daytona Br				
		Fab. 2006	6 Nov 2005 0			May 2005	May 2005			and allow	Ort 2004	Bur 2005	Onc. 2005	Dec. 2005	# Dec. 2005 R	B Doc. 2005	B Dec. 2005	B Dec. 2005				
		CONTRACTS CLOSED 2005	Transmitted Allocation	Memorial Handle Conformer District Hours. Concord	Cardia Sheered	Hardnor Factorial	Charles Data	Automitica Management Samirea (Teary Tardor)	TO Chees & Associates, box, (Court Chees), 10300	The particular in proceedings and product the	watternon than 110 /r & 11101	Recommendation of the second	Post & KLLC	R & B Land Holdman, LLC (Ren Prederick)	Tuscary Woods II (Mercedes)	Thi Supporte Inc. (Non Flaher)	KAM Properties	Aando Deyrona, LLC (Mahashita)	Visious impact Fee Credits	Varioun Subnurtiero Princests	TOTAL CONTRACTS GLOBED 2005	
		~															23,445					
	4Vb	ġ			¥												2					
	,	TALL OF		Chic	1 3	2 2	1 6	5 4	1	curo	5 3	1	5 5	1	Cano	CINC	CTLO	CINC				

	1 miles	Cutimoted I	Address Taxaa	641,745	1 102 204	LADAGAT	1,872,967	347,360	430,875	00/100	14,000	44,922	1,879,868	800'008	80/18	100,000,0	Sec.014	2,304,463	ADUAR A	10,000	TIRLAR	(142,543	8071000	Con Jose	100 000	APR. PAR	10, 167, 495	and an other
	DALOGIN PAR	Control of the local diversion of the local d		ls	1 CALL MAN		1392.477	340.018	1,600,563	1,236,408	M.000	61,000	21062,746	002,014	11,400	CINER	EN. NR	THEFT	414,505	0000	1,082,710	007/000	BCC/DOLT	And And	and	and set	20,246,256	w/w/w
	1000		And A	101 202		1 144,000	1450,480	300,400	1790,000	1,228,400	14,400	00710	2,110,060	007308	1,000	10003	0007,000	eck, sex, s	614,518	CAUNO	1,002,000	1000,000,1	000'000'1	CONTRACTOR		And had	22,800,004	61 mm
		1	1		1	1	1 3	R.	10.0	972			5			3160	\$	528			101	404	3	1				
			- Internal	1111		and and	CALL PROP	0000	NAX, NAM	100,116			190,04			0007/214	214,045	116,005			ta ve	201,020	NOT NOT		211/112		ĺ	
			şi.	1	and a state of the	and and	224, 544	WO.MP	381.168	100,113			292,05			102,480	274,363	82,568			219,408	94,077	HOD,MIT	Total and	000/000			
			-	101	1	1410	-	100	3	11.24		,	00.00	•		8.4	2.14	20.00	1		5	0.04	946		1410		10.04	200
			Appres Apres	1 14				8	5	128		,	01.00		,	8.8	2.14	00'00		,	485	69°(1)	1.45	5 :	141		043.04	LIN
2806 GOWTER REPORT	COMMENCIAL LAND SALES			Location, Sector Sector Sector			E				Billinged Stee Haddonds Caulty										Ī	106 Mason Commune Park		200 Various Fotuntion Silver				
						10.00		and the second	Note that	Total and	A44-1014	144	Tank 2002	fea No	Fee 200	Con 2008	Coli. 1908	Nue, 200	Mw. 2008	Mar. 200	Num 2006	Cer Mil	Cer. 3005	Dec. 200	CMC 1000			
							a financial and	44								,						۰ ۶						
					Circle Press Outsery (Plantick Processing Processing)	Dic. Yang Tsuthitikeny Verenophy Co.	Townshings of Tassiany Mission (Monanois Prosess, Ph.)	They Pathon, A Pathon Pagement Connection	Participation Provide Annual		1 and Participation		Process & Monthly Bishow, Public Local		Understy County	Custor Projet Dashora, U.M. Millio Colline)		City of California france (C)		Viplandia Constity		Building Exchange Company (Jee Plater)	Chapteria Survival LLP	Veducity County		Varieurs lespired Pass Coultin	Variate Scheartisce Henrish	TOTAL CONTRACTS CLOSED 2846
				-		-					• ;	1	1		1	-		-	2	10	77	23,65	23445	2,4	14	~	*	
																۰,							2					
			1	Ś.	-		•	• •	•																			

NAR 404/1014 MILVART COMMERCIAL LIAND BAUES COMMERCIAL LIAND BAUES	-	Appenia: Arres Par Arres Par Camb	Tetal Chattle Seft. Tet	242,215 249,215 8.02 255,000	7.17 13,063 100,007 2.45	Contract of a co	2010 100 100 100 100 100 100 100 100 100	101 2.00 More 1000 More 100	4.06 4.06 74,000 74,000 74,000 1,403	000'000 98'Y 000'001 000'004 00'Y 00'Y	6.37 6.37 326,740 336,740 7,60 UH03,060	NU 1256 1256 202,000 203,000 40.00 408 305410 3050,410	25,000 12,14 135,260 236,560 5,50 2,560,500 2,660,20	0.70 6.26 STATE 270,002 0.54 2,000,770	34740 138.77 Main 22.546 0.51 2.677.795	12 00 12 00 10 000 00 000 00 00 00 00 00 00 00 0		100 YOO 30 200 100 100 100 100 100 100 100 100 10
			Location	Fain Day Visignona	SUD Parent EO CMB	and the second s	summittee of the second s	Deptone West industrial Park	Conditions Witten Inclusionial Plank	DW Conner UPOA Black Away Awa	Intentiale Converselle Park Link 2 & 3	-		Industrials Commercia Park Lots 4.4.5				
				2000 MR	a Nue Stor B		MMR. 2001	# May 2000	# Jan 2007	\$ AK 2007	5mp. 2007	# Nov. 2007 R.		Duct 2007				

(All and a second secon	
Control And Control And Control And Control And Control And Control And	
2,844 2,514 2,5145 2,31	
20 - NOTOPNEDS	
 Relation of the second	

QUESTION 9 Exhibit F

NCTUAL	2002	2,609,914	00700	300,113	2,000,566	163,631		225,540	1,524,372	1,705,240	(124,090)	1,405,574	(067,096)	928,135	28,178	\$10,319	1,364,232	(916'200)	(\$22,606)	485,813	100,004	159,000	179,440	1,227,966	(1.740,791)	(1,004,500)	10,753	A 7140	00070	\$20,000	87%	
NCTUM	2002	2,674,472	00,013	Z72,111	3,002,495	687,948	(450,352)	237,505	1,572,363	1,079,417	(11,086)	1,500,511	(547,500)	966,002	13,770	\$72,772	1,206,308	(200,506)	(\$04,254)	473,276	402,333	100,500	129,401	1,173,608	(1,417,880)	(017,706)	109.02	0.000	0,000	240'MC	eow.	NIN
ACTUAL	2002	2,404,307	50,0805	279,830	2,735,022	000,415	(101,131)	235,287	1,405,701	1,047,050	(108,502)	1,379,005	1010,1140	837,435	13,409	850,904	1,164,063	(313,750)	(462,261)	421,002	100,500	160,629	122,247	810,458	(1,292,600)	(806,250)	one es	a 474	0,100	1017001	60N	202
ACTUM	5004	2,258,003	1967,50	110,721	2,504,445	000,040	4416,2135	226.035	1,407,929	1,582,547	(246,716)	1,400,035	(454,625)	\$17,407	17,064	906,001	1,110,225	(184,164)	(430,950)	414,400	100,500	159,600	87,500	768,129	(1,199,000)	(736,540)	101 10	1 4 4 4	0,111	907/Rt	1440	N/N
NCTUAL	2002	2,105,003	38/396	169,276	2,373,936	644,552	(414,8520)	102,022	1,361,670	1,520,232	(278,673)	1157 102"1	(400,001)	660,500	6724	874,305	1,070,480	(206,145)	(810,084)	410,263	106,500	159,000	25,183	701,545	(1,185,304)	(726,086)	80.00	A ANY	0,497	077 102	24%	ALC: NO
ACTUM.	2002	2,104,405	44,509	182,316	2,331,320	579,305	CMM.0001	142,725	1,431,975	1,530,279	(136,200)	1,250,907	[442,430]	857,475	15,997	873,472	1,007,968	(104,516)	(027,253)	002,003	70,004	103.276	40,019	631,122	(1,263,847)	(176,416)	17107	1111	0440	134 CC	67%	ALK.
ACTUM.	2001	2,550,002	48,015	147,407	2,377,000	005,500	(410.615)	164,995	1,332,048	1,711,038	(101,151)	1,009,542	(440,80'0)	63002	13,200	641,945	000'005	(229/1452)	(762.013)	402,921	63,000	90,000	11,125	506,045	(4000000001)	01120	20.475	a stat	a,102	\$2271	66%	1111

## LPGA INTERNATIONAL STAFFING SUMMARY October 2008

Pro Shop	
9	Full Time
9	Pull Time
Outside Services	
5	Full Time
12	Part Time
2	On-Call
<u>.</u>	OII OIII
Snack Bar/Bev Cart	
5	Full Time
2	Part Time
1	On-Call
G 1016 1	-
Golf Main	
28	Full Time
2	Part Time
1	On-Call
Clubhouse	
6	Full Time
Kitchen	
6	Full Time
2	Part Time
1	On-Call
Restaurant & Bar	
8	Full Time
2	Part Time
4	On-Call
Banquet On-Call	
4	

QUESTION 9 Exhibit G-1

## STATEMENT HISTORY REPORT

## QUESTION 9 Exhibit G-2

.

Lpga International October 13, 2008 (16:04)

Date	Reference				Payment	Amount	Service	Taxes	Total
		HOSPITABLESUNNIN		07/01/2003 (ME	MBERS):				0.00
07/19/2003	676090	8EV				1.57	2.55	0.10	4.22
07/19/2003	676090	BAR	BAR			14.40	0.00	0.98	15.38
				TOTAL:	0.00	15.97	2.55	1.08	19.60 0.00
			IG BALANCE	07/01/2003 (GO			60+ Day '	90+ Day	Total Due
			Win2Unspent	Current	Last Mo	30+ Day	0.00	0.00	19.60
-		0.00	0.00	19.60	0.00	0,00	0.00	0.00	10.00
MEMBER: 9112 F	BUENA VISTA	HOSPITABEGIGING	<b>MPBALANCE</b>	08/01/2003 (ME	MBERS):		÷ 1		19.60
08/01/2003	682490	SNB	SNACKBAR			9:42	0.00	0.61	10.03
				TOTAL:	0.00	9.42	0.00	0.61	10.03
			IG BALANCE	08/01/2003 (GC					0.00
			/in2Unspent	Current	Last Mo	30+ Day	60+ Day	90+ Day	Total Due
		0.00	0.00	10.03	19.60	0.00	0.00	0.00	29,63
MEMBER: 9112 6	BUENA VISTA	HOSPITABEGIGRD	ADPBALANCE	09/01/2003 (ME	MBERS):				29.63
08/31/2003	Misc	MSC	MISCELLANEO	JUS		-29.63	0.00	0.00	- 29.63
09/05/2003	699290	LUN	LUNCH			-23.04	4.45	1.57	29.06
09/05/2003	699290	BEV	BEVERAGE			4.71	0.00	0.32	5.03
09/11/2003	2990	PY1	PAYMENT		-19.60				-19.60
				TOTAL:	-19.60	-1.88	4.45	1.89	-15.14
		BEGINNIN	IG BALANCE	09/01/2003 (GC	LF PACKÁG	ES):			0.00
		Min1Unspent M	/In2Unspent	Current	Last Mo	30+ Day	60+ Day	90+ Day	Total Due
		0.00	0.00	34.09	10.03	19.60	0.00	0.00	14.49
MEMBER: 9112	UENA VISTA I	HOSPITABLEGIGRID	PBALANCE	12/01/2003 (ME	MBERS):				0.00
12/16/2003	750100	LUN	LUNCH			1.75	22.94	0.12	24.81
12/16/2003	750100	LUN	LUNCH			13.40	3.25	0.90	17.55
12/16/2003	750100	BAR	BAR			8.09	0.00	0.55	. 8.64
12/16/2003	750100	BAR	BAR			1.06	0.00	0.07	1.13
12/16/2003	2110570	MIS	MISCELLANEC	US GOLF		28.17	0.00	1.83	30.00
				TOTAL:	0.00	52.47	26.19	3.47	82.13
		BEGINNIN	IG BALANCE	12/01/2003 (GO		,			0.00
		Min1Unspent M	/lin2Unspent	Current	Last Mo	30+ Day	60+ Day	90+ Day	Total Due
		0.00	0.00		0.00	0.00	0.00	0.00	82.13
				82.13	0.00				
MEMBED: 0442 B	UENA VISTA I		TORAL ANCE						82.13
MEMBER: 9112 B	BUENA VISTA H	HOSPITABECISNI		01/01/2004 (ME	MBERS):	ESI:			82.13
MEMBER: 9112 B	BUENA VISTA H	HOSPITABECISINE BEGINNIN	G BALANCE	01/01/2004 (ME 01/01/2004 (GO	MBERS): LF PACKAG		60+ Day	90+ Day	
MEMBER: 9112 E	BUENA VISTA H	HOSPITABECISINE BEGINNIN		01/01/2004 (ME	MBERS):	ES): 30+ Day 0.00	60+ Day 0,00	90+ Day 0.00	0.00
		HOSPITABERUSINE BEGINNIN Min1Unspent M 0.00	IG BALANCE Ain2Unspent 0.00	01/01/2004 (ME 01/01/2004 (GO Current 0.00	MBERS): LF PACKAG Last Mo 82.13	30+ Day		+	0.00 Total Due 82.13
MEMBER: 9112 B	BUENA VISTA I	HOSPITABLEGISIND BEGINNIN Min1Unspent M 0.00 HOSPITABLEGISIND	IG BALANCE Angunspent 0.00	01/01/2004 (ME 01/01/2004 (GO Current	MBERS): LF PACKAG Last Mo 82.13	30+ Day 0.00	0.00	0.00	0.00 Total Due 82.13 0.00
MEMBER: 9112 E 03/19/2004	BUENA VISTA 1 2249180	HOSPITABLEGISIND BEGINNIN Min1Unspent M 0.00 HOSPITABLEGISIND CRT	IG BALANCE Min2Unspent 0.00 MEPBALANCE CART FEES	01/01/2004 (ME 01/01/2004 (GO Current 0.00	MBERS): LF PACKAG Last Mo 82.13	30+ Day 0.00 22.54	0.00	0.00	0.00 Total Due
MEMBER: 9112 E 03/19/2004	BUENA VISTA I	HOSPITABLEGISIND BEGINNIN Min1Unspent M 0.00 HOSPITABLEGISIND	IG BALANCE Angunspent 0.00	01/01/2004 (ME 01/01/2004 (GO Current 0.00 03/01/2004 (ME	MBERS): LF PACKAG Last Mo 82.13 MBERS):	30+ Day 0.00 22.54 19.75	0.00 0.00 3.50	0.00 1.47 1.28	0.00 Total Due 82.13 0.00 24.01
MEMBER: 9112 E 03/19/2004	BUENA VISTA 1 2249180	Hospitabergisinda Beginnin Min1Unspont M 0.00 Hospitabergiginda CRT SNB	IG BALANCE In2Unspent 0.00 IMPBALANCE CART FEES SNACKBAR	01/01/2004 (ME 01/01/2004 (GO Current 0.00 03/01/2004 (ME TOTAL:	MBERS): LF PACKAG Last Mo 82,13 MBERS): 0.00	30+ Day 0.00 22.54 19.75 42.29	0.00	0.00	0.00 Total Due 82.13 0.00 24.01 24.53
MEMBER: 9112 E 03/19/2004	BUENA VISTA 1 2249180	HOSPITA BERGINNED BEGINNIN Min1Unspont M 0.00 HOSPITA BERGINGRED CRT SNB BEGINNIN	IG BALANCE In2Unspent 0.00 IMPBALANCE CART FEES SNACKBAR G BALANCE	01/01/2004 (ME 01/01/2004 (GO Current 0.00 03/01/2004 (ME TOTAL: 03/01/2004 (GO	MBERS): LF PACKAG Last Mo 82.13 MBERS): 0.00 LF PACKAG	30+ Day 0.00 22.54 19.75 42.29 ES):	0.00 0.00 3.50 3.50	0.00 1.47 1.28	0.00 Total Due 82.13 0.00 24.01 24.53 48.54
MEMBER: 9112 E 03/19/2004	BUENA VISTA 1 2249180	HOSPITA BERGINNED BEGINNIN Min1Unspont M 0.00 HOSPITA BERGINGRED CRT SNB BEGINNIN	IG BALANCE In2Unspent 0.00 IMPBALANCE CART FEES SNACKBAR	01/01/2004 (ME 01/01/2004 (GO Current 0.00 03/01/2004 (ME TOTAL:	MBERS): LF PACKAG Last Mo 82,13 MBERS): 0.00	30+ Day 0.00 22.54 19.75 42.29	0.00 0.00 3.50	0.00 1.47 1.28 2.75	0.00 Total Due 82.13 0.00 24.01 24.53 48.54 0.00
MEMBER: 9112 B 03/19/2004 03/19/2004	BUENA VISTA I 2249180 803160	HOSPITA BEGINNEN BEGINNEN Min1Unspont M 0.00 HOSPITA BEGINNEN CRT SNB BEGINNEN Min1Unspont M 0.00	IG BALANCE IIn2Unspent 0.00 IIIn2Unspent 0.00 IIIn2Unspent G BALANCE IIIn2Unspent 0.00	01/01/2004 (ME 01/01/2004 (GO Current 0.00 03/01/2004 (ME TOTAL: 03/01/2004 (GO Current 48.54	MBERS): LEF PACKAGE Last Mo 82.13 MBERS): 0.00 LF PACKAGE Last Mo 0.00	30+ Day 0.00 22.54 19.75 42.29 ES): 30+ Day	0.00 0.00 3.50 3.50 60+ Day	0.00 1.47 1.28 2.75 90+ Day	0.00 Total Due 82.13 0.00 24.01 24.53 48.54 0.00 Total Due 48.54
MEMBER: 9112 B 03/19/2004 03/19/2004 MEMBER: 9112 B	BUENA VISTA H 2249180 803160 BUENA VISTA H	HOSPITABEGISIND BEGINNIN MintUnspont M 0.00 HOSPITABEGIGIRID CRT SNB BEGINNIN MintUnspont M 0.00 HOSPITABEGISIRIN	IG BALANCE IIn2Unspent 0.00 IIIn2Unspent CART FEES SNACKBAR G BALANCE IIIn2Unspent 0.00 IIIIn2Unspent 0.00	01/01/2004 (ME 01/01/2004 (GO Current 0.00 03/01/2004 (ME TOTAL: 03/01/2004 (GO Current	MBERS): LEF PACKAGE Last Mo 82.13 MBERS): 0.00 LF PACKAGE Last Mo 0.00	30+ Day 0.00 22.54 19.75 42.29 ES): 30+ Day 0.00	0.00 3.50 3.50 60+ Day 0.00	0.00 1.47 1.28 2.75 90+ Day 0.00	0.00 Total Due 82.13 0.00 24.01 24.53 48.54 0.00 Total Due 48.54
MEMBER: 9112 E 03/19/2004 03/19/2004 MEMBER: 9112 B 05/28/2004	BUENA VISTA I 2249180 803180 BUENA VISTA I 842560	HOSPITA BERGINNED BEGINNEN Min1Unspont M 0.00 HOSPITA BERGINNEN BEGINNEN Min1Unspont M 0.00 HOSPITA BERGINEN	IG BALANCE IIn2Unspent 0.00 IIIPBALANCE CART FEES SNACKBAR G BALANCE IIIn2Unspent 0.00 IIIPBALANCE SNACKBAR	01/01/2004 (ME 01/01/2004 (GO Current 0.00 03/01/2004 (ME TOTAL: 03/01/2004 (GO Current 48.54	MBERS): LEF PACKAGE Last Mo 82.13 MBERS): 0.00 LF PACKAGE Last Mo 0.00	30+ Day 0.00 22.54 19.75 42.29 ES): 30+ Day 0.00 12.22	0.00 3.50 3.50 60* Day 0.00	0.00 1.47 1.28 2.75 90+ Day 0.00 0.79	0.00 Total Due 82.13 0.00 24.01 24.53 48.54 0.00 Total Due 48.54 0.00 14.96
MEMBER: 9112 E 03/19/2004 03/19/2004 MEMBER: 9112 B 05/28/2004 05/28/2004	BUENA VISTA H 2249180 803160 BUENA VISTA H	HOSPITA BERGINNED BEGINNEN Min1Unspont M 0.00 HOSPITA BERGINNEN BEGINNEN Min1Unspont M 0.00 HOSPITA BERGINEN	IG BALANCE IIn2Unspent 0.00 IIIn2Unspent CART FEES SNACKBAR G BALANCE IIIn2Unspent 0.00 IIIIn2Unspent 0.00	01/01/2004 (ME 01/01/2004 (GO Current 0.00 03/01/2004 (ME TOTAL: 03/01/2004 (GO Current 48.54 05/01/2004 (ME	MBERS): LF PACKAG Last Mo 82,13 MBERS): 0.00 LF PACKAG Last Mo 0.00 MBERS):	30+ Day 0.00 22.54 19.75 42.29 ES): 30+ Day 0.00 12.22 8.10	0,00 0.00 3.50 3.50 60+ Day 0.00 1.95 1.35	0.00 1.47 1.28 2.75 90+ Day 0.00 0.79 0.55	0.00 Total Due 82.13 0.00 24.01 24.53 48.54 0.00 Total Due 48.54 0.00 14.96 10.00
MEMBER: 9112 E 03/19/2004 03/19/2004 MEMBER: 9112 B 05/28/2004	BUENA VISTA I 2249180 803180 BUENA VISTA I 842560	HOSPITA BEGINNIN BEGINNIN Min1Unspont M 0.00 HOSPITA BEGINNIN Min1Unspont M 0.00 HOSPITA BEGINNIN SNB BAR	IG BALANCE In2Unspent 0.00 IGPBALANCE CART FEES SNACKBAR IG BALANCE In2Unspent 0.00 IGPBALANCE SNACKBAR BAR	01/01/2004 (ME 01/01/2004 (GO Current 0.00 03/01/2004 (ME TOTAL: 03/01/2004 (GO Current 48.54 05/01/2004 (ME TOTAL:	MBERS): LIF PACKAG Last Mo 82.13 MBERS): 0.00 LIF PACKAG Last Mo 0.00 MBERS): 0.00	30+ Day 0.00 22.54 19.75 42.29 ES): 30+ Day 0.00 12.22 8,10 20.32	0.00 3.50 3.50 60* Day 0.00	0.00 1.47 1.28 2.75 90+ Day 0.00 0.79	0.00 Total Due 82.13 0.00 24.01 24.53 48.54 0.00 Total Due 48.54 0.00 14.96 10.00
MEMBER: 9112 E 03/19/2004 03/19/2004 MEMBER: 9112 B 05/28/2004 05/28/2004	BUENA VISTA I 2249180 803180 BUENA VISTA I 842560	HOSPITA BEGINNIN BEGINNIN Min1Unspont M 0.00 HOSPITA BEGINNIN Min1Unspont M 0.00 HOSPITA BEGINNIN SNB BAR BEGINNIN	IG BALANCE IIn2Unspent 0.00 IIIPBALANCE CART FEES SNACKBAR G BALANCE IIIn2Unspent 0.00 IIIPBALANCE SNACKBAR BAR G BALANCE	01/01/2004 (ME 01/01/2004 (GO Current 0.00 03/01/2004 (ME TOTAL: 03/01/2004 (GO Current 48.54 05/01/2004 (ME TOTAL: 05/01/2004 (GO	MBERS): LF PACKAG Last Mo 82.13 MBERS): 0.00 LF PACKAG Last Mo 0.00 MBERS): 0.00 LF PACKAG	30+ Day 0.00 22.54 19.75 42.29 ES): 30+ Day 0.00 12.22 8.10 20.32 ES):	0.00 3.50 3.50 60+ Day 0.00 1.95 1.35 3.30	0.00 1.47 1.28 2.75 90+ Day 0.00 0.79 0.55	0.00 Total Due 82.13 0.00 24.01 24.53 48.54 0.00 Total Due 48.54 0.00 14.96 10.00 24.96
MEMBER: 9112 E 03/19/2004 03/19/2004 MEMBER: 9112 B 05/28/2004 05/28/2004	BUENA VISTA I 2249180 803180 BUENA VISTA I 842560	HOSPITA BEGINNIN BEGINNIN Min1Unspont M 0.00 HOSPITA BEGINNIN Min1Unspont M 0.00 HOSPITA BEGINNIN SNB BAR BEGINNIN	IG BALANCE In2Unspent 0.00 IGPBALANCE CART FEES SNACKBAR IG BALANCE In2Unspent 0.00 IGPBALANCE SNACKBAR BAR	01/01/2004 (ME 01/01/2004 (GO Current 0.00 03/01/2004 (ME TOTAL: 03/01/2004 (GO Current 48.54 05/01/2004 (ME TOTAL:	MBERS): LIF PACKAG Last Mo 82.13 MBERS): 0.00 LIF PACKAG Last Mo 0.00 MBERS): 0.00	30+ Day 0.00 22.54 19.75 42.29 ES): 30+ Day 0.00 12.22 8,10 20.32	0,00 0.00 3.50 3.50 60+ Day 0.00 1.95 1.35	0.00 1.47 1.28 2.75 90+ Day 0.00 0.79 0.55 1.34	0.00 Total Due 82.13 0.00 24.01 24.53 48.54 0.00 Total Due 48.54 0.00 14.96 10.00 24.96 0.00

## STATEMENT HISTORY REPORT

### Lpga International October 13, 2008 (16:04)

	Date	Reference	code		1	Payment	Amount	Service	Taxes	Total
			LOCOLTADERICE	ADDALANCE	05/01/2005 (ME)	ABERS):				0.00
	MEMBER: 9112 BUE		NED	MERCHANDISE	0010 H2000 (HL2	indervoji.	85.00	0.00	5.53	90.53
	05/04/2005	2805010	MILIN	MERGINARIOS	TOTAL:	0.00	85.00	0.00	5,53	90.53
			REGINNIN	IG BALANCE	05/01/2005 (GOL		S):			0.00
				/tin2Unspont	Current	Last Mo	30+ Day	60+ Day	90+ Day	Total Due
				0.00	90.53	0.00	0.00	0.00	0.00	90.53
	MEMBER: 9112 BUE	NA VISTA	HOSPITABESISIRD	<b>EPBALANCE</b>	07/01/2007 (ME	MBERS):				0.00
	07/05/2007	445820		LUNCH			28.85	3.87	1.83	32.55
	07/05/2007	445820	BEV	BEVERAGE			1.80	0.72	0.11	2.63
					TOTAL:	0.00	28.65	4.59	1.94	35.18
			BEGINNIN	IG BALANCE	07/01/2007 (GOI	LF PACKAGE				0.00
			Min1Unspent M	/In2Unspent	Current	Last Mo	30+ Day	60+ Day	90+ Day	Total Due
			0.00	0.00	35.18	0.00	0.00	0.00	0.00	35.18
										.: 0:00
	MEMBER: 9112 BUE	NA VISTA			02/01/2008 (ME)	MBERS):		0.00	1.13	18.50
	02/07/2008	844400	SNB	SNACKBAR			17.37	0.00	1.13	18.50
					TOTAL:	0.00	17.37	0.00	1.15	0.00
				IG BALANCE	02/01/2008 (GO		:5): 30+ Day	60+ Day	90+ Day	Total Due
				/In2Unspent	Current	Last Mo 0.00	0.00	0.00	0.00	18.50
			0.00	0.00	18.50	0.00	0.00	0.00	0.00	
					05/01/2008 (ME	UDEDC).				0.00
	MEMBER: 9112 BUE				05/01/2008 (ME)	MDERO):	24.42	4,42	1.65	30.49
	05/15/2008	769660		LUNCH			3.60	0.58	0.24	4.42
•	05/15/2008	769660	BEV	BEVERAGE	TOTAL:	0.00	28.02	5.00	1.89	34.91
			RECININ	IG BALANCE	05/01/2008 (GO					0.00
-				Vin2Unspent	Current	Last Mo	30+ Day	60+ Day	90+ Day	Total Due
·			0.00	0.00	34.91	0.00	0.00	0.00	0.00	34.91
÷			0.00	0.00	•					
÷	MEMBER: 9112 BUE	NA VISTA	HOSPITABESISE	<b>MPBALANCE</b>	06/01/2008 (ME	MBERS):				34.91
:	05/31/2008	Misc		MISCELLANEOU			-34.91	0.00	0.00	-34.91
	08/12/2008	79662	FB	FOOD AND BEV			17.00	3.00	1.16	21.16
	06/26/2008	810460	LUN	LUNCH			21.50	3.23	1.67	26.40
	06/26/2008	810460	BEV	BEVERAGE			1.80	0.27	0.14	2.21
	06/30/2008	815640	SNB	SNACKBAR			8.45	0.00	0.57	- 9.02
					TOTAL:	0.00	13.84	6.50	3.54	23.88
			BEGINNIN	IG BALANCE	06/01/2008 (GO	LF PACKAGI				0.00
			Min1Unspent	Min2Unspent	Current	Last Mo	30+ Day	60+ Day	90+ Day	Total Due 58.79
			0.00	0.00	58.79	34.91	0.00	0.00	0.00	58.79
						upenes				58.79
	MEMBER: 9112 BUE				07/01/2008 (ME	MBERS):	-58.79	0.00	0.00	-58.79
	06/30/2008	Misc		MISCELLANEOU	15		-58.79	0.00	0.86	13.53
	07/02/2008	817570	SNB				12.67	0.00	0.68	10.83
	07/11/2008	82931	SB	SNACK BAR			17.90	3.22	1.42	22.54
	07/14/2008	832940	LUN				3.77	0.68	0.30	4.75
	07/14/2008	832940	BEV				20.20	3.03	1.56	24.79
	07/15/2008	834100 834100	BEV				1.75	0.28	0.14	2.15
1	07/15/2008	834100		LUNCH			26.22	3.93	2.03	32.18
	07/17/2008 07/24/2008	843410	SNB				15.22	0.00	1.03	16.25
	07/28/2008	847040	SNB				8.45	0.00	0.57	9.02
,	07/29/2008	848130		LUNCH			29.78	5.36	2.37	37.51
i.	07/31/2008	849860		SNACKBAR			6.11	0.00	0.40	6.51
					TOTAL:	0.00	93.43	16.48	11.36	121.27
					Page 2					
÷										

. .

.

## STATEMENT HISTORY REPORT

;

:

i

### Lpga International October 13, 2008 (16:04)

Date	Reference		2 IING BALANCE	07/01/2008 (GC	Payment	Amount ES):	Service	Taxes	Total 0.00
		Min1Unspent	Min2Unspent	Current	Last Mo	30+ Day	60+ Day	90+ Day	Total Due
		0.00	0.00	180.06	58,79	0.00	0.00	0.00	180.06
MEMBER: 911	BUENA VISTA H	OSPITABEGISE	IMPBALANCE	08/01/2008 (ME	MBERS):				180.06
07/31/2008	Miso		C MISCELLANEO	US		-180.08	0.00	0.00	-180.06
08/04/2008	853560		N CUNCH			26.85	4.84	2.14	33.83
08/04/2008	853560	BE				2.03	0.36	0.16	2.55
08/12/2008	862010	SN	8 SNACKBAR			5.07	0.00	0.35	5.42
08/14/2008	864170	LUI	N LUNCH			33.84	5.08	2.62	41.54
08/14/2008	864170	BE	V BEVERAGE			1.75	0.26	0.14	2.15
,				TOTAL:	0.00	-110.52	10.54	5.41	-94.57
		BEGINN	ING BALANCE	08/01/2008 (GC	LF PACKAG	ES):			0.00
		Min1Unspent	Min2Unspent	Current	Last Mo	30+ Day	60+ Day	90+ Day	Total Due
		0.00	0.00	85,49	180.08	0.00	0.00	0.00	85.49
MENDED- 011	BUEKA VISTA H	OSPITAPERNIAN	INSPEALANCE -	09/01/2008 (ME	MBERS):		1.1		85.49
08/31/2008	Misc		C MISCELLANEO			-85.49	0.00	0.00	-85,49
09/04/2008	87837	SB				20.65	4.40	1.34	26.39
09/10/2008	882380	SN				2.82	0.00	0.18	3.00
09/17/2008	887580	SN				11.83	0.00	0.76	12.59
. 00/11/2000	007000	014	o ore or or or or	TOTAL:	0.00	-50.19	4.40	2.28	-43.51
		REGINN	ING BALANCE	09/01/2008 (GC	E PACKAG	ES):			0.00
		Min1Unspont	Min2Unspent	Current	Last Mo	30+ Day	60+ Day	90+ Day	Total Due
		0.00	0.00	41,98	85.49	0.00	0.00	0.00	41.98

Page 3

### WILLIAM H. MCMUNN 3 S. RAVENSFIELD LANE ORMOND BEACH FL 32174

### QUESTION 11 Exhibit H

October 15, 2008

### TO MEMBERS OF THE CONSOLIDATED-TOMOKA BOARD OF DIRECTORS:

JOHN C. ADAMS, JR. WILLIAM H. DAVISON GERALD L. DEGOOD · JAMES E. GARDNER JOHN C. MYERS, III WILLIAM L. OLIVARI WILLIAM J. VOGES

### Gentlemen:

This letter is in response to Mr. Winters' August 29, 2008 letter (Question #11), which questions my notification to the Board of loans received by me and members of my family from SunTrust Bank ("SunTrust"). The Board was not notified of any loans that I or any of my family members received from SunTrust. The Company has no policy prohibiting directors and employees from doing business with companies that purchase Company land or have an ongoing relationship with the Company. A conflict of interest occurs when an individual's private interest interferes in any material way with the interests of the Company as a whole; such a conflict would arise if the loans were not an arm's length transaction at market terms and conditions, or if special consideration was given that is not available to others that resulted in personal gain to me or my immediate family members.

All of the personal loans referred to in Mr. Winters' letter are recorded in the Public Records of Volusia County. All loans were all made at then market rates and terms, and therefore did not require disclosure to the Board. My personal loan is a variable rate revolving line of credit secured by my personal residence. I have several adult children, some of whom purchased homes for their personal residences. Each individually applied and qualified for their respective loans based on their individual work and credit history. Their loans were also made at the market rates and terms existing at the time of their closing.

I am a member of the local SunTrust Advisory Board, which is made up exclusively of local clients of the Bank. Senior executives of two other public companies headquartered in Daytona Beach--International Speedway Corp. and Brown & Brown Insurance--are also members. The Advisory Board has no official duties other than to provide the bank with their best business input. Board members in return receive valuable demographic and financial information on the condition of the local economy compared to the Florida Letter to Board of Directors October 15, 2008 Page -2-

and Southeastern US markets. Members share their opinions on various local and national business issues. Members of the Advisory Board receive a meeting fee.

I did not seek this Advisory Board position, but was invited to fill a vacancy on the Bank's Advisory Board by its members. The invitation to join the Board was discussed with then Chairman of the Board, Bob D. Allen, to determine if this would cause a conflict of interest. It was agreed that Mr. Allen would disclose this to the Board. To avoid any conflict of interest, it was also agreed that I would resign from the Advisory Board if the Company decided to change banking relationships. The facts support that service on the Advisory Board did not deter the Company from enforcing its contractual buy-back rights when SunTrust failed to commence construction as required by the contract.

I will be glad to answer any questions you may have concerning the loans or the Advisory Board position.

Sincerely l William H. McMunn

QUESTION 14 Exhibit I

	OTHER		1		-	
WEB MAP AND SIGN #	SIGNS NOT	1.0CATION	USE	ACRES	PRICE PER SQ. FT.	COMMENTS
	3	Southeast corner of existing building, Daytons Reach	Pro-permitted building site	5		Lot 3 up to 48,000 aq 3,-53,454,800 and L up to 72,000 aq 3,-63,833,280 availabil
4		Williamson Rhvd., Daysona Baash	Office	. 50	\$14.00 and up	
5		Old Delland Rood, Deptone Beach	Industrial	50	\$4.00 and up	
7		West of 95 north of LPCA almost to 53.40, Volusia County	Residential/commercial	7000		ecreage is currently not available
8		East side of Clyde Morris south of Havd, DeptonalOrmond Roach	Professional office site	5	59.00	
9		East side of Clyde Mont's screes from Abordeen, Daytona/Ormond Beach	Professional office site	31	\$9.00	
		Southeast corner of Clyde Morris & Rifle Range Road, Daytone Beach	Professional office alte	20	\$12.00	
13		Indian Laka Roed, Daytona Reach	Industrial	_ 5e	\$4.25	
13		Northeast corner Indian Lake Road/Old DcL and Rnad, Daytowa Betch	Indestrial	18		Sale Pending
15-88		East side of Clyde Morris 809 south of the LPGA, Daysona Beach	Commercial development site	22.5	\$18.00	
22			Commercial and adversary and	46.3	218.00	
	26	West sids of Clyde Morris 1,000' north of LPCA, Daytona Brach	Professional office site	3	\$12.50	
28	-	East side of Williamson just south of AHTPA, Daytons Beach	Professional office site	3	\$8.50	Locand notil of APCO
30A-8		North of the Northwest corner Tiger Boy & Indian Lake Road, DO	Industrial	5a	\$3.50-up	Contract of the Contract of th
31		North side of Old DeLand Rased, Daytons, Beach	Industrial	1000	\$4.00 and up	
32		East side of I-95 just south of power lines, Daytona Beach	Industrial park site	1.50	\$12.00 and up	
33		North side of Hand Ave., 307 east of Williamson, Daytona Beach	Commercial/big bex aits	12		SALE PENDINO
34		East side of 1-95 south of ATC, Daptava Beach	Mixed upp	veries	\$12.00	125 serro-can be subdivided
33		Clyde Morrie north of Pentress Court, Daytons Reach	Professional office site	4.5	\$8.00	No utilities to this sits as of now
36		Northeast corner LPGA and 1495, Depayee Beach	Hotel site	8	\$25.00	
38		1-91 south of LPCIA, Daytons Beach	Caleway Commerce Center	varies	\$12.00 and up	
39		Indian Lake Road/End of Olson, Daytona Smach	Industrial Park Site	1000	\$3.00 and up	
40		West side of Clyde Morris north of Shell station, Daytona Beach	Productional office site		612.65	Pittridian Bank 2 Acres - 2 acres Sale Per
41		South tide of LPGA west of Salvation Army, Daytona Reach	Professional office site Industrial	7.29	\$12,50	- 3 Arrs Renaining
43		Southeast corner 1-95 and LPGA faces rang, Daytona Breach	Office park site	150	\$12.00 and up	
45		West side of Williamson north of ATC, Deptona Beach	Industrial office	100	SECC and up	ean be subdivided
48		West side of Williamson south of Mason, Daytona Baach	Owarway Commerce Centur	11	20.51 600 02	Building for Lease, Call for Details
	40	East side of Indian Lake Road, Daytona Beach	Indestrial	18		Sale Pending
51		North side of LPGA west of envol. Deptone Beach	Professional office site	27	\$12.50	part reading
55		North side of LPOA in front of Grand Proserve, Daytons Reach	Professional office site	3	\$13.50	
54		North side of LPCA west of 7-11, Daytona Beach	Pankity style restaurant.	54	\$18.50	
55		West side of 1-95 south of the power lines, Dayswas Reach	<b>Light industrial/mixed use</b>	varies	\$12.00	5 potential lots 2.5-17.84 acres
						Let 3 up to 48,000 stj.ft,-53,454,500 and 1
57		Southeast somer of existing building, Daytons Reach	Pre-permitted building eite			Let 3 up to 48,000 sq.ft,-\$3,484,800 and 1 up to 72,000 sq.ft. \$3,833,280 available
57		Southast corner of existing building, Daytone React	Pre-permitted building site			up to 72,000 sci.E. \$3,833,280 availab
57	59			,		up to 72,000 sc.8. \$3,833,280 available
57	59 60	Southeast somer of existing building, Drytona Reach Southeast corner of existing building, Drytona Boach Rass side of Williamson profil of 7-11, Daytona Baach	Pro-permitted building site	5	\$16-22.50	up to 72,000 sc.8: \$3,833,280 availab Lot 3 up to 48,000 sc.8: 43,434,800 and up to 72,000 sc.8: \$3,833,280 availab
57	59	Southeast conter of existing building. Deytone Basch		5	\$16-22.50 \$12.00	up to 72,000 sc.8. \$3,833,280 availab
57	59 60 61 62	Southeast corner of existing building, Deytona Booch Bass side of Williamson notes for 7-11, Daytona Boach Bast side of Williamson Ruine Som ATC, Daytona Basch Southent corner Williamson R Sing Rang Road, Daytone Beech	Pre-permitted building site Professional office site		\$16-22.50 \$12.00 \$14.00	up to 72,000 sc.8: \$3,833,280 availab Lot 3 up to 48,000 sc.8: 43,434,800 and up to 72,000 sc.8: \$3,833,280 availab
57	59 60 61 62 63	Southeast sorter of revising building, Deytona Boach Bast side of Williamson north of 2-11, Deytona Basch Bast side of Williamson across from ATC, Deytona Basch Southeast corner Williamson & Nitra Baseg Road, Deytona Basch Sochwart scorner Williamson & Nitra Baseg Road, Deytona Basch	Pro-permitted building also Professional office site Professional office site	10	\$12.00	up to 72,000 ac,2, 53,033,280 smiles Let 3 up to 48,000 ac,2, 43,484,500 and up to 72,000 ac,2, 53,333,280 smiles Pad ready sites
57	59 60 61 62 63 64	Studhaar donner of existing building, Doytona Boach Barr Lide of Williamson oroth of 7-11, Doytona Baach Barr Lide of Williamson around from ATC, Doytona Baach Southerst oncer Williamson & Rithe Range Road, Doytone Beach Boach-set oraser Williamson & Rithe Range Road, Doytone Beach Bart Mid of Williamson a south of Road, Doytona Beach Bart Mid of Williamson around Tolkand Doytona Beach	Pro-permitted building site Professional office site Professional office site Commercial sites	10	\$12.00 \$14.00	up to 72,000 sc.8: \$3,833,280 availab Lot 3 up to 48,000 sc.8: 43,434,800 and up to 72,000 sc.8: \$3,833,280 availab
57	59 60 61 62 63 64 65	Southeast sorter of existing building, Daytona Basch Bast Ade of Williamson north of 7-11, Daytona Basch Stat Ade of Williamson norat from ACC, Daytona Basch Southeast conner Williamson & Rithe Range Road, Daytone Besch Southeast acress: Williamson & Rithe Range Road, Daytone Basch San Hale of Williamson & Rithe Range Road, Daytone Basch With Med Milliamson and e Alge Rick, Daytona Basch	Pre-permitted building site Professional office site Professional office site Commercial sites Commercial sites	10 10 varies	\$12.00 \$14.00 \$12.00-17.50	up to 72,000 ac,8, 53,033,280 evaluation Lot 3 up to 48,000 ac,8,43,454,800 and up to 72,000 ac,8, 53,533,280 evaluation Pad ready sites See Filest 07
57	59 61 62 63 64 65 66	Southways conter of existing building, Deytons Boach Base lides of Williamson conth from ATC, Daytons Boach Base lides of Williamson across from ATC, Daytons Boach Southerst conner Williamson & Rich Rauge Road, Deytons Boach Sate sides of Williamson & Rich Rauge Road, Deytons Boach Base sides of Williamson across from Boach Narth Ales of Masson wat of Agne Hold, Daytons Boach March Conners Park	Pro-particled building plu Professional office site Professional office site Commercial allos Commercial allos Commercial sites Previolatorial allos Previolatorial allos	10 10 varies 23	\$12.00 \$14.00 \$30.00-17.50 TBD	up to 72,000 ac,8, 53,033,280 evaluation Lot 3 up to 48,000 ac,8,43,454,800 and up to 72,000 ac,8, 53,533,280 evaluation Pad ready sites See Filest 07
57	59 61 62 63 64 65 65 65 67	Southeas conter of existing building, Daytona Boach Bast Adds of Williamson north of 7-11, Daytona Basch Dati Jiles of Williamson across from ATC, Daytona Basch Southeast conter Williamson & Rither Ramge Road, Daytene Beach Southeast conter Williamson & Rither Ramge Road, Daytene Beach Southeast of Williamson & Rither Ramge Road, Daytene Beach Williamson & Southeast of Basch Williamson & Southeast Williamson & Southeast Williamson Roads Watero Commerce Review, Raytona Basch	Per-particled building sha Professional office site Professional office site Commercial sites Commercial sites Commercial Development site Percenduarsial site Percenduarsial site Percenduarsial site	10 10 varies 33 varios	\$12.00 \$14.00 \$32.00-17.50 TBD \$5.50 and 12.00	vg to 72,000 e.g. 83,433,280 embleh Lert lag to 45,000 e.g. 74,43,464,600 emb up to 72,000 e.g. 83,433,240 embleh Pad ready stree See Filad 107 N-A
57	59 61 62 63 64 65 65 65 67 68	Southware conter of revising building, Deptone Boach Bast Adds of Williamson north of 2-11, Deptone Beach Southerst concer Williamson & Nine Ratage Road, Optores Beach Southerst concer Williamson & Rich Ratage Road, Optores Beach Bast stilds of Williamson and Poling Road, Deptone Beach Neth Mide Officence south of Florid, Deptone Beach Williamson Contineeron Polit Commission Boultwird, Deptone Beach Deptone Beach	Pro-particled building plu Professional office site Professional office site Commercial allos Commercial allos Commercial sites Previolatorial allos Previolatorial allos	10 10 varies 33 31a	\$12.00 \$14.00 \$10.00-17.50 TBD \$5.50 and 12.00 \$5.00 and up	vg to 72,000 e.g. 83,433,280 embleh Lert lag to 45,000 e.g. 74,43,464,600 emb up to 72,000 e.g. 83,433,240 embleh Pad ready stree See Filad 107 N-A
57	59 61 62 63 64 66 65 67 68 67 68 69	Southeast sorter of existing building, Deytona Boach Base side of Williamson month of 7-11, Daytora Basch Bast Mile of Williamson Attors from ATC, Daytora Basch Southeast conner Williamson & Rich Range Rad, Daytora Basch Bast Heid of Williamson & Rich Range Rad, Daytora Basch Bast Heid of Williamson Richt Range Rad, Daytora Basch Sarth Sold of Misson wast of slips Hid, Daytora Basch Manor Commerce Fund Commerces Basch and Daytora Basch Commerces Basch and Daytora Basch	Programming building site Professional affice site Professional affice site Commercial affice site Commercial affice Resolutional after Previousland after Previousland after Previousland after Previousland after Previousland after Previousland after Colors A's office sites Colors A's office sites	10 10 varies 33 31a 50 50 50	\$12.00 \$14.00 \$30.00-17.50 TBD \$5.50 and 12.00 \$5.00 and up \$12.00 and up	vg to 72,000 e.g. 83,433,280 embleh Lert lag to 45,000 e.g. 74,43,464,600 emb up to 72,000 e.g. 83,433,240 embleh Pad ready stree See Filad 107 N-A
57	59 61 62 63 64 65 65 65 65 65 80	Southeast somer of existing building, Daytona Baach Bast lide of Williamson north of 7-11, Daytona Baach Bast lide of Williamson noras from ATC, Daytona Basch Southeast conner Williamson & Rithe Jange Road, Daytona Basch Southeast conner Williamson & Rithe Jange Road, Daytona Basch Williamson autor of Illiand, Daytona Baach Williamson autor of Illiand, Daytona Baach Mason Commerce Park Commission Bouleword, Daytona Baach Commission Bouleword, Daytona Baach Commission Bouleword, Daytona Baach Connerstane Bouleword, Daytona Baach	Programming building pha Productional office site Productional office site Commercial alon Commercial phan Commercial phan Commercial phan Provide and alon Provide and alon Provide and alon Chan VA office sites Chan VA office sites Chan VA office sites Chan VA office sites	10 10 varies 33 varies 31a 50 50 50 50 31	512.00 \$14.00 \$30.00-17.50 TBD \$5.00 and 12.00 \$5.00 and up \$12.00 and up \$12.00 and up \$12.00 and up \$12.00 and up	vg to 72,000 e.g. 83,433,280 embleh Lert lag to 45,000 e.g. 74,43,464,600 emb up to 72,000 e.g. 83,433,240 embleh Pad ready stree See Filad 107 N-A
	59 61 62 63 64 66 65 67 68 67 68 69	Studnass dotter of exising building, Deytona Boach Bast side of Williamson north of 7-11, Deytona Basch Bart side of Williamson across from ACC, Deytona Basch Southeast conser Williamson & Rich Range Road, Deytona Basch Bart side af Williamson & Rich Range Road, Deytona Basch Bart side af Williamson & Rich Range Road, Deytona Basch Bart side af Williamson Barts Rotter Deytona Basch Marth side of Misson ward of sign #64, Daytona Basch Consensus Bouleword, Deytona Basch Consensus Bouleword, Deytona Basch Bart side of Clych Morria spooling angle Orgina Basch Bart side of Clych Morria spooling angle of Statesh Bart side of Clych Morria spooling angle of Statesh	Programming building plus Professional affice site Professional office site Communitations Communitations Communitations Communitations Providentiations Class 147 office sites Class 147 office sites Class 147 office sites Class 147 office sites Professional Office sites Professional Office sites	10 10 varies 31 50 50 50 31 51	512.00 514.00 532.00-17.50 TBD 53.50 and 12.00 53.50 and up 512.00 and up 512.00 and up 512.00 and up 512.00 and up 512.00 and up 512.00 and up	vg to 72,000 e.g. 83,433,280 embleh Lert lag to 45,000 e.g. 74,43,464,600 emb up to 72,000 e.g. 83,433,240 embleh Pad ready stree See Filad 107 N-A
	59 61 62 63 64 65 65 65 65 65 80	Sauthean corner of existing building, Daytona Basah Bast Ade of Williamson north of 7-11, Daytona Basah Batt Ade of Williamson across from ATC, Daytona Basah Sauthean corner Williamson R Site Range Road, Daytees Beach Sauthean corner Williamson R Site Range Road, Daytees Beach Williamson across of Killer R Daytee Road, Daytees Basah Mason Cornerson Rusk Cornerstona Boultword, Daytona Basah Cornerstona Boultword, Daytona Basah Batt Ade of Chydra World appoints Basah Batt Ade of Chydra Moris oppoints gala, Daytona Dasah Data Ade of Chydra Moris oppoints gala, Daytona Dasah Batt Ade of Chydra Moris oppoints gala, Daytona Dasah	Programming building plus Productional officer site Productional officer site Communical sites Communical sites Communical sites Communical sites Previologistical sites Class VA officer sites Class VA officer sites Class VA officer sites Professional officer sites Professional officer sites Professional officer sites	10 10 varies 31 50 50 50 50 31 <u>5</u> 1.5	512.00 514.00 501.00-17.50 TBD 55.50 and 12.00 51.200 and up 512.00 and up 512.00 and up 512.00 and up 513.50 515.00	vg to 72,000 e.g. 83,433,280 embleh Lert lag to 45,000 e.g. 74,43,464,600 emb up to 72,000 e.g. 83,433,240 embleh Pad ready stree See Filad 107 N-A
83 84	59 60 61 62 63 64 65 65 67 64 65 80 81	Statutions donter of existing building, Doytona Boach Batt side of Williamson north of 7-11, Daytona Batch Batt side of Williamson across from ACC, Daytona Batch Southerst conser Williamson & Rich Range Road, Daytees Beech Southerst conser Williamson & Rich Range Road, Daytees Beach Batt side of Williamson & Rich Range Road, Daytees Batch Batt side of Williamson & Rich Range Road, Daytees Batch Mark side of Mission ward of sign #68. Daytees Batch Consenses Bouchword, Daytees Batch Consenses Bouchword, Daytees Batch Consenses Bouchword, Daytees Batch Eart side of Clych Worls apposing Batch Eart side of Lych Worls ap	Programming building plus Productional officer site Productional officer site Commercial plus Commercial plus Commercial plus Commercial plus Commercial plus Provinduated allow Provinduated allow Provinduated allow Class "A" office plus Class "A" office plus Class "A" office plus Professional office plus Professional office plus Commerciality and plus Commerciality and plus	10 10 varies 31 50 50 50 31 51	512.00 \$14.00 \$10.00-17.50 TED \$5.50 and 12.00 \$3.00 and up \$12.00 and up \$12.00 and up \$12.00 and up \$13.50 \$3.50 \$3.50 \$14.00	op in 72,000 op. 8, 33,33,350 availab Lei 3 op io 48,000 op. 4,53,445,000 and op io 72,000 ap. 51,333,330 availab Pad ready sites See Fload (01 3%A can be subdivided Corner Parcel
83 84 85	59 60 61 62 63 64 65 65 65 80 82 82 82 82	Sauchean contex of existing building, Doytona Boach Bast Ade of Williamson north of 7-11, Daytona Basch Batt Ade of Williamson across from ACC, Daytona Basch Southerss concer Williamson & Rich Enge Road, Doytona Beach Batt Ade of Williamson & Rich Enge Road, Doytona Beach Williamson across & Rich Enge Road, Doytona Beach Williamson across will of an Add. Doytona Beach Manor Connerson Brut Commission Boultwick, Daytona Beach Commission Boultwick, Daytona Beach Batt Ade of Chyde Merina populas patchaine offline, Doytona Beach Batt Ade of Chyde Merina populas patchaine offline, Doytona Beach Southwist of Chyde Merina populas patchaine offline, Southwist of Chyde Merina populas patchaine offline, Bout Merina Chyde Merina populas patchaine offline, Bout Batt Advanter of Williamson & Merina, Daytona Beach Batt date of Williamson Stor South of Hanon, Daytona Beach	Programming building plus Professional office site Professional office site Communications Communications Communications Proceedings of the Proceedings of the Proceeding of the Proceeding of the Professional office site Professional office site Professional office site Communicational site Destination of the site Communicational site Destination of the site Communicational site	10 10 varies 31a 50 50 50 31 51 5 1.5 3 1.5 3	\$12.00 \$14.00 \$10.00-17.50 TBD \$5.50 and 12.00 \$512.00 and up \$12.00 and up \$12.00 and up \$12.00 and up \$13.50 \$13.50 \$13.50 \$13.50 \$14.00 \$12.00	vp 19 72,000 sp. 51,313,310 analati Lef 3 sp to 44,000 sp. 74,314,500 and up to 12,000 sp. 51,313,310 million Parl stedy 1018 San Filed (01 N-A can be subdivided
83 84 85 87	59 61 62 63 64 65 65 65 65 65 65 80 80 81 81	Statut state of "willing building, Doytona Basah Statut state of Willington control for AT-11, Doytona Basah 2014 Hill of Willington A State Bonn ATC, Doytona Basah Stochmet conner Willington A Rich Range Rade, Doytona Basah Stati shat state at Willington A Rich Range Rade, Doytona Basah Narth skip at Willington a State Angel Rade, Doytona Basah Narth skip at Willington Park Commentan Bonitowek, Doytona Basah Commentan Bonitowek, Doytona Basah Stati ship of Clych Morins opposita pate, Doytona Basah Stati ship of Williamana A Maene, Clychona Basah Stati ship of Williamana Schwech, Clychona Basah Stati ship of Williamana Schwech, Clychona Basah Stati ship of Williamana Schwech, Clychona Basah	Programming building pha Productional office site Productional office site Commercial alon Commercial phan Commercial phan Commercial phan Provide and alon Prevention and alon Class VA for sites Class VA for sites Class VA for sites Class VA for sites Professional contex site Professional contex site Deservation along along Professional contex site Deservation phase sites Deservation phase sites Deservation phase sites Deservation phase sites Deservation phase sites page Deservation phase sites phase Deservation phase sites phase Deservation phase sites phase sites phase Deservation phase sites ph	10 10 varies 33 31a 50 50 50 50 50 51 31 1.5 3 1.5 3 1.5 55 50 50 50 50 50 50 50 50 50 50 50 50	512.00 \$14.00 \$10.0-17.50 TBD 55.50 and 12.00 55.50 and 12.00 512.00 and up \$12.00 and up \$12.00 and up \$12.00 and up \$13.50 \$15.50 \$14.00 \$15.00 \$14.00 \$15.00	op in 72,000 op. 8, 33,33,350 availab Lei 3 op io 48,000 op. 4,53,445,000 and op io 72,000 ap. 51,333,330 availab Pad ready sites See Fload (01 3%A can be subdivided Corner Parcel
83 14 83	59 61 63 64 65 66 67 64 66 80 80 81	Southeast sorter of existing building, Daytona Boach Bast side of Williamson north of 7-11, Daytona Basch Bart Side of Williamson Anton Son, ACC, Daytona Basch Southeast conner Williamson & Rith Eneys Rund, Daytona Basch Bart Side of Williamson & Rith Eneys Rund, Daytona Basch Bart Side of Williamson & Rith Eneys Rund, Daytona Basch Bart Side of Williamson & Rith Eneys Rund, Daytona Basch Commission Boulows, Daytona Basch Commission Boulows, Daytona Basch Bart Side of Chyde Morris opposite pasch Bart Side Olyde Morris opposite pasch Bart Side Olyde Morris opposite pasch Bart Side of Williamson Side word, Daytona Basch Bart Side Olyde Morris Side Chyden, Daytona Basch Bart Side Olyde Marcis Side Side Side Side Side Side Side South side of LPCA word of Joint on Al, Daytona Basch Bart Side Olyde Side Side Side Side Side Side Side Si	Programming building site Professional affice site Professional affice site Commercial affice site Commercial affice Reschedures affice Previdedures affice Previdedures affice Previdedures affice Previdedures affice Previdedures affice Commercial Previdedures Reschedures affice Reschedures affice	10 10 varies 33 50 50 50 50 50 50 50 51 31 1.5 3 1.5 3 1.5 52 22.5	\$12.00 \$14.00 \$10.00-17.50 TBD \$5.00 and 12.00 \$5.00 and 12 \$12.00 and 10 \$12.00 and 10 \$12.00 and 10 \$12.00 and 10 \$13.00 \$14.00 \$14.00 \$14.00 \$14.00 \$14.00 \$14.00 \$14.00	op in 72,000 ac, 8, 13, 33, 310 availab Lei 3 ag to 48,000 ac, 6, 53, 44,800 and up to 72,000 ac, 6, 53, 44,800 and Pad ready sites See Flick1107 N:A can be middlivided Comer Parcel Interior Parcel
83 84 85 87 83-18	59 61 62 63 64 65 65 65 65 65 65 80 80 81 81	Sauchean conter of existing building, Daytona Baach Bast Idde of Williamson north of 7-11, Daytona Baach Batt Idde of Williamson north for 7-11, Daytona Baach Sauchwast conter Williamson R Hile Range Road, Daytena Beach Sauchwast conter Williamson R Hile Range Road, Daytena Beach Williamson and Chilliam R Contena Baach Williamson R Hile Roman Baach Contention Boulewed, Daytona Baach Contention Boulewed, Daytona Baach Batt Idde of Clycke Morin apposite pack of Apricea Baach Sauchwast Content R Hile Roman Baach Batt Idde of Clycke Morin apposite pack of Apricea Baach Southwast Clycle Morin apposite pack of Apricea Baach Southwast Clycle Morin apposite pack of Apricea Baach Southwast Clycke Morin apposite pack of Apricea Baach Southwast Clycke Morin apposite pack of Apricea Baach Southwast Southwast Southwast Chycles Baach Southwast Clycke Morin apposite pack of Apricea Baach Southwast Southwast Southwast Abaro, Daytona Baach Bait Idde of Clycke Morin Apposite Baach Southwast Glycke Morin Apposite Apposite Baach Southwast Southwast Southwast Abaro, Daytona Baach Bait Idde of Linka at Clycke Morin Nanchaide of Linka 4 Clycke Morin Nanchaide of Linka 4 Clycke Morin	Programinad building pha Productional office site Productional office site Commercial alter Commercial phase Commercial phase Previous and the site Previous and the Previous and the Previous and the Commercial phase Class 'A' office sites Chas 'A' office sites Professional office sites Professional office sites Professional office site Commercial phase site Commercial site Commercial site Commercial site	10 10 varies 31a 50 50 50 51 1.5 3 1 1.5 3 1 1.5 52 22 5 20	\$12.00 \$14.00 \$10.00-17.50 TBD \$5.00 and up \$12.00 and up \$12.00 and up \$12.00 and up \$12.00 and up \$12.00 and up \$13.50 \$15.50 \$14.00 \$14.00 \$15.50\$	vp 19 392-000 sp. 53.33.200 availat Lef 3 sp to 40,000 sp. 43,144,100 and up 19 72,000 sp. 43,133,230 availat Pad stelp 100 See Flad 107 Not. can be subdivided Corner Parad Interfor Parel 2 garwin Parad
83 84 85 87	59 60 61 62 63 64 65 65 66 65 80 81 81 81	Southeast sorter of existing building, Deytona Boach Bast side of Williamson north of 7-11, Deytona Basch Bart side of Williamson Roter Bonn ACC, Deytona Basch Southeast conner Williamson & Rich Range Rad, Deytona Basch Bart side of Williamson & Rich Range Rad, Deytona Basch Bart side of Williamson & Rich Range Rad, Deytona Basch South side of Masson ward of sign 464, Daystona Basch Derestants Boultweid, Deytona Basch Connerstona Boulowid, Deytona Basch Derestants Boulowid, Deytona Basch Bart side of Clych Morria opposite parksing offster of Deyton Basch Bart side of Clych Morria opposite parksing offster of Deyton Basch Bart side of Clych Morria Opposite Basch Dest side of Clych Ameri and Scheen A. Deytona Basch Bart side of Clych Morria opposite parksing offster offster South side af LIPCA wast of folgond A. Deytona Basch Basch and side X. Stimmann 2007 south of Mason, Daystona Basch Basch add of Williamson 2007 south of Mason, Daystona Basch Basch add of Clych A wast of 1455 in front of Frantom Tulga Bookh side of CLych A wast of Hofe In Chyston Rosch Stath add of Williamson 2007 south of Mason, Daystona Basch Basch add of Clych A wast of Hofe In Chyston, Basch Basch add of Williamson 2007 south of Mason, Daystona Basch Basch add of Williamson 2007 south of Mason, Daystona Basch Basch add of Clych A wast of Hofe In Stath Tulga Bookh stor of LIPCA at Clych Morria	Programming building pha Proflustional affice site Proflustional affice site Proflustional affice site Commercial atom Commercial atom Previological atom Previological atom Previological atom Previological atom Previological atom Previological atom Commercial the sites Commercial repeating Bendloffice site Deventuella Commercial atom Commercial	10 10 varies 31a 50 50 50 50 50 50 50 50 50 50 51 31 5 1.5 3 1158 22.5 20 33	512.00 \$14.00 \$14.00 \$12.00-17.50 TED \$5.00 and 12.00 \$5.00 and 12 \$12.00 and 12 \$12.00 and 12 \$12.00 and 12 \$12.00 and 12 \$12.00 and 12 \$12.00 \$14.00 \$12.00 \$14.00 \$12.00 \$14.00 \$15.50 \$18.50 \$	op in 72,000 ap. 53,333,260 aeulai Lei 3 ag to 48,000 ap. 43,444,800 and up to 72,000 ap. 43,144,800 and Pad ready sites See Float 107 N-A can be subdivided Comer Panel Interior Panel
83 84 85 87 83-18	59 60 61 62 63 64 65 67 63 86 88 88 88 88 88 89 89 91	Sauthean contex of existing building, Daytona Boach Bast Idde of Williamson north of 7-11, Daytona Basch Bart Idde of Williamson actuat from ATC, Daytona Basch Sauthean contex Williamson & Bitter Range Road, Daytena Beach Bart Sauthean contex Williamson & Bitter Range Road, Daytena Beach Williamson actual of Film AG, Daytona Basch Williamson & State Range Road, Daytena Basch Williamson Router of Bart AG, Daytona Basch Commission Boultweid, Baytona Basch Commission Boultweid, Baytona Basch Bart side of Chyde Morria opposite gad, Daytona Dasch Bart side of Chyde All In west of Hoff on forse of Paretion Filips South side (ESA L) In west of Hoff on Kenso, Daytona Basch Morthant commer CHURA, A: Williamann, Dystone Basch Southaut CHURA at Chyde Marria Northant commer CHURA, A: Williamann, Dystone Basch Southaut commer CHURA, A: Williamann, Dystone Basch Bart side All Chyde G card, Doryton Basch	Programinad building pha Productional office site Productional office site Commercial sites Commercial phase Commercial and Previological and Previological and Previological and Previological and Class VA office sites Class VA office sites Class VA office sites Professional office sites Professional office sites Professional office sites Professional Industrial Industrial Commercial Industrial State Presential Commercial Commercial Commercial Commercial	10 10 varies 51a 50 50 50 50 50 50 50 50 50 51 31 1.5 3 1.5 3 1.5 22.5 20 33 100	512.00 512.00 510.00-17.50 TBD 55.50 and up 512.00 and up 512.00 and up 512.00 and up 512.00 and up 512.00 and up 513.00 513.00 513.00 513.00 514.00 512.00 55.50 516.02 516.00 516.00 512	vp 19 392-000 sp. 53.33.200 availat Lef 3 sp 0-64,000 sp. 63.34.54.000 and up 19 20-000 sp. 63.34.53.200 availat Pad stelp 1000 See Filad 107 NoA can be subdivided Corner Parcel Interfor Parcel 2 spresh Parcel
83 84 85 87 83-18	59 60 61 62 63 64 65 66 67 68 80 81 81 81 81 81 82 89 91 91 92	Status adorer of existing building, Doytona Basah Bata side of Williamson acrost from ATC, Doytona Basah Bata side of Williamson acrost from ATC, Doytona Basah Sochreat concer Williamson & Rick Range Rasel, Doytona Basah Bata side af Williamson & Rick Range Rasel, Doytona Basah Bata side af Williamson & Rick Range Rasel, Doytona Basah Bata side af Williamson & Rick Range Rasel, Doytona Basah Comparison Boultwird, Doytona Basah Bata side of Clyck Morria opposite gata, Doytona Basah Bata side of LYCA neus af ideosed onal, Doytona Basah Bata side of Williamson Schwach, Doytona Basah Satah side side Side I secat of Advine, Doytona Basah Satah side of LYCA at Clycks Milliamson Northwate Clycks Neutring Side Side Side Side Side Side Side Side	Programited building the Profluctional afflor site Profluctional afflor site Connersial after Generatial after Previnduarial atte Previnduarial atte Previnduarial atte Conservation after site Conservation after site Conservation after site Destination of the site Conservation after site Conservation after site Conservation after site Conservation after site Conservation after Conservation after Conservation after Conservation Cons	10 10 varies 31a 50 50 50 50 50 51 11.5 3 11.5 3 11.5 5 3 11.5 3 11.5 5 3 100 100	512.00 514.00 510.00-17.50 TBD 55.50 and 12,00 55.20 and up 512.00 and up 512.00 and up 513.00 514.00 514.00 514.00 515.00 514.00 515.00 516.00 516.00 515.00 516.00 515.00 516.00 515.00 516.00 517.00 and up 512.00 and up	vp 19 392.000 sp. 51.33.200 availab Lei 3 sp 10 46,000 sp. 4.33,246 availab up 19 20,000 sp. 4.33,345,000 avail Pad seeby 2019 See Fidad 107 Not can be subdivided Corner Parad Interfor Parel 2 garweir Parad
83 84 85 87 83-18	59 60 61 62 63 64 64 65 65 65 88 87 81 81 89 91 92 93	Sauthean contex of existing building, Daytona Boach Bast Adds of Williamson north of 7-11, Daytona Basch Bart Jide of Williamson across from ATC, Daytona Basch Sauthean contex Williamson & Nite Range Boad, Daytees Beach Bart Sauthean contex Williamson & Nite Range Boad, Daytees Beach Bart Sauthean contex Williamson & Nite Range Boad, Daytees Beach Williamson across Williamson & Nite Range Boad, Daytees Beach Williamson Boaltweath & Rother Barget Boad, Daytees Beach Commission Boaltweath, Baytona Beach Commission Boaltweath, Baytona Beach Bart side of Chyde Morris opposite pasts, Daytona Beach Bart side of St. 41 in west of Hold In form of Pasters Beach Sochasta conner Williamson, Daytone Beach Sochast conner St. 2000 of Hold In form of Pasters Beach Sochast conner St. 2000 of Hold In Stree St. Sochast conner Williamson, Daytone Beach Sochast schort Jick of Hold In Stree St. Bart side St. 423 JONT south of Light PK1, Daytona Beach Bart side St. 423 JONT south of Light PK1, Daytona Beach Bart side St. 423 JONT south of Light PK1, Daytona Beach Bart side St. 423 JONT south of Light PK1, Daytona Beach Bart side St. 423 JONT south of Light PK1, Daytona Beach	Programited building sha Professional affler site Professional affler site Commercial affler Commercial affler Reschedures affler Precedures affler Precedures affler Professional affler State X-1 offler site Prefessional offler site Prefessional offler site Prefessional offler site Desenserial Commercial Industriality/File site Commercial Industriality/File site Desenserial Commercial Profession Desenserial Desenserial Desenserial Desenserial	10 10 varies 31a 50 50 50 50 50 51 31 11,5 3 1 11,5 50 50 50 50 50 50 50 50 50 50 50 50 50	512.00 514.00 502.00-17.30 TBD 55.50 and 12.00 512.00 and up 512.00 and up 512.00 and up 512.00 and up 513.00 514.00 514.00 516.02 516.02 516.00 516.02 516.00 and up 512.00 and up	vp 19 392.000 sp. 51.33.200 availab Lei 3 sp 10 46,000 sp. 4.33,246 availab up 19 20,000 sp. 4.33,345,000 avail Pad seeby 2019 See Fidad 107 Not can be subdivided Corner Parad Interfor Parel 2 garweir Parad
83 84 85 87 83-18	59 60 61 63 64 65 66 67 80 80 80 81 81 81 81 81 81 91 92 92 93 90 64	Status adorer of existing building, Doytona Boach Batt side of Williamson north of 7-11, Daytona Batch Batt side of Williamson across from ACC, Daytona Batch Southwatt concer Williamson & Rich Range Road, Daytona Batch Batt side af Williamson & Rich Range Road, Daytona Batch Batt side af Williamson & Rich Range Road, Daytona Batch Batt side af Williamson & Rich Range Road, Daytona Batch Batt side af Williamson & Rich Range Road, Daytona Batch Consensus Bachward, Daytona Batch Derestinas Bachward, Daytona Batch Derestinas Bachward, Daytona Batch Bart side of Clych Morria spossing angle of States Bart side of Clych Morria spossing angles of Batch Bart side of Clych Morria States Batch Bart side of Clych Morria States Batch Bart side of Clych Morria States Angles and Batt side of LinkA west af diosed read, Daytona Batch Batt side of LinkA west af diosed from chronem Roads Morris show of the second particle and the states States and of LinkA west af diosed from chronem Roads Batt side of LinkA at Chych Marking Dayton at Batch Marken Linka Chych at Chych Marking Dayton at Batch Batt side of LinkA at Chych Marken Data Batt side of LinkA at Chych Marken Data Batt side of LinkA at Chych Marken Batt side of LinkA at Chych at Marken	Programming building pha Proflustional affice site Proflustional office site Proflustional office site Commercial sites Commercial sites Provinduatrial site Provinduatrial site Come Ar affice sites Come Ar affice sites Come Ar affice sites Commercial trades site Commercial trades site Commercial site Commercial site Commercial site Commercial site Commercial site Commercial Determinal site Commercial Determinal Site Commercial Determinal Site Commercial Determinal Det	10 10 varies 31a 50 50 50 50 51 1.5 1.5 3 1.5 5 3 1.5 5 22.5 20 33 100 100 125	\$12.00 \$14.00 \$14.00 \$35.20 + 17.50 TBD \$5.00 and vg \$12.00 and vg \$12.00 and vg \$12.00 and vg \$12.00 and vg \$13.50 \$14.00 \$14.00 \$14.00 \$16.20 \$16.20 TBD \$16.22.00 and vg \$16.22.00 and vg \$12.200 and vg \$14.000 and vg \$14.0000 and vg \$14.0000 and vg \$14.0000 and vg \$14.0000 and vg \$14.0000	vp 19 392.000 sp. 51.33.200 availab Lei 3 sp 10 46,000 sp. 4.33,246 availab up 19 20,000 sp. 4.33,345,000 avail Pad seeby 2019 See Fidad 107 Not can be subdivided Corner Parad Interfor Parel 2 garweir Parad
83 84 85 87 89-18 90	59 40 61 63 63 64 65 66 67 64 68 80 81 81 81 81 81 91 92 92 95 95	Sautheast sorter of existing building, Daytona Boach Bast Idle of Williamson north of 7-11, Daytona Basch Batt Idle of Williamson across from ACC, Daytona Basch Batt Idle of Williamson Rules Agent Range Rang, Daytona Basch Batt Idle of Williamson & Rule Range Rang, Daytona Basch Marco Contamera Part Continuest across Williamson & Rule Range Rang, Daytona Basch Marco Contamera Part Contamistan Bouliversit, Daytona Basch Contamistan Bouliversit, Daytona Basch Batt Idle of Chyde Morris opposite geschilder office, Daytona Basch Batt Idle of Chyde Morris opposite geschilder office, Daytona Basch Batt Idle of Chyde Morris opposite geschilder office, Daytona Basch Batt Idle of Chyde Morris opposite geschilder office, Daytona Basch Batt Idle of Williamson & Morris, Daytona Basch Batt Idle of Linka Att Chok Morris Nichanst somer OILEGA Att Williamson, Daytone Basch Batt Idle Idle Williamson & Morris, Daytone Basch Batt Idle Idle Johnson of Alexan, Daytone Basch	Programited building sha Professional office site Professional office site Commencial sites Commencial sites Commencial sites Commencial sites Commencial sites Commencial sites Commencial sites Commencial sites Prefessional office sites Prefessional office sites Commencial Industrial Behl/cffce site Commencial Industrial/office sites Commencial Industrial/office sites Commencial Industrial/office sites Commencial Industrial/floot/files sites Industrial/floot/files sites Industrial/files/files	10 10 varias 31a 50 50 50 51 31 5 13 5 13 14 5 50 50 50 31 5 13 13 14 5 50 50 50 50 31 15 13 10 10 10 10 10 10 10 10 10 10	512.00 514.60 512.00-17.50 TBD 555 and 12.00 555 and 12.00 512.00 and vg 512.00 and vg 5	vp 16 72,000 sp. 6, 13, 33, 360 availab Lei 3 sp 0.46,000 sp. 7, 43, 145,000 and up 16 72,000 sp. 5, 333,33,200 availab Parl stedy 1095 See Fidel 107 NrA can be subdivided Commr Parcel Interfer Parcel Sets Parcel Sets Parcel Sets Parcel Sets Parcel Sets Parcel Sets Parcel Sets Parcel Sets Parcel Sets Parcel
83 84 85 87 83-13	59 60 61 63 64 65 65 67 67 80 81 81 81 81 81 91 92 92 93 94 95	Status adores of existing building, Doytona Boach Batt side of Williamson north of 7-11, Daytona Batch Batt side of Williamson Astron Bonn ACC, Daytona Batch Southwart conner Williamson A Rich Range Road, Daytona Batch Batt side af Williamson A Rich Range Road, Daytona Batch Batt side af Williamson A Rich Range Road, Daytona Batch Batt side af Williamson A Rich Range Road, Daytona Batch Mark side af Marcon ward of sign 468, Daytona Batch Mark side af Marcon Williamson Batch Consensus Backword, Daytona Batch Darn side of Clych Moria spopping park Daytona Batch Earl side of Clych Moria spopping park, Daytona Batch Earl side of Clych Williamson SD south of Marco, Daytona Batch Earl side of Lipch A at Orbot Marsis, Daytona Batch Earl side of Lipch A at Orbot Marsis, Daytona Batch Earl side of Lipch A at Orbot Marsis, Daytona Batch Earl side of Lipch A at Orbot Marsis, Daytona Batch Earl side of Lipch A chort State, Daytona Batch Earl side of Lipch Achor State, Daytona Batch Earl side of Lipch Achort State, Daytona Batch	Programming building plus Professional affice site Professional office site Professional office site Commercial sites Commercial sites Provide strates Provide strates Provide sites Colles 7.4" office sites Commercial types Commercial types Commercial types Commercial Sites Commercial Sites Commercial Sites Commercial Sites Commercial Determined Sites Commercial Determined Sites Commercial Determined Sites Commercial Determined Sites Commercial Determined Sites Commercial Determined Sites Determined Sites	10 10 varies 33 varies 50 50 50 50 31 5 5 50 31 5 5 3 1 11.56 22.5 20 00 100 100 100 100 100 123 125 125	\$12.00 \$14.60 \$19.10+159 TR2 \$55.00 and 12.00 \$12.00 and 10 \$12.00 and 10 \$12.00 and 10 \$12.00 and 10 \$12.00 and 10 \$15.00 and 10 \$16.22.00 and 10 \$16.22.00 and 10 \$12.200	vp 19 17,2000 sp. 5 15,833,840 evaluation Lef 3 up 044,000 sp. 4,343,845,800 excl 19 19 12,000 sp. 5,333,340 evaluation Part weeks clima Sees Filed 107 Nov. can be subdivided Conner Parad Interfor Parad
83 84 85 87 89-18 90	59 60 61 63 64 65 67 65 67 68 80 81 81 81 81 91 92 93 93 99 99 99	Southeast sorter of existing building, Deytona Boach Saut Adv of Williamson north of 7-11, Daytona Baach Bart Adv of Williamson across from ATC, Daytona Baach Southeast conner Williamson & Rich Range Back, Deytona Baach Bart Adv of Williamson & Rich Range Back, Deytona Baach South add on Williamson & Rich Range Back, Deytona Baach Connerston Bouriems network (Daytona Baach Connerston Bouriems, Daytona Baach Connerston Bouriems, Daytona Baach Bart die of Williamson & Rich Range Back, Deytona Baach Bart die of Clych Morris opposite para, Daytona Baach Bart die of Clych Morris opposite para, Daytona Baach Bart die of Clych Morris opposite para, Daytona Baach South and of Liyot, A neut of Idored onad, Doytona Baach South and of Liyot, A neut of Idored onad, Doytona Baach Bart die of Clych Morris opposite para, Daytona Baach Bart die of Clych Morris opposite para, Daytona Baach Bart die of Clych Annet of Idored onad, Doytona Baach Bart die of Clych Annet of Idored onad, Doytona Baach Bart die of Clych Annet of Idored onad, Doytona Baach Bart die of Clych Annet of Idored onad, Doytona Baach Bart die of Clych Annet of Idored onad, Doytona Baach Bart die of Clych Annet of Idored onad, Doytona Baach Bart die för John aut Clych Annet Bart die för John Sont of Daytona Tuga Baach die för John and Clych Annet Bart die för John Sont of Baach Bart die för John Sont of Annet, Doytona Baach Bart die för John Sont of Annet, Doytona Baach Bart die för John Sont of Annet, Doytona Baach Bart die för John Sont of Annet, Doytona Baach Bart die för John Sont of Annet, Doytona Baach Bart die för John Sont of Annet, Doytona Baach Bart die Ghot Annet, Angel, Doytona Baach Bart die för John Sont of Annet, Doytona Baach Bart die för John Sont of Annet, Doytona Baach Bart die för John Sont of Annet, Doytona Baach Bart die för John Sont of Annet, Doytona Baach Bart die för John Sont of Annet, Doytona Baach Bart die för John Sont of Annet, Doytona Baach Bart die för John Sont of Annet, Doytona Baach	Programited building the Professional affice site Professional affice site Commencial affice site Commencial affice site Commencial affice Previol-durated affice Previol-durated affice Previol-durated affice Commencial affice sites Commencial free sites Commencial free sites Commencial free sites Commencial functional site Commencial functional site Commencial functional site Commencial functional site Commencial Destinational affice sites Destinational functional sites Commencial Destinational sites Commencial Destinational sites Commencial Destinational States affice Sites affice sites Destinational States affice Sites afficient sites Destinations parts affice Destinations affice sites Destinations affice sites	10 10 varias 313 50 50 50 50 50 50 31 <u>5</u> 31 <u>5</u> 31 <u>5</u> 22.5 20 33 1000 1000 123 125 125 125 125 125 125 125 125	312.00 314.60 315.00 352.00-17.50 353.00 and 12.00 353.00 and 12.00 312.00 and 10 312.00 and 10 312.00 and 10 313.00 314.00 313.00 314.00 313.00 314.00 313.00 310.00	vp 16 72,000 sp. 6, 13, 33, 360 availab Lei 3 sp 0.46,000 sp. 7, 43, 145,000 and up 16 72,000 sp. 5, 333,33,200 availab Parl stedy 1095 See Fidel 107 NrA can be subdivided Commr Parcel Interfer Parcel Sets Parcel Sets Parcel Sets Parcel Sets Parcel Sets Parcel Sets Parcel Sets Parcel Sets Parcel Sets Parcel
83 84 85 85 85 87 89 90 90	59 60 61 63 64 65 67 65 67 68 80 81 81 81 81 91 92 93 93 99 99 99	Status adores of existing building, Doytona Boach Batt side of Williamson north of 7-11, Daytona Batch Batt side of Williamson Astron Bonn ACC, Daytona Batch Southwart conner Williamson A Rich Range Road, Daytona Batch Batt side af Williamson A Rich Range Road, Daytona Batch Batt side af Williamson A Rich Range Road, Daytona Batch Batt side af Williamson A Rich Range Road, Daytona Batch Mark side af Marcon ward of sign 468, Daytona Batch Mark side af Marcon Williamson Batch Consensus Backword, Daytona Batch Darn side of Clych Moria spopping park Daytona Batch Earl side of Clych Moria spopping park, Daytona Batch Earl side of Clych Williamson SD south of Marco, Daytona Batch Earl side of Lipch A at Orbot Marsis, Daytona Batch Earl side of Lipch A at Orbot Marsis, Daytona Batch Earl side of Lipch A at Orbot Marsis, Daytona Batch Earl side of Lipch A at Orbot Marsis, Daytona Batch Earl side of Lipch A chort State, Daytona Batch Earl side of Lipch Achor State, Daytona Batch Earl side of Lipch Achort State, Daytona Batch	Programming building plus Professional affice site Professional office site Professional office site Commercial sites Commercial sites Provide strates Provide strates Provide sites Colles 7.4" office sites Commercial types Commercial types Commercial types Commercial Sites Commercial Sites Commercial Sites Commercial Sites Commercial Determined Sites Commercial Determined Sites Commercial Determined Sites Commercial Determined Sites Commercial Determined Sites Commercial Determined Sites Determined Sites	10 10 varies 33 varies 50 50 50 50 31 5 5 50 31 5 5 3 1 11.56 22.5 20 00 100 100 100 100 100 123 125 125	\$12.00 \$14.60 \$19.10+159 TR2 \$55.00 and 12.00 \$12.00 and 10 \$12.00 and 10 \$12.00 and 10 \$12.00 and 10 \$12.00 and 10 \$15.00 and 10 \$16.22.00 and 10 \$16.22.00 and 10 \$12.200	vp 16 72,000 sp. 6, 13, 33, 360 availab Lei 3 sp 0.46,000 sp. 7, 43, 145,000 and up 16 72,000 sp. 5, 333,33,200 availab Parl stedy 1095 See Fidel 107 NrA can be subdivided Commr Parcel Interfer Parcel Sets Parcel Sets Parcel Sets Parcel Sets Parcel Sets Parcel Sets Parcel Sets Parcel Sets Parcel Sets Parcel
83 84 85 85 85 87 89 90 90	59 40 61 62 63 64 65 66 65 80 80 80 81 81 81 81 89 91 91 92 99 94 95 99 94 90 90 90	Southeast sorter of existing building, Deytona Boach Bast Adv of Williamson north of 7-11, Daytora Basch Bart Adv of Williamson Astra Bon ATC, Daytona Basch Bart Adv Williamson Astra Bon ATC, Daytona Basch Bart Adv Williamson Astra Bang Boach, Daytena Basch Sorth Adv Williamson Astra Bang Boach, Daytena Basch Commons Boachward, Daytona Basch Dentrities of Clych Morria opposite park, Daytona Basch Bart Adv of Williamson Astra Bang Boach, Daytena Basch Bart Adv of Williamson Astra Bang Boach, Daytena Basch Bart Adv of Williamson Astra Bang Boach, Daytena Basch Dentrities of Clych Morria opposite park, Daytona Basch Bart Adv of Clych Morria opposite park, Daytona Basch Bart Adv of Clych Morria opposite park, Daytona Basch Bart Adv of Clych Morria Opposite park, Daytona Basch Bart Adv of Clych Morria Opposite park, Daytona Basch Bart Adv of Clych Awast of Idead on A, Daytona Basch Bart Adv of 2014 A west of Idead on A, Daytona Basch Bart Adv of 2014 A west of Idead on A, Daytona Basch Bart Adv of 2014 A west of Idead on A, Daytona Basch Bart Adv of 2014 A west of Idead on A, Daytona Basch Bart Adv of 2014 A west of Idead on A, Daytona Basch Bart Adv of 2014 A west of Idead on A, Daytona Basch Bart Adv of 2014 A west of Idead on A, Daytona Basch Bart Adv of 2014 A and Clyck Morri Nardward Clyck Dayton I Gasch, Daytona Basch Bart Adv of 1455 Andv of Clyck A, Daytona Basch Bart Adv J-155 Andv of Gasch, Orghona Basch Bart Adv J-155 Andv of Adv Adv, Morri Bart Adv Adv Adv Morri Bart Adv J-155 Andv of Adv Adv Morri Bart Adv J-155 Andv of Adv Adv, Morri Bart Adv J-155 Andv of Adv Adv, Morri Bart Adv J-155 Andv of Gasch, Orghona Basch Bart Adv J-155 Andv of Adv Adv, Daytona Basch Bart Adv J-155 Andv of Adv Adv, Daytona Basch Bart Adv J-155 Andv of Adv Adv, Daytona Basch Bart Adv J-155 Andv of Adv Adv, Daytona Basch Bart Adv J-155 Andv of Adv, Daytona Basch Bart Adv J-154 Adv Adv Adv Adv Advina Adv Adv Adv Adv Adv Adv Adv Adv Advina Adv Adv Adv Adv Adv Adv Adv Adv Adv Advina Adv Adv Adv Adv Adv Adv Adv Adv Adv Adv Adv	Programited building sha Professional affler site Professional affler site Connerval after Sciencessid after Generatid Development site Previousnical after Previousnical after Bandrofflere site Connerval after Bandrofflere site Commercial after Commercial after Commercial after Commercial after Commercial after Commercial after Commercial after Commercial after Development after	10 10 varies 313 50 50 50 50 50 50 50 50 50 50 50 50 50	\$12.00 \$14.60 \$22.00+150 TBD \$5.91 and \$12.00 \$5.00 and \$2.00 \$12.00 and \$2.00 \$12.00 and \$2.00 \$12.00 and \$2.00 \$13.00 and \$2.00 \$14.00 \$14.00 \$14.00 \$15.00 and \$2.00 \$15.00 and \$2.00 \$12.00 and \$2.00 \$10.00 and \$2.00 \$10.00 and \$2.00 \$10.00 and \$2.00 \$10.00 \$1	vp 16 72,000 sp. 6, 13, 33, 360 availab Lei 3 sp 0.46,000 sp. 7, 43, 145,000 and up 16 72,000 sp. 5, 333,33,200 availab Parl stedy 1095 See Fidel 107 NrA can be subdivided Commr Parcel Interfer Parcel Sets Parcel Sets Parcel Sets Parcel Sets Parcel Sets Parcel Sets Parcel Sets Parcel Sets Parcel Sets Parcel
83 34 85 87 88-18 90 90 97 97	59 40 61 62 63 64 66 80 81 81 81 81 81 81 91 92 92 93 94 95 99 99 99	Status ide of Williamson oroth of 7-11, Deytona Basah Bata ide of Williamson aront from ATC, Deytona Basah Bati ide of Williamson aront from ATC, Deytona Basah Sonthest corner Williamson & Rich Rang Road, Deytona Basah Bati ide of Williamson & Rich Rang Road, Deytona Basah Bati ide of Mission aront of right of Bang Road, Deytona Basah Marti ide of Mission aront of right of Bang Road, Deytona Basah Cornerstona Boulowerd, Deytona Basah Cornerstona Gruph Williamson, Deytona Dasah Bati ide of Clych Morri a gooth angehadri of Bre, Deytona Basah Bati ide of Liydh A west of Ideot from Chronon Rush Bati ide of Liydh A west of Ideot from Chronon Rush Bati ide of Liydh A west of Ideot from Chronon Rush Bati ide of Liydh A stor of Paraton Rush Deytona Basah Bati ide of Liydh A stor of Paraton Rush Bati ide of Liydh A stor of Rush Andrew Rush Bati ide of Liydh A stor of Rush Andrew Rush Bati ide of Liydh Andrew Rush A	Programited building sha Professional office site Professional office site Commercial also Commercial also Commercial also Commercial also Predivedurated also Predivedurated also Predivedurated also Predivedurated also Commercial also Prefessional office sites Destinational office sites Destinational office sites Destinational industrialization Commercial Industrialization Commercial Industrialization Commercial Industrialization Commercial Industrialization Commercial Industrialization Commercial Industrialization Commercial Industrialization Commercial Industrialization Commercial Industrialization Destinates park site Destinates park site	10 10 33 varias 31a 50 50 50 50 50 50 50 50 50 50 50 50 50	\$12.00 \$14.00 \$15.00 \$55.00 ml 12.00 \$55.00 ml 12.00 \$55.00 ml 12.00 ml 12 \$12.00 ml 12 \$12.00 ml 12 \$13.00 ml 12 \$13.00 ml 12 \$13.00 \$14.00 \$14.00 \$14.00 \$15.00 ml 12 \$12.00	vp 19 72,2000 sp. 2, 53,33,260 availab Lei 3 sp to 45,000 sp. 43,34,450 o and up 19 72,000 sp. 3,133,32,80 over Part seeby 2019 See Filad 107 NoA can be subdivided Corner Parael Interior Parael Interior Parael Sets Parael Sets Parael Sets Parael Sets Parael Sets Parael
83 34 85 87 88-18 90 90 97 97	59 40 61 62 63 64 65 66 65 80 80 80 80 80 80 80 91 91 91 92 99 94 99 95 101	Sachsan sonner of exising building, Deytona Boach Bast side of Williamson north of 7-11, Deytona Basch Bart side of Williamson a Russ Bonn ACC, Deytona Basch Sachsan conser Williamson & Rich Bang Boad, Deyten Beach Bart side of Williamson & Rich Bang Boad, Deyten Basch Bart side of Mission wate of sign F46, Deytona Basch Masso Commerce Park Commerce Boalt Stratege Basch Commerces Boaltweet, Deytona Basch Bart side of Clyde Morria appeals pack appeals Bart side of Clyde Morria appeals pack. Deytone Basch Bart side of LYGA west of Idead ond, Deytone Basch Bart side of LYGA was of al dead from of Primem Rulga Soch side of LHGA and Clyde Morria Narbard and Williamson Side North Deytone Basch Bart side of LHGA appears Basch. Deytone Basch Bart side of LHGA appears Basch Bart side of LHGA set of ATCL Deytones Basch Bart side of LHGA set of ATCL Deytones Basch Soch side Them Socie Socie Clyde Morris and Williamson, DB Basch	Programming building site Professional affice site Professional affice site Commercial affice site Commercial affice site Commercial affice Previous affice Previous affice site Commercial affice site Commercial affice site Professional Commercial affice Commercial Commercial affice Commercial Development affice sites Industry site of the Development affice Development affice D	10 10 33 varies 33 50 50 50 50 50 50 50 50 50 50 50 50 50	512.00 514.60 512.00-11.50 TED 55.50 and 12.00 55.50 and 12.00 512.00 and vg 512.00 and vg 512.00 and vg 513.50 514.50 514.50 514.50 514.50 512.00 and vg 512.00 and vg 513.00 and vg 51	vp 16 72,000 sp. 6, 13, 33, 360 availab Lei 3 sp 0.46,000 sp. 7, 43, 145,000 and up 16 72,000 sp. 5, 333,33,200 availab Parl stedy 1095 See Fidel 107 NrA can be subdivided Commr Parcel Interfer Parcel Sets Parcel Sets Parcel Sets Parcel Sets Parcel Sets Parcel Sets Parcel Sets Parcel Sets Parcel Sets Parcel
83 84 85 87 81-18 90 90 97 97	59 40 61 62 63 64 65 66 67 80 80 81 81 81 81 89 91 92 92 93 94 94 95 94 95 95 95 95 95 95 95 95 95 95 95 95 95	Statut skorer of existing building, Doytona Basah Statut skorer of Williamson north of 73-11, Doytona Basah 2014 Hill of Williamson ansate from ACC, Doytona Basah Stochmet conner Williamson & Rich Range Rade, Doytona Basah Bast skorer Williamson & Rich Range Rade, Doytona Basah Narth skorer Williamson & Rich Range Rade, Doytona Basah Marth Storer Print Storer Statut Commentan Bouliverski, Doytona Basah Commentan Bouliverski, Doytona Basah Stati skit of Clych Morinis opposita patka petkini offike, Doytona Basah Bast skit of Stati Stati Stati Stati Stati Stati Stati Stati Stati skit of Clych Morinis opposita patka petkini offike, Doytona Basah Bast skit of Li Stati	Programited building sha Professional affles site Professional affles site Commercial after Commercial after Previdences after Previdences after Previdences after Previdences after Previdences after Previdences after Prefessional office site Prefessional office site Desenserial Desenserial Detervisifies site Detervisifies site Detervisional office sites Detervisional	10 10 23 23 23 20 50 50 50 50 50 50 50 50 50 50 50 50 50	512.00 514.60 512.00-17.50 TBD 555 and 12.00 555 and 12.00 555 and 12.00 512.00 and 10 512.00 and 10 512.00 and 10 513.00 514.00 514.00 514.00 514.00 512.00 and 10 512.00 and 10 513.00 515.0	vp 19 72,2000 sp. 2, 53,33,260 availab Lei 3 sp to 45,000 sp. 43,34,450 o and up 19 72,000 sp. 3,133,32,80 over Part seeby 2019 See Filad 107 NoA can be subdivided Corner Parael Interior Parael Interior Parael Sets Parael Sets Parael Sets Parael Sets Parael Sets Parael
83 84 85 81=18 90 97 97 100	59 40 61 62 63 64 65 65 65 80 81 81 81 81 81 81 92 93 93 93 94 95 99 99 101 106	Sachhani sonner of exising building, Deytona Boach Bart Alle of Williamson north of 7-11, Deytona Barach 2014 Aller of Williamson actuat from ACC, Deytona Barach Sondheast conser Williamson & Rick Barge Road, Deytona Barach Bart Aller of Williamson & Rick Barge Road, Deytona Barach Part Side of Williamson & Rick Barge Road, Deytona Barach Marth Aller of Marine program (2014) Consensions Bouleverd, Deytona Barach Consensions Bouleverd, Deytona Barach Consensions Bouleverd, Deytona Barach Deriverston Bouleverd, Deytona Deach Deriverston Bouleverd, Deytona Deach Deriverston Bouleverd, Deytona Barach Deriverston Bouleverd (Barach, Deytona Barach Deriverston Grade North off Sado, Deytona Barach Deriverston Freiss Frems Zond north of roend, Deytona Barach Deriverston Sado Sado,	Programmind building sha Proflustional affiles site Proflustional affiles site Proflustional office site Commercial affiles Generated affiles Previnduatrial sha Commercial Provingence affiles Previnduatrial sha Class 7A' office sites Class 7A' office sites Proflustoard Crites site Class 7A' office sites Proflustoard Crites site Commercial Profusional Commercial Proflustical Commercial States Presetties Commercial States Commercial States Commercial States Commercial States Commercial States Commercial States Destingence site Commercial States Destingence site Destingence site Destingence site Destingence site Proflustoard States Destingence site Proflustoard States Destingence site Proflustoard site Profl	19 10 20 20 20 20 20 20 20 20 20 20 20 20 20	312.00 314.60 512.00-1150 TED 55.50 and 12.00 55.50 and 12.00 512.00 and vg 512.00 and vg 512.00 and vg 512.00 and vg 513.50 514.00 514.00 512.00 and vg 512.00 and vg 513.00 and vg 513.	vp 19 72,2000 sp. 2 53,533,280 availab Lei 3 sp to 45,000 sp. 2,433,484,800 avail 19 19 72,000 sp. 2,433,484,800 avail Parl weby 1999 See Filed 107 Not can be subdivided Corner Parad Interior Parad Interior Parad Sets Parade Sets Parade Sets Parade
83 84 85 88–18 90 97 97	39 40 61 62 63 64 65 66 67 80 80 81 81 81 81 89 91 92 92 93 94 99 94 99 99 99 90 90 90 90 90 90 90 90 90 90	Statut der et Villamenn noch ef 2-11, Deptona Basch Batt side ef Willamenn noch ef 2-11, Deptona Basch Batt side ef Willamenn an Erin ArcC, Deptona Basch Batt side ef Willamenn an Erin Arage Road, Deptona Basch Batt side af Willamenn an Erin Arage Road, Deptona Basch Batt side af Willamenn an Erin Arage Road, Deptona Basch Mark side af Willamenn an Erin Arage Road, Deptona Basch Mark side af Willamenn an Erin Arage Road, Deptona Basch Comentana Bouleverd, Deptona Basch Batt side of Cliph Morin opposite gate, Deptona Basch Batt side of Cliph Morin opposite gate, Deptona Basch Batt side of Cliph Morin opposite gate, Deptona Basch Batt side of Liph Arage Nather of Bound Bouch and Branch Arage Arage Basch Batt side of Liph Arage Cliph Morin Norther Gamer of Liph Arage Arage Basch Batt side of Liph Arage Arage Arage Basch Batt side of Liph Arage Arage Arage Basch Batt side of Liph Arage Cliph Morin Norther Gamer of Liph Arage Basch Batt side of Liph Arage Cliph Arage Basch Batt side of Liph Arage Arage Basch Batt side	Programming building plus Professional office site Professional office site Commencial attes Commencial attes Commencial attes Commencial attes Commencial attes Predividuation attes Professional office sites Commencial Attes Professional office sites Professional office sites Commencial Moderate attes Destination attes Des	10 10 23 23 23 20 50 50 50 50 50 50 50 50 50 50 50 50 50	\$31.00           \$31.60           \$31.60           \$32.00.17.50           \$32.00.00.47           \$35.00.00.47           \$32.00.00.47           \$32.00.00.47           \$32.00.00.47           \$32.00.00.47           \$32.00.00.47           \$32.00.00.47           \$32.00.00.47           \$32.00.00.47           \$32.00.00.47           \$33.50           \$34.59           \$33.50           \$31.00      \$31.00 <tr< td=""><td>vp 19 72,2000 sp. 2 8,3433,246,400 exclutions Led 3 up to 44,000 ep. 4, -53,446,400 exclutions up to 72,000 sp. 2, -53,353,300 events Part weeky gibts See Filed 107 NAA can be subdivided Correar Parcel Interior Parcel Interior Parcel 2 parcels Platted Sets Parceling Need Avenue to closest this size Sets Parceling</td></tr<>	vp 19 72,2000 sp. 2 8,3433,246,400 exclutions Led 3 up to 44,000 ep. 4, -53,446,400 exclutions up to 72,000 sp. 2, -53,353,300 events Part weeky gibts See Filed 107 NAA can be subdivided Correar Parcel Interior Parcel Interior Parcel 2 parcels Platted Sets Parceling Need Avenue to closest this size Sets Parceling
53 54 83 57 35-33 90 90 90	59 40 61 62 63 64 65 65 67 69 80 81 81 81 81 81 81 81 81 81 81 81 81 81	Sachhani sonner of exising building, Deytona Boach Bart Alle of Williamson north of 7-11, Deytona Barach 2014 Aller of Williamson actuat from ACC, Deytona Barach Sondheast conser Williamson & Rick Barge Road, Deytona Barach Bart Aller of Williamson & Rick Barge Road, Deytona Barach Part Side of Williamson & Rick Barge Road, Deytona Barach Marth Aller of Marine program (2014) Consensions Bouleverd, Deytona Barach Consensions Bouleverd, Deytona Barach Consensions Bouleverd, Deytona Barach Deriverston Bouleverd, Deytona Deach Deriverston Bouleverd, Deytona Deach Deriverston Bouleverd, Deytona Barach Deriverston Bouleverd (Barach, Deytona Barach Deriverston Grade North off Sado, Deytona Barach Deriverston Freiss Frems Zond north of roend, Deytona Barach Deriverston Sado Sado,	Programmind building sha Proflustional affiles site Proflustional affiles site Proflustional office site Commercial affiles Generated affiles Previnduatrial sha Commercial Provingence affiles Previnduatrial sha Class 7A' office sites Class 7A' office sites Proflustoard Crites site Class 7A' office sites Proflustoard Crites site Commercial Profusional Commercial Proflustical Commercial States Presetties Commercial States Commercial States Commercial States Commercial States Commercial States Commercial States Destingence site Commercial States Destingence site Destingence site Destingence site Destingence site Proflustoard States Destingence site Proflustoard States Destingence site Proflustoard site Profl	10 10 10 23 varias 23 4 20 20 20 20 20 20 20 20 20 20 20 20 20	312.00 314.60 512.00-1150 TED 55.50 and 12.00 55.50 and 12.00 512.00 and vg 512.00 and vg 512.00 and vg 512.00 and vg 513.50 514.00 514.00 512.00 and vg 512.00 and vg 513.00 and vg 513.	vp in 72,000 ap, 2 31,832,830 metabo Lei 3 agi o 46,000 ap, 4-30,444,800 apdi agi to 72,000 ap, 2 3,833,340 metabo Parl seeby gibts See Filed 107 N-A can be subdivided Corner Parad Interior Parad Interior Parad Sets Parade Sets Parade Sets Parade

djugments are made for all wedland acres - \$10,000 per acre. All prices are subject to change or withdrawl at any time without notice.

Indigo Commercial Realty P.O. Sox 10809 Daytona Beach, PL 32120 Phone 368 274-2202 Fax 388 274-1223 4

firobyn/excel/map and sign numbers



## CONSOLIDATED-TOMOKA LAND CO.



Date: November 14, 2006

To: John C. Adams, Jr. Bob D. Allen Gerald L. DeGood James E. Gardner Byron E. Hodnett Robert F. Lloyd John C. Myers, III William J. Voges

From: William H. McMunn

Subject:: Volusia County Charter Amendments

The voters in Volusia County resoundingly defeated six of the seven proposed County Charter Amendments. The only amendment to pass was the school planning amendment, which requires that adequate public schools be planned and constructed prior to any impact of increased density caused by any future rezoning or comprehensive plan changes.

At the current time, there is a surplus of classroom space in several elementary, middle, and high schools serving our lands. Our recent donation of a site for a new elementary school west of I-95 will create additional capacity, and for the foreseeable future our lands should not be negatively impacted by this charter amendment.

The two amendments (# 3 and #7), which were supported by the slow growth/ no growth advocates and which could have negatively affected our 3,000 acres adjacent to SR 40 by giving the County planning superiority over the desires of the City of Daytona Beach, were both soundly defeated.

The Company contributed a total of \$25,000 to a "vote no" PAC to help defeat all of the amendments. The cities and other business interests contributed over \$250,000 to the overall campaign. Had these amendments passed, CTLC would have faced additional delays and significant legal expense in challenging their legality.

If you have any questions, please do not hesitate to call me.

cc: Bruce W. Teeters Robert F. Apgar, Esq.

FACORPORATE/DIRECTOR/Memo Charter Amendments.wpd

QUESTION 15 Exhibit J

### ADMINISTRATION

### PROCEDURES

### RECORD RETENTION GUIDELINES Date: September 1990

Revised: January 2008

With our limited storage and filing space, it is necessary to periodically review all files, reports, etc. to decide which records can be destroyed, which must be kept, and which files can be transferred to storage.

Below is a retention schedule for old records to be used as a guide. For items not shown on the list, contact Vice President of Administration, who will research and establish retention period in coordination with the Accounting Department.

### TYPE OF RECORD

### RETENTION PERIOD (YEARS)

### ACCOUNTING/FINANCIAL

Accounts Payable	7
Accounts Payable P & E	Permanent
Auditors' Reports	Permanent
Balance Sheets	Permanent
Bank Deposits Slips	3
Bank Statements	7
Budgets	3
Budget Comparison	7
Canceled Checks*	
General	7
Payroll	7 + current
Purchase of Property*	Permanent
Special Contracts*	Permanent
Taxes (payroll related)	7
Taxes (income)	Permanent
* (Special or important payments should be	
kept with specific transactions)	

# kept with specific transactions)

Cash Disbursements Journals	
4	
Cash Receipts Journal Voucher	
Charitable Contributions	
Contracts-Purchases and Sales	

7, then permanent beginning 1997 Permanent 7 7 then permanent beginning1997

·

.

Daily Work Vouchers (backup for folios)	1
Depreciation Records/Asset Lists	Permanent
Financial Statements (Internal)	
Internal Annual ( 2 copies of December)	Permanent
Internal Monthly JanNov	7
Keep current two years in files -	
(Annual Reports only)	
Interim (monthly) 2 copies	
Citrus - August and December	Permanent
Form 1099's	7
General Ledger	Permanent
Income Statements	Permanent
Invoices	
Sales tickets and cash register tapes	3
Company Purchases (merchandise)	7
Company Purchases (permanent assets)	7
Journal entries/Vouchers (Backup for G/L)	7, then permanent
	beginning 1997
Journal Proof Listing	1
Last Year Comparisons	7
Leases (Bxpired)	<ol><li>after expiration, unless</li></ol>
	litigation issues
Mileage Logs (Company Vehicles)	5
Payroll	
Attendance Records	6
Checks, payroll	
Canceled	7
Voided	2
Earnings Records	
Annual Earnings Files - Year End	Permanent
Quarterly	7
Paycheck Registers	7
Salary and Wage Changes	7 + current
Time Cards	3
W-2, W-3	7
W-4 - Employee withholding	7
Worksheets, Payroll	5
Property Appraisals by Outside Appraisers	10
Property Records	7

.

.

SEC Form 10K	Permanent
Sec Form 10Q	Permanent
Tax Return	Permanent

CITRU	US (sold 4/99)
Citrus	Supplement Reports
Journa	I Vouchers

CORPORATE RECORDS

Annual Report Filings
Annual Reports, 10-Q, 10K, and Proxies
Articles of Incorporation
Bylaws
Capital Stocks and Bonds Records
Charters
Contracts and Agreements
(Government construction, partnership,
employment, labor, etc.)
Copyrights and Trademark Registration
Corporate Seals
Court Suits
Deeds
Directors Reports - Internal for Meetings
Dividends Paid Register
Fictitious Names Information, Filing, Etc
General Correspondence
Historical Records, Pictures
Incorporation Records and Amendments
Legal Correspondence
Minute Books
Minutes of Meetings - Directors & Committees
Mortgages and Note Agreements

Patent Trademark and Copyright Registration	Pe
Records of Liquidation of Subsidiaries	Pe
Reorganization Records	Pe
Report to Shareholders (Keep min. 2)	Pe
Shareholders Lists for Annual Meeting	3
Shareholders	
Correspondence, Misc	3
Indemnity bonds or Proofs of Transfer	Pe

Permanent Permanent

Permanent 7, then permanent beginning 1997

- Permanent Permanent Permanent Permanent Permanent Permanent
- Permanent Permanent Permanent 5 (after final settlement) Permanent 3 Permanent Permanent 3 Permanent Permanent Permanent Permanent Permanent Permanent

ermanent ermanent ermanent ermanent

Permanent

Proxy Tabulations	5
Proxies - Voted	5
Stock Certificates - Canceled	Permanent
Stock Records (Transfers and shareholders)	Permanent
Stock Repurchase Plan(s)	Permanent
Brook reputorition a sun (c)	

INSURANCE

.

.

SURANCE	
Accident Reports and Claims (settled)	7
Employee Group Insurance Claim Files	3 yrs. after termination
Fire Inspection Reports	7
Form 5500 Reports	7
Group Disability Records	7
Group Medical Insurance - Enrollment Cards	6 (after canceled)
Insurance Certificates (Rental Properties)	4
Insurance Group Plans	2 years after termination
Insurance Policies (Expired)	3
Settled Insurance Claims	3
Unemployment Compensation Insurance	5
Workers' Compensation Claims	10
Cases closed and inactive other than	
back injuries	2 1/2
-	

## OTHER.

AMEX Monthly Statistical Reports Correspondence Files - Departmental
Material Safety Data Sheets (MSDS)
OSHA Form No. 300 (Log and Summary of
Occupational Injuries and Illness)
OSHA Form No. 300A (annual Occupational
Injuries and Illnesses Survey by
Calendar year)
Tenant Files
Zoning Variance Application Notice &
Correspondence

m

5 (Keep annual summary log) Department Manager's discretion 30 (after chemical stopped being used)

5 3 (after termination of lease or sale of property)

3

### PENSION/401-K

.

51014/401-1	
Actuarial Reports	Permanent
Employee Pension Records (Individual Files)	Permanent
Financial Statements	Permanent
Form 5500 Reports	7
IRS Approval (Determination) Letters	Permanent
Legal Correspondence	Permanent
Pension Benefit Guaranty Corp. (PBGC)	
Annual Reports	7
Pension Correspondence	Permanent
Pension/Profit Sharing Information Returns	Permanent
Plan and Trust Agreement & all Amendments	Permanent
Summary Plan Descriptions	Permanent

PERSONNEL

(D)	
	Application for Employment (not hired)
	Employee Benefit Plans
	Employee Personnel Card/Earnings Record
	Evaluations
	I-9 Forms (Employment Eligibility Verification)
	Lawsuits Discrimination Claims (ADEA,
	Americans with Disabilities, Title VII, etc.)
	Personnel Files

## TAXES

Delaware Franchise Returns	Permanent
Tax Returns and Canceled Checks	
(federal, state, and local)	Permanent
Intangible Property Tax Returns	7
Payroll Tax Returns	7
Personal Property Tax Returns	7
Sales and Use Tax Returns	Permanent
Tax Bills - Real Property	10
(to prove title if necessary and to protect warranties given by the company in conveying its lands)	

2 (after termination of plan) Permanent 2 3 (after employment ends)

3 (after settlement) 3 (after termination)

(M)

1

FACORPORATE/Manuals & Procedures/Procedures/Record Retention.wpd



Consolidated-Tomeka Land Co. 1530 Cornerstone Blvd., Ste. 100 (32117) P.O. Box 10809 Daytona Beach, Florida 32120-0809 (386) 274-2202 (386) 274-1223 Pacsimile E-mail:CTLC@consolidatedtomoka.com

FEDERAL EXPRESS

October 24, 2008

Mr. David J. Winters Wintergreen Advisers, LLC 333 Route 46 West, Suite 204 Mountain Lakes, NJ 07046

Dear Mr. Winters:

As you are aware, we currently have a vacancy on our Board of Directors. Because you are one of the Company's major shareholders and you have previously recommended prospective candidates to the Board, we wanted to request your input regarding the candidates for filling this vacancy.

The Governance Committee has interviewed and vetted two very qualified candidates, one of whom you know and have recommended to us and another with a background in real estate land use law and public policy, and who has served in several high level positions under two Governors of Florida.

During the Board's discussion of these two candidates at our October Board meeting, the Board decided that the Governance Committee should solicit your input on the qualifications and suitability of these two candidates. The members of the Governance Committee would welcome the opportunity to discuss the two candidates with you.

At your earliest convenience, please let me know if you would be interested in participating in such a discussion with our Committee and when would be a convenient time to meet. I can be reached at (386) 451-6099 and welcome your call.

Sincerely, Jull visi

William H. Davison Chairman, Governance Committee

cc: Board of Directors of Consolidated-Tomoka Land Co.

FACORPORATE/WINTERGREEN/Board Vacancy.doc

WINTERGREEN

October 29, 2008

### VIA FEDERAL EXPRESS

Mr. William H. McMunn President and CBO Mr. William H. Davison Chairman, Governance Committee Consolidated-Torinoka Land Co. 1530 Cornerstone Boulevard, Suite 100 Daytona Beach, FL 32117

### Dear Messrs. McMunn and Davison:

We are in receipt of Mr. McMunn's letter dated October 17, 2008 and Mr. Davison's dated October 24, 2008, each addressed to me.

Mr. Davison's letter refers to the vacancy on CTO's board of directors. As you are aware, this vacancy was created by the retirement of Bob Allen effective April 23, 2008. Although Wintergreen Advisers, LLC proposed three candidates for directors in February, 2008, and formally nominated one candidate and two substitutes for this vacancy in May, 2008, CTO has not filled this board seat in the six months since it became vacant. While we appreciate CTO soliciting our opinion regarding this board vacancy, we believe that all shareholders would have benefited had the vacancy been filled in a more timely manner.

As requested by both of you in your letters, representatives of Wintergreen are prepared to meet with CTO management to discuss the board vacancy and other issues affecting CTO. In order to prepare for the discussion regarding the board vacancy, we request that you send us information regarding the two candidates for the board vacancy. The information should consist of all information the Governance Committee has considered, including, but not limited to, any questionnaires completed by the candidates, the candidates CV's, and descriptions of any business or other relationships between the candidates and the directors or officers of CTO. Wintergreen agrees to hold this information in cohfidence.

Wintergreen Advisers, LLC 1 333 Route 46 West 1 Suite 2041 Mountain Lakes, NJ 07046

Mr. William H. McMunn Mr. William H. Davison October 29, 2008 Page 2

1

۹.,

Representatives of Wintergreen are available to meet with you by teleconference on November  $5^{th}$  at 1pm or November  $13^{th}$  at 1pm. Please let me know if representatives of CTO will be available on either of those dates. Thank you.

Sincerely yours,

Danil ) Toris

David J. Winters, CEO Wintergreen Advisers, LLC Consolidated Tomoka Consolidated-Tomoka Land Co. 1850 Cornectione Blvd., Ste. 100 (32117) P.O. Bez (1009) Daytona Beach, Flarida 33120-0809 (386) 274-1223 Incelmile B-mulliCTLC@consolidatedformoka.com

Mr. David J. Winters 333 Route 46, 2nd Floor Mountain Lakos, NJ 07046

Re: Information Requested on Consolidated Tomoka Board Candidates

Dear Mr. Winters,

Baclosed please find information on the two board candidates, Dianne Neal, and Linda Loomis Shelley.

You have also inquired about relationships between the candidates and directors or officers of Consolidated. Prior to the vetting process, no board member or officer of Consolidated had any business or other relationships with Ms. Neal. Prior to the vetting process, no board member other than Mr. Myers and Mr. McMunn had any business, or other relationship with Ms. Shelley.

Mr. Myers' family trust owns a tract of land near Jacksonville, FL and Mr. Myers used the services of Ms. Shelley on several occasions on land use issues. Mr. Myers was very impressed with Ms. Shelley over the course of her representation of the trust. Based on that experience and her background, Mr. Myers decided to nominate her as a board candidate. Mr. McMunn met once with Ms. Shelley on Company business many years ago during her tenure as the Scoretary of the Department of Community Affairs.

After receipt of your letter, management polled the officers to determine if there were other relationships with Ms. Noal or Ms. Shelley or Powler, White. As a result of that inquiry, I have been advised that several years ego, a purchaser of Company property requested the Company use the services of Jake Varn, a partner in Fowler, White, to assist in obtaining a permit from the U.S. Army Corps of Engineers because he had a good relationship with the head of the office handling that permit. As part of that joint offort, the Company paid a fee to Fowler, White. To the best of our knowledge, Ms. Shelley was not involved in that matter. Also, about five years our General Counsel, Mr. Apgar, served on a countywide water committee (not directly related to the Company's busines) that used the services of Jake Varn, of Fowler White and Ms. Shelley participated in a few of the meetings.

Both candidates are aware that we will be discussing their candidacy with you. We look forward to a productive teleconference on November 5, 2008 at 1:00 p.m.

. . \*

Sincerely, Ul 0 bor

William H. Davison Chairman, Governance Committee

WHD/rhb

.. Linda Crisp

4

 From:
 Linda Crisp

 Sent:
 Tuesday, November 11, 2008 3:14 PM

 To:
 'Cohemour, Liz'

 Subject:
 Agreement

 Importance:
 High

 Attachments:
 Settlement and Standstill Agreement (2).DOC

Per the request of our two lead directors, Jay Adams and Bill Voges, attached is a draft of the Settlement and Standstill Agreement discussed in your conference call today.

Also, Bill Davison, Chairman of the Governance Committee, is planning to call your two suggested candidates, Adolfo Henriques and Frank O'Connor. Please advise if you have contacted them.

Thanks.

Cc: Jay Adams Bill Voges

Linda Crisp Vice President & Corporate Secretary Consolidated-Tomoka Land Co. 1530 Conversione Blod., Snile 100 Daytona Deach FL 32117 Phone: (386) 274-2202 Foc: (386) 274-1223

THE INFORMATION CONTAINED IN THIS TRANSMISSION IS PRIVILEGED AND CONFIDENTIAL INFORMATION THAT IS INTENDED ONLY FOR THE USE OF THE INDIVIDUAL OR INDIVIDUALS SET FORTH HEREIN (THE "INTENDED RECIPIENT"). IF YOU ARE NOT AN INTENDED RECIPIENT, YOU ARE HEREBY NOTIFIED THAT ANY DISTRIBUTION OR COPYING OF THIS COMMUNICATION IS STRICTLY PROHIBITED. IF YOU HAVE RECEIVED THIS TRANSMISSION IN ERROR, PLEASE IMMEDIATELY REPLY TO THE SENDER THAT YOU HAVE RECEIVED THIS COMMUNICATION AND THEN DELETE THE TRANSMISSION. THANK YOU.

11/11/2008

### DRAFT

# SETTLEMENT AND STANDSTILL AGREEMENT

This Settlement and Standstill Agreement (as hereinafter defined, this "Agreement"), is made and entered into as of November \_\_\_\_\_, 2008, by and among Consolidated-Tomoka Land Co., a Florida corporation (the "Company"), and the following parties (each individually a "Wintergreen Investor" and collectively the "Wintergreen Investors"): Wintergreen Advisers, LLC, a Delaware limited liability company; Wintergreen Fund, Inc., a Maryland corporation; and Wintergreen Partners Fund, LP, a Delaware limited partnership.

### Preambles

A. The Wintergreen Investors have filed a Form 13D with the SEC, as amended from time to time, that reflects that the Wintergreen Investors beneficially own, in the aggregate, 1,481,474 shares of the Company's outstanding common stock, par value \$1.00 per share (the "Company Common Stock"), representing approximately 25.9% of the outstanding Company Common Stock.

B. The Wintergreen Investors have previously nominated Dianne Neal as a candidate for membership on the Company's Board of Directors (the "Board") to fill the vacancy created by the retirement of Bob D. Allen from the Board.

C. The Company is willing to undertake changes to the composition of the Board as set forth herein.

D. The Wintergreen Investors have previously made demands to inspect and copy certain of the Company's books and records pursuant to the Florida Business Corporation Act (the "Inspection Request").

B. The Wintergreen Investors and the Company have agreed that it is in their mutual interests to enter into this Agreement.

In consideration of the premises and the mutual covenants herein contained and other good and valuable consideration, the receipt and sufficiency of which are hereby acknowledged, the parties hereby agree as follows:

#### Terms

<u>Definitions</u>. For the proposes of this Agreement:

(a) "Affiliate" has the meaning set forth in Rule 12b-2 promulgated by the SEC under the Securities Exchange Act of 1934, as amended (the "Exchange Act").

(b) "Associate" has the meaning set forth in Rule 12b-2 promulgated by the SEC under the Exchange Act.

(c) "SEC" means the Securities and Exchange Commission or any successor cv.

agency.

J.

2. Board Composition and Related Matters.

(a) Promptly after execution of this Agreement, the Company agrees that the Board will appoint Dianne Neal ("Neal") to the Board to fill the current vacancy on the Board and include Neal in the Board's slate of nominees for election as a member of the Board at the Company's 2009 Annual Meeting of Shareholders (the "2009 Annual Meeting") to serve in the class of directors with terms ending in 2012.

(b) The Company will include an additional nominee proposed in writing by the Wintergreen Investors (the "Additional Nominee" and, together with Neal, the "Wintergreen Nominees") in the Board's slate of nominees for election as a member of the Board at the 2009 Annual Meeting to serve in the class of directors with terms ending in 2012. The Company expects that one of the current directors in such class will retire effective as of the 2009 Annual Meeting, but in any event will include the Additional Nominee in such slate; provided, however, that the Additional Nominee will (i) be "independent" under the rules of the NYSE Alternext/American Stock Exchange, (ii) provide all information required of shareholder nominees as set forth in the Company's proxy statement filed with the SEC and (iii) provide such further information as reasonably requested by the Board's Corporate Governance Committee (the "Governance Committee") to determine the qualifications and independence of such Additional Nominee. In the event that Governance Committee determines that the Additional Nominee has not complied with the foregoing, the Wintergreen Investors shall be entitled to propose a substitute Additional Nominee pursuant to this Section 2(b).

(c) The Company will use its reasonable best efforts to cause the election of the Wintergreen Nominees at the 2009 Annual Meeting, including, without limitation, recommending that the Company's shareholders vote in favor of the election of the Wintergreen Nominees at the 2009 Annual Meeting and voting the shares of Company Common Stock represented by all proxies granted by shareholders in connection with the solicitation of proxies by the Board in connection with the 2009 Annual Meeting in favor of the Wintergreen Nominees, except for such proxies that specifically indicate a vote to withhold authority with respect to either such nominee. Neither the Board nor the Company shall take any position, make any statements or take any action inconsistent with such recommendation.

(d) Subject to the inclusion of the Wintergreen Nominces in the Board's slate of nominees for election as directors of the Company at the 2009 Annual Meeting, the Wintergreen Investors agree to vote in favor of the Board's slate of nominees for election as directors of the Company at the 2009 Annual Meeting.

(c) In the event that either Wintergreen Nominee shall resign prior to the expiration of the term for which he or she is elected to serve on the Board, then subject to Section 2(g) below, the Wintergreen Investors shall have the right to nominate for appointment by the Board a replacement solely to serve the remainder of such Wintergreen Nominee's term on the Board (subject to applicable law). Such nominee will (i) be "independent" under the rules of the NYSE Alternext/American Stock Exchange, (ii) provide all information required of shareholder nominees as set forth in the Company's proxy statement filed with the SBC and (iii) provide such further information as reasonably requested by the Board's Corporate Governance Committee to determine the qualifications and independence of such nominee. The appointment of such nominee shall be subject to the reasonable approval of the Board. All references in this

Agreement to the Wintergreen Nominees shall also be deemed to mean such persons as may be appointed a member of the Board pursuant to this Section 2(c).

(f) During the Standstill Period, the Company will not increase the size of the Board without the prior written consent of the Wintergreen Investors.

If at any time during the Standstill Period the Wintergreen Investors fail to (g) beneficially own at least 20% of the outstanding Company Common Stock (as adjusted for reverse stock splits, stock splits and stock dividends), one of the Wintergreen Nominees (who shall be identified in writing by the Wintergreen Investors within five days of written notice by the Company or, if not identified within such five-day period, by the Board) will promptly tender his or her resignation to the Board, and Wintergreen Investors shall no longer be entitled nominate a replacement as set forth in Section 2(e) above. If at any time during the Standstill Period the Wintergreen Investors fail to beneficially own at least 10.5% of the outstanding Company Common Stock (as adjusted for reverse stock splits, stock splits and stock dividends), the remaining Wintergreen Nominee will promptly tender his or her resignation to the Board, and Wintergreen Investors shall no longer be entitled nominate a replacement as set forth in Section 2(e) above. In furtherance of this Section 2(g), the Wintergreen Investors will promptly provide written notification to the Company at such time that they fail to beneficially own either of the threshold percentages of outstanding Company Common Stock set forth herein, and each Wintergreen Nominee will deliver an irrevocable conditional resignation as a director to the Board pursuant to this Section 2(g) at the time of his or her election to the Board.

(h) During the Standstill Period, the Company will not make, or cause to be made, any statement or announcement that relates to and constitutes an ad hominem attack on, or relates to and otherwise disparages, any of the Wintergreen Investors, any of their officers, directors, partners or members or any person who has served as an officer, director, partner or member of any of the Wintergreen Investors: (i) in any document or report filed with or furnished to the SEC or any other governmental agency, (ii) in any press release or other publicly available format (including on the Internet), (iii) to any journalist or member of the media (including without limitation, in a television, radio, newspaper or magazine interview) or (iv) in any letter or other communication to or with any shareholder of the Company.

3. <u>Standstill Period</u>. Each Wintergreen Investor agrees that, beginning as of the date hereof and continuing until the date that is 30 days before the last date on which a shareholder of the Company may submit nominations for the Board in connection with the 2012 Annual Meeting of Shareholders (the "Standstill Period"), neither it nor any of its Affiliates or Associates will, directly or indirectly, in any manner, without the prior written consent of the Board specifically expressed in a written resolution adopted by a majority vote of the entire Board:

(a) effect or seek to effect (including, without limitation, by entering into any discussions, negotiations, agreements or understandings), offer or propose (whether publicly or otherwise) to effect, or cause or participate in, or in way knowingly assist or facilitate any other person to effect or seek, offer or propose to effect any (i) tender offer or exchange offer, merger, acquisition or other business combination involving the Company or any of its subsidiaries; (ii) any form of business combination or acquisition or other transaction relating to a material amount of assets or securities of the Company or any of its subsidiaries or (iii) any form of

restructuring, recapitalization or similar transaction with respect to the Company or any of its subsidiaries;

(b) acquire, offer or propose to acquire any voting securities (or beneficial ownership thereof), or rights or options to acquire any voting securities (or beneficial ownership thereof) of the Company if after any such case, immediately after the taking of such action the Wintergreen Investors, together with its respective Affiliates, would in the aggregate, beneficially own more than 1,500,000 shares of Company Common Stock (as adjusted for reverse stock splits, stock splits, and stock dividends)';

(c) engage in any solicitation of proxies or consents to vote any voting securities of the Company in opposition to the recommendation of the Board with respect to any matter, including the election of directors;

(d) knowingly seek to influence any person with respect to the voting of any securities of the Company in opposition to the recommendation of the Board with respect to any matter, including but not limited to the election of members of the Board, unless requested to do so by the Company;

(c) otherwise act, alone or in concert with others, to knowingly seek to control
or influence the Board or the management or policies of the Company;

(f) otherwise act, alone or in concert with others, to seek to control the Board or initiate or take any action to obtain representation on the Board, or seek the removal of any director from the Board;

 (g) take any action to seek to amend any provision of the Company's Articles of Incorporation or Bylaws, as amended and restated, except as may be approved by the Board;

 (h) grant any proxy rights with respect to the Common Stock to any person not designated by the Company;

(i) call or seek to have called any meeting of the shareholders of the

Company;

(j) propose any matter for submission to a vote of the shareholders of the

Company;

 (k) vote for any matter submitted to a vote of the shareholders that is proposed by any third party;

 make any demand to inspect the books and records of the Company or demand a copy of the Company's list of shareholders, including pursuant to any statutory rights the Wintergreen Investors may have;

 (m) execute any written consents, waiver or demand with respect to the Common Stock;

(n) unless required by law, make or issue or cause to be made or issued any public disclosure, announcement or statement (including without limitation the filing of any document with the SEC or any other governmental agency or any disclosure to any journalist, member of the media or securities analyst) (i) in support of any proxy solicitation other than a proxy solicitation by the Company, (ii) concerning any matter described in (a) through (k) above, or (iii) negatively commenting upon the Company, including the Company's management, the Board and the Company's strategy, business plan or corporate activities;

(o) make, or cause to be made, any statement or announcement that relates to and constitutes an ad hominem attack on, or relates to and otherwise disparages, the Company, its officers or its directors or any person who has served as an officer or director of the Company on or following the date of this Agreement: (i) in any document or report filed with or furnished to the SEC or any other governmental agency, (ii) in any press release or other publicly available format (including on the Internet), (iii) to any journalist or member of the media (including without limitation, in a television, radio, newspaper or magazine interview) or (iv) in any letter or other communication to or with any shareholder of the Company;

 (p) request the Company to amend, waive or terminate any provision of this Agreement (including this sentence);

(q) enter into any agreements with any third party with respect to any of the foregoing or take any action which might force the Company to make a public announcement regarding any of the foregoing; or

 (r) form, join or in any way participate in a "group" (as defined in Section 13(d)(3) of the Exchange Act) for or in connection with any of the foregoing purposes.

4. <u>Voting</u>. During the Standstill Period, the Wintergreen Investors will cause all shares of Company Common Stock for which they have the right to vote as of the record date for any meeting of shareholders to be present for quorum purposes at such meeting and to be voted at any such meeting for the election of directors in the manner recommended by the Board.

 <u>Representations and Warranties of the Company</u>. The Company represents and warrants to the Wintergreen Investors that:

(a) the Company's execution, delivery and performance of this Agreement has been approved by the Board and does not violate its Articles of Incorporation, its Bylaws or any agreement to which it is a party; and

(b) this Agreement constitutes the Company's valid and binding obligation, enforceable against it in accordance with the terms thereof.

 <u>Representations and Warrantics of the Wintergreen Investors</u>. Each of the Wintergreen Investors represents and warrants to the Company that:

(a) its execution, delivery and performance of this Agreement has been approved by its respective general partner, managing member, board of directors, trustee or other governing body or authority, as the case may be, and does not violate its respective organizational or constituent document or any agreement to which it is a party;

(b) this Agreement constitutes its valid and binding obligation, enforceable against it in accordance with the terms thereof; and

(c) Preamble A to this Agreement is a true statement of the aggregate number of shares of Company Common Stock beneficially owned by the Wintergreen Investors.

7. Inspection Request. To the extent that any matters remain outstanding under the Inspection Request, the Wintergreen Investors hereby irrevocably withdraws the Inspection Request. The Wintergreen Investors acknowledge that (a) the Confidentiality Agreement between the Company and Wintergreen Advisers, LLC dated as of June 10, 2008 will continue in full force and effect and (b) any "litigation hold" instituted by the Company in connection with the Inspection Request is terminated.

8. <u>Publicity</u>. The Company and the Wintergreen Investors shall announce this Agreement and the material terms hereof by means of a mutually acceptable joint press release as soon as practicable on or after the date hereof. Any press release to be issued by the Wintergreen Investors relating to the matter covered by this Agreement shall be provided prior to issuance to the Company for the Company's review and approval. Following the date of the execution of this Agreement, neither the Company nor its officers and directors on the one hand or the Wintergreen Investors nor their principals on the other hand shall make any further negative or disparaging remarks about the other.

 <u>Mutual Releases</u>. Upon the execution of this Agreement, the Company and the Wintergreen Investors hereby agree to mutual releases as follows:

(a) The Company hereby releases and discharges all claims against the Wintergreen Investors and their Affiliates and Associates whether known or unknown, arising prior to the date of the execution of this Agreement.

(b) The Wintergreen Investors hereby release and discharge all claims against the Company and its Affiliates, Associates, officers, directors, agents and counsel, whether known or unknown, arising prior to the date of the execution of this Agreement, including any claims arising out of the Inspection Request

10. <u>Remedies</u>. In addition to any other remedy to which a party may be entitled in the event of a breach of this Agreement, each party agrees that the other parties shall be entitled to equitable relief, including injunctive relief, without the necessity of posting a bond and that such party shall not oppose the granting of such relief.

11. <u>Governing Law; Courts</u>. This Agreement shall be governed, construed and enforced in accordance with the laws of the State of Florida. Any action to construe or enforce this Agreement shall be brought in the appropriate court in Volusia County, Florida or in the United States District Court for the Middle District of Florida, Orlando Division.

12. <u>Costs and Expenses of Enforcement</u>. If any action shall be commenced for the purpose of construing or enforcing this Agreement, the prevailing party in such action shall be entitled to recover from the non-prevailing party, in addition to any proper damages or injunctive relief, all costs, expenses and reasonable attorneys' and paralegals' fees incurred by the

prevailing party in connection with such proceeding and any associated appellate, administrative or bankruptcy proceeding relating thereto.

13. <u>Parties in Interest</u>. This Agreement shall inure to the benefit of and be binding upon the parties hereto and their successors and assigns.

14. <u>Entire Agreement and Amendments</u>. This Agreement (including the preambles appearing at the beginning of this Agreement, which are incorporated herein by reference) sets forth the entire agreement of the parties with respect to the subject matter hereof. This Agreement may be amended or modified only by a written instrument executed and delivered by the parties hereto.

15. <u>Rules of Construction</u>. The following rules of construction shall govern this Agreement:

(a) As used herein, the singular includes the plural, the plural includes the singular, and the use of any gender shall be deemed to connote every gender.

(b) Section headings used in this Agreement are for convenience of reference only and shall be disregarded in construing this Agreement.

(c) The parties shall be deemed to have participated equally in the preparation of this Agreement, so that this Agreement shall not be construed more strictly against one party than against any other party.

16. <u>Notices</u>. All notices, consents, requests, instructions, approvals and other communications provided for herein and all legal process in regard hereto shall be in writing and delivered by overnight courier or facsimile and shall be deemed duly given on the date of delivery. All notices hereunder shall be delivered as set forth below, or pursuant to such other instructions as may be designated in writing by the party to receive such notice:

(a) If to the Company:

Consolidated-Tomoka Land Co. Attention: Corporate Secretary 1530 Cornerstone Boulevard, Suite 100 Daytona Beach, Florida 32117

With a copy to:

Holland & Knight LLP Attention: Tom McAlcavey 200 Sonth Orange Avenue, Suite 2600 Orlando, FL 32801

(b) If to the Wintergreen Investors:

Wintergreen Advisers, LLC Attention: Mr. David J. Winters 333 Route 46 West, Suite 204 Mountain Lakes, NJ 07046

With a copy to:

Broad and Cassel Attention: Mark Francis Raymond One Biscayne Tower 2 South Biscayne Boulevard, Suite 2100 Miami, Florida 33131-1811

 <u>Counterparts</u>. This Agreement may be executed in any number of counterparts, each of which shall be an original, but all of which shall constitute one and the same agreement.

(Signature page follows.)

IN WITNESS WHEREOF, the parties hereto have executed this Agreement as of the day and year first above written.

. .

## "Company"

CONSOLIDATED-TOMOKA LAND CO., a Florida corporation

By:\_\_\_\_\_\_ Name:\_\_\_\_\_\_ Title:\_\_\_\_\_\_

# "Wintergreen Investors"

WINTERGREEN ADVISERS, LLC, a Delaware limited liability company

By:\_\_\_\_\_ Name: David J. Winters Title: Managing Member

WINTERGREEN FUND, INC., a Maryland corporation

By:\_\_\_\_\_\_ Name: David J. Winters Title: Executive Vice President

WINTERGREEN PARTNERS FUND, LP, a Delaware limited partnership

By: Wintergreen GP, LLC

By:\_\_\_

9

Name: David J. Winters Title: Managing Member



86-3 8 1 AON

November 17, 2008

### VIA TELECOPY AND FEDEX

Consolidated-Tomoka Land Co. c/o Linda Crisp, Corporate Secretary 1530 Cornerstone Boulevard, Suite 100 Daytona Beach, FL 33117

## Re: Settlement and Standstill Agreement

### Dear Ms. Crisp:

We would be remiss if we were to fail to express our displeasure concerning the contents of the draft Settlement and Standstill Agreement (the "Agreement") sent to us by Consolidated-Tomoka Land Co. ("CTO"). The proposal by CTO included a number of matters that had not been discussed by the parties, and many of those provisions would require us to violate our fiduciary duties if we agreed to them.

We have revised the draft Agreement to reflect the terms under which the Wintergreen Investors (as defined in the Agreement) are willing to execute the Agreement. The revised draft is enclosed. For your reference, a copy of this draft marked to show changes from the draft CTO sent to us is also enclosed.

The Wintergreen Investors will execute the Agreement only if CTO executes the Agreement in the form enclosed with this letter, with no changes or modifications whatsoever, and returns the executed Agreement to us by 5:00 p.m. Wednesday, November 19, 2008.

Please direct any questions regarding this correspondence or the Agreement to our legal counsel, Patricia Poglinco (212.574.1247) or Fola Adamolekun (212.574.1320), of Seward & Kissel LLP, One Battery Park Plaza, New York, NY 10004, or to our special Florida counsel, Mark F. Raymond (305.373.9425) or Ronald Albert, Jr. (305.373.9474), of Broad and Cassel, One Biscayne Tower, Suite 2100, 2 S. Biscayne Boulevard, Miami, FL 33131.

Sincerely yours,

David J. Winters

David J. Winters, Managing Member Wintergreen Advisers, LLC

### Wintergreen Advisers, LLC | 333 Route 46 West | Suite 204 | Mountain Lakes, NJ 07046

## SETTLEMENT AND STANDSTILL AGREEMENT

This Settlement and Standstill Agreement (as hereinafter defined, this "Agreement"), is made and entered into as of November \_\_\_\_\_, 2008, by and among Consolidated-Tomoka Land Co., a Florida corporation (the "Company"), and the following parties (each individually a "Wintergreen Investor" and collectively the "Wintergreen Investors"): Wintergreen Fund, Inc., a Maryland corporation; Wintergreen Partners Fund, LP, a Delaware limited partnership; and Wintergreen Advisers, LLC, a Delaware limited company, on behalf of itself and the other pooled investment vehicles it manages, which also own additional shares of Common Stock of the Company.

### **Preambles**

A. The Wintergreen Investors have filed a Form 13D with the SEC, as amended from time to time, that reflects that the Wintergreen Investors beneficially own, in the aggregate, 1,481,474 shares of the Company's outstanding common stock, par value \$1.00 per share (the "Company Common Stock"), representing approximately 25.9% of the outstanding Company Common Stock.

B. The Wintergreen Investors have previously nominated Dianne Neal as a candidate for membership on the Company's Board of Directors (the "Board") to fill the vacancy created by the retirement of Bob D. Allen from the Board.

C. The Company is willing to undertake changes to the composition of the Board as set forth herein.

D. The Wintergreen Investors have previously made demands to inspect and copy certain of the Company's books and records pursuant to the Florida Business Corporation Act (the "Inspection Demand").

E. The Wintergreen Investors and the Company have agreed that it is in their mutual interests to enter into this Agreement.

In consideration of the premises and the mutual covenants herein contained and other good and valuable consideration, the receipt and sufficiency of which are hereby acknowledged, the parties hereby agree as follows:

### Terms

1. Definitions. For the proposes of this Agreement:

 (a) "Affiliate" has the meaning set forth in Rule 12b-2 promulgated by the SEC under the Securities Exchange Act of 1934, as amended (the "Exchange Act").

(b) "Associate" has the meaning set forth in Rule 12b-2 promulgated by the SEC under the Exchange Act.

### (c) "SEC" means the Securities and Exchange Commission or any successor

agency.

2.

### Board Composition and Related Matters.

(a) Within ten days after execution of this Agreement, the Company agrees to use its best efforts to have the Board appoint Dianne Neal ("Neal") to the Board to fill the current vacancy on the Board and include Neal in the Board's slate of nominees for election as a member of the Board at the Company's 2009 Annual Meeting of Shareholders (the "2009 Annual Meeting") to serve in the class of directors with terms ending in 2012.

(b) The Company will include two additional nominees proposed in writing by the Wintergreen Investors (the "Additional Nominees" and, together with Neal, the "Wintergreen Nominees") in the Board's slate of nominees for election as a member of the Board at the 2009 Annual Meeting to serve in the class of directors with terms ending in 2012. The Company expects that at least one of the current directors in such class will retire effective as of the 2009 Annual Meeting, but in any event will include the Additional Nominees in such slate; provided, however, that the Additional Nominees will (i) be "independent" under the rules of the NYSE Alternext/American Stock Exchange, (ii) provide all information required of shareholder nominees as set forth in the Company's proxy statement filed with the SEC and (iii) provide such further information as reasonably requested by the Board's Corporate Governance Committee (the "Governance Committee") to determine the qualifications and independence of such Additional Nominee. In the event that Governance Committee determines that any of the Additional Nominees have not complied with the foregoing, the Wintergreen Investors shall be entitled to propose a substitute Additional Nominee(s) pursuant to this Section 2(b).

(c) The Company will use its reasonable best efforts to cause the election of the Wintergreen Nominees at the 2009 Annual Meeting, including, without limitation, recommending that the Company's shareholders vote in favor of the election of the Wintergreen Nominees at the 2009 Annual Meeting and voting the shares of Company Common Stock represented by all proxies granted by shareholders in connection with the solicitation of proxies by the Board in connection with the 2009 Annual Meeting in favor of the Wintergreen Nominees, except for such proxies that specifically indicate a vote to withhold authority with respect to any such nominee. Neither the Board nor the Company shall take any position, make any statements or take any action inconsistent with such recommendation.

(d) Subject to the inclusion of the Wintergreen Nominees in the Board's slate of nominees for election as directors of the Company at the 2009 Annual Meeting, the Wintergreen Investors agree to vote in favor of the Board's slate of nominees for election as directors of the Company at the 2009 Annual Meeting, provided such nominees are "independent" as described in subsection (m) below.

(e) In the event that any Wintergreen Nominee shall resign or otherwise cease to serve as a director of the Company prior to the expiration of the term for which he or she is elected to serve on the Board, then the Wintergreen Investors shall have the right to nominate for appointment by the Board a replacement solely to serve the remainder of such Wintergreen Nominee's term on the Board (subject to applicable law). Such nominee will (i) be "independent" under the rules of the NYSE Alternext/American Stock Exchange, (ii) provide all

information required of shareholder nominees as set forth in the Company's proxy statement filed with the SEC and (iii) provide such further information as reasonably requested by the Board's Corporate Governance Committee to determine the qualifications and independence of such nominee. The appointment of such nominee shall be subject to the reasonable approval of the Board. In the event the Board does not approve such nominee, the Wintergreen Investors shall be entitled to propose a substitute nominee pursuant to this Section 2(e). All references in this Agreement to the Wintergreen Nominees shall also be deemed to mean such persons as may be appointed a member of the Board pursuant to this Section 2(e).

(f) During the Standstill Period (as defined below), the Company will not increase the size of the Board without the prior written consent of the Wintergreen Investors.

(g) During the Standstill Period, the Company will not make, or cause to be made, any statement or announcement that relates to and constitutes an ad hominem attack on, or relates to or otherwise disparages, any of the Wintergreen Nominees, any of the Wintergreen Investors, any of their officers, directors, partners or members or any person who has served as an officer, director, partner or member of any of the Wintergreen Investors: (i) in any document or report filed with or furnished to the SEC or any other governmental agency, (ii) in any press release or other publicly available format (including on the Internet), (iii) to any journalist or member of the media (including without limitation, in a television, radio, newspaper or magazine interview) or (iv) in any letter or other communication to or with any shareholder of the Company.

(h) Not later than the 2009 Annual Meeting, the office of Chairman of the Board will be made separate from the office of Chief Executive Officer, and such offices will not be occupied by the same person. Not later than 2009 Annual Meeting, the Board shall appoint Dianne Neal to serve Chairperson of the Board.

(i) The Company will use its best efforts to make Linda L. Shelley available for the Wintergreen Investors to meet and interview for consideration as a nominee for the Board for the remaining member of the class of directors with terms ending in 2012 (other than the Wintergreen Nominees).

(j) The Company will, as promptly as possible following the execution of this Agreement, produce the results of the items that remain outstanding from the Inspection Demand dated May 30, 2008, including, but not limited to: archival searches of the Company's records and e-mails, and all electronic documents that are responsive to the Information Demand.

(k) During the Standstill Period, the Company will not adopt any shareholder rights plan, "poison pill" or other anti-takeover mechanism without the prior written consent of the Wintergreen Investors.

(1) The Board or its compensation committee will immediately undertake a review of the compensation of all officers and management level employees of the Company to ensure that compensation levels, including perquisites, bonus plans, stock grants, stock options and similar plans, appropriately reflect the impaired earnings of the Company and the current condition of the real estate market.

(m) All future nominees to the Board must be completely independent of all then-current members of the Board. For purposes of this Agreement, "independent" means that nominees may not have any current or former relationship, whether business, personal or otherwise, with any then-current member of the Board. For example, if a nominee previously worked at a business that had also employed a Board member, then that nominee would not be independent. Similarly, if a nominee serves or served on the board of directors of any organization, whether for profit or not for profit, with any Board member, then such nominee would not be independent.

(n) Not later than the 2009 Annual Meeting, or as soon thereafter as legally possible, the Company shall eliminate the staggered terms of the Board, so that each Member of the Board is elected for a one year term.

3. <u>Standstill Period</u>. Each Wintergreen Investor agrees that, beginning as of the date hereof and continuing until the date that is 30 days before the last date on which a shareholder of the Company may submit nominations for the Board in connection with the 2010 Annual Meeting of Shareholders (the "Standstill Period"), neither it nor any of its Affiliates or Associates will, directly or indirectly, in any manner, engage in any of the following actions without the prior written consent of the Board or a Committee thereof specifically expressed in a written resolution adopted by a majority vote of the Board or a Committee thereof. Notwithstanding the foregoing, during any period in which the Board does not include a director nominated by the Wintergreen Investors, this Section 3 shall cease to apply.

 engage in any solicitation of proxies or consents to vote any voting securities of the Company in opposition to the recommendation of the Board with respect to the election of directors;

(b) knowingly seek to influence any person with respect to the voting of any securities of the Company in opposition to the recommendation of the Board with respect to the election of members of the Board, unless requested to do so by the Company;

 (c) otherwise act, alone or in concert with others, to seek to initiate or take any action to obtain representation on the Board, or seek the removal of any director from the Board;

 (d) take any action to seek to amend any provision of the Company's Articles of Incorporation or Bylaws, as amended and restated, except as may be approved by the Board;

 (e) grant any proxy rights with respect to the Common Stock to any person, other than officers, managers, employees, agents or attorneys of the Wintergreen Investors, not designated by the Company;

 (f) call or seek to have called any meeting of the shareholders of the Company; or

 (g) propose any matter for submission to a vote of the shareholders of the Company.

4. <u>Voting</u>. During the Standstill Period, and subject to the Company's compliance with Section 2 of this Agreement, the Wintergreen Investors will cause all shares of Company Common Stock for which they have the right to vote as of the record date for any meeting of shareholders to be present for quorum purposes at such meeting and to be voted at any such meeting for the election of directors in the manner recommended by the Board.

5. <u>Representations and Warranties of the Company</u>. The Company represents and warrants to the Wintergreen Investors that:

(a) the Company's execution, delivery and performance of this Agreement has been approved by the Board and does not violate its Articles of Incorporation, its Bylaws or any agreement to which it is a party; and

(b) this Agreement constitutes the Company's valid and binding obligation, enforceable against it in accordance with the terms thereof.

6. <u>Representations and Warranties of the Wintergreen Investors</u>. Each of the Wintergreen Investors represents and warrants to the Company that:

It has all requisite authority to enter into this Agreement;

(b) this Agreement constitutes its valid and binding obligation, enforceable against it in accordance with the terms thereof; and

(c) preamble A to this Agreement is a true statement of the aggregate number of shares of Company Common Stock beneficially owned by the Wintergreen Investors.

7. <u>Publicity</u>. The Company and the Wintergreen Investors shall announce this Agreement and the material terms hereof by means of a mutually acceptable joint press release as soon as practicable on or after the date hereof. Any press release to be issued by either party relating to the matter covered by this Agreement shall be provided prior to issuance to the other party for the other party's review and approval.

8. <u>Specific Performance</u>. The parties hereto acknowledge and agree that money damages would not be a sufficient remedy for any breach or threatened breach of any provision of this Agreement, and that in addition to all other remedies which the Wintergreen Investors or the Company may have, each of the parties hereto will be entitled to seek specific performance and injunctive or other equitable relief as a remedy for any such breach, without the necessity of posting any bond.

9. <u>Remedies</u>. In addition to any other remedy to which a party may be entitled in the event of a breach of this Agreement, each party agrees that the other parties shall be entitled to equitable relief, including injunctive relief, without the necessity of posting a bond and that such party shall not oppose the granting of such relief.

10. <u>Governing Law; Courts</u>. This Agreement shall be governed, construed and enforced in accordance with the laws of the State of Florida. Any action to construe or enforce this Agreement shall be brought in the appropriate court in Volusia County, Florida or in the United States District Court for the Middle District of Florida, Orlando Division.

11. <u>Costs and Expenses of Enforcement</u>. If any action shall be commenced for the purpose of construing or enforcing this Agreement, the prevailing party in such action shall be entitled to recover from the non-prevailing party, in addition to any proper damages or injunctive relief, all costs, expenses and reasonable attorneys' and paralegals' fees incurred by the prevailing party in connection with such proceeding and any associated appellate, administrative or bankruptcy proceeding relating thereto.

12. <u>Parties in Interest</u>. This Agreement shall inure to the benefit of and be binding upon the parties hereto and their successors and assigns.

13. <u>Entire Agreement and Amendments</u>. This Agreement (including the preambles appearing at the beginning of this Agreement, which are incorporated herein by reference) sets forth the entire agreement of the parties with respect to the subject matter hereof. This Agreement may be amended or modified only by a written instrument executed and delivered by the parties hereto.

14. <u>Rules of Construction</u>. The following rules of construction shall govern this Agreement:

(a) as used herein, the singular includes the plural, the plural includes the singular, and the use of any gender shall be deemed to connote every gender.

(b) section headings used in this Agreement are for convenience of reference only and shall be disregarded in construing this Agreement.

(c) the parties shall be deemed to have participated equally in the preparation of this Agreement, so that this Agreement shall not be construed more strictly against one party than against any other party.

15. <u>Notices</u>. All notices, consents, requests, instructions, approvals and other communications provided for herein and all legal process in regard hereto shall be in writing and delivered by overnight courier or electronic mail and shall be deemed duly given on the date of delivery. All notices hereunder shall be delivered as set forth below, or pursuant to such other instructions as may be designated in writing by the party to receive such notice:

(a) If to the Company:

Consolidated-Tomoka Land Co. Attention: Corporate Secretary 1530 Cornerstone Boulevard, Suite 100 Daytona Beach, Florida 32117 E-mail:

With a copy to:

۰,

.

Holland & Knight LLP Attention: Tom McAleavey 200 South Orange Avenue, Suite 2600 Orlando, FL 32801 E-mail:

(b) If to the Wintergreen Investors:

Wintergreen Advisers, LLC Attention: Mr. David J. Winters 333 Route 46 West, Suite 204 Mountain Lakes, NJ 07046 E-mail: info@wintergreen.com

With a copy to:

Broad and Cassel Attention: Mark F. Raymond, P.A. One Biscayne Tower 2 South Biscayne Boulevard, Suite 2100 Miami, Florida 33131-1811 E-mail: <u>MRaymond@BroadandCassel.com</u>

16. <u>Counterparts</u>. This Agreement may be executed in any number of counterparts, each of which shall be an original, but all of which shall constitute one and the same agreement.

## (SIGNATURE PAGE FOLLOWS)

IN WITNESS WHEREOF, the parties hereto have executed this Agreement as of the day and year first above written.

۰.

.

.

# "Company"

CONSOLIDATED-TOMOKA LAND CO., a Florida corporation

By:

D.J	 	
Managa		
Name:		
Title:		
1100	 	

### "Wintergreen Investors"

WINTERGREEN ADVISERS, LLC, a Delaware limited liability company

By:\_

Name: David J. Winters Title: Managing Member

WINTERGREEN FUND, INC., a Maryland corporation

By:\_

Name: David J. Winters Title: Executive Vice President

WINTERGREEN PARTNERS FUND, LP, a Delaware limited partnership

By: Wintergreen GP, LLC

By:\_\_\_\_

Name: David J. Winters Title: Managing Member

### DRAFTSETTLEMENT AND STANDSTILL AGREEMENT

This Settlement and Standstill Agreement (as hereinafter defined, this "Agreement"), is made and entered into as of November \_\_\_\_, 2008, by and among Consolidated-Tomoka Land Co., a Florida corporation (the "Company"), and the following parties (each individually a "Wintergreen Investor" and collectively the "Wintergreen Investors"): Wintergreen Advisers, LLC, a Delaware limited liability company; Wintergreen Fund, Inc., a Maryland corporation; and Wintergreen Partners Fund, LP, a Delaware limited partnership; and Wintergreen Advisers, LLC, a Delaware limited company, on behalf of itself and the other pooled investment vehicles it manages, which also own additional shares of Common Stock of the Company.

### Preambles

A. The Wintergreen Investors have filed a Form 13D with the SEC, as amended from time to time, that reflects that the Wintergreen Investors beneficially own, in the aggregate, 1,481,474 shares of the Company's outstanding common stock, par value \$1.00 per share (the "Company Common Stock"), representing approximately 25.9% of the outstanding Company Common Stock.

B. The Wintergreen Investors have previously nominated Dianne Neal as a candidate for membership on the Company's Board of Directors (the "Board") to fill the vacancy created by the retirement of Bob D. Allen from the Board.

C. The Company is willing to undertake changes to the composition of the Board as set forth herein.

D. The Wintergreen Investors have previously made demands to inspect and copy certain of the Company's books and records pursuant to the Florida Business Corporation Act (the "Inspection RequestDemand").

E. The Wintergreen Investors and the Company have agreed that it is in their mutual interests to enter into this Agreement.

In consideration of the premises and the mutual covenants herein contained and other good and valuable consideration, the receipt and sufficiency of which are hereby acknowledged, the parties hereby agree as follows:

### <u>Terms</u>

<u>Definitions</u>. For the proposes of this Agreement:

(a) "Affiliate" has the meaning set forth in Rule 12b-2 promulgated by the SEC under the Securities Exchange Act of 1934, as amended (the "Exchange Act").

(b) "Associate" has the meaning set forth in Rule 12b-2 promulgated by the SEC under the Exchange Act.

### "SEC" means the Securities and Exchange Commission or any successor

agency.

2.

(c)

### Board Composition and Related Matters.

(a) PromptlyWithin ten days after execution of this Agreement, the Company agrees that to use its best efforts to have the Board will appoint Dianne Neal ("Neal") to the Board to fill the current vacancy on the Board and include Neal in the Board's slate of nominees for election as a member of the Board at the Company's 2009 Annual Meeting of Shareholders (the "2009 Annual Meeting") to serve in the class of directors with terms ending in 2012.

The Company will include antwo additional nomineenominees proposed (b) in writing by the Wintergreen Investors (the "Additional NomineeNominees" and, together with Neal, the "Wintergreen Nominees") in the Board's slate of nominees for election as a member of the Board at the 2009 Annual Meeting to serve in the class of directors with terms ending in 2012. The Company expects that at least one of the current directors in such class will retire effective as of the 2009 Annual Meeting, but in any event will include the Additional NomineeNominees in such slate; provided, however, that the Additional NomineeNominees will (i) be "independent" under the rules of the NYSE Alternext/American Stock Exchange, (ii) provide all information required of shareholder nominees as set forth in the Company's proxy statement filed with the SEC and (iii) provide such further information as reasonably requested by the Board's Corporate Governance Committee (the "Governance Committee") to determine the qualifications and independence of such Additional Nominee. In the event that Governance Committee determines that any of the Additional Nominee hasNominees have not complied with the foregoing, the Wintergreen Investors shall be entitled to propose a substitute Additional Nominee(s) pursuant to this Section 2(b).

(c) The Company will use its reasonable best efforts to cause the election of the Wintergreen Nominees at the 2009 Annual Meeting, including, without limitation, recommending that the Company's shareholders vote in favor of the election of the Wintergreen Nominees at the 2009 Annual Meeting and voting the shares of Company Common Stock represented by all proxies granted by shareholders in connection with the solicitation of proxies by the Board in connection with the 2009 Annual Meeting in favor of the Wintergreen Nominees, except for such proxies that specifically indicate a vote to withhold authority with respect to <u>eitherany</u> such nominee. Neither the Board nor the Company shall take any position, make any statements or take any action inconsistent with such recommendation.

(d) Subject to the inclusion of the Wintergreen Nominees in the Board's slate of nominees for election as directors of the Company at the 2009 Annual Meeting, the Wintergreen Investors agree to vote in favor of the Board's slate of nominees for election as directors of the Company at the 2009 Annual Meeting, provided such nominees are "independent" as described in subsection (m) below.

(c) In the event that <u>eitherany</u> Wintergreen Nominee shall resign <u>or otherwise</u> <u>cease to serve as a director of the Company</u> prior to the expiration of the term for which he or she is elected to serve on the Board, then <del>subject to Section 2(g) below, the</del> Wintergreen Investors shall have the right to nominate for appointment by the Board a replacement solely to serve the remainder of such Wintergreen Nominee's term on the Board (subject to applicable law). Such

nominee will (i) be "independent" under the rules of the NYSE Alternext/American Stock Exchange, (ii) provide all information required of shareholder nominees as set forth in the Company's proxy statement filed with the SEC and (iii) provide such further information as reasonably requested by the Board's Corporate Governance Committee to determine the qualifications and independence of such nominee. The appointment of such nominee shall be subject to the reasonable approval of the Board. In the event the Board does not approve such nominee, the Wintergreen Investors shall be entitled to propose a substitute nominee pursuant to this Section 2(e). All references in this Agreement to the Wintergreen Nominees shall also be deemed to mean such persons as may be appointed a member of the Board pursuant to this Section 2(e).

(f) During the Standstill Period, the Company will not increase the size of the Board without the prior written consent of the Wintergreen Investors. (as defined below), the Company will not increase the size of the Board without the prior written consent of the Wintergreen Investors.

If at any time during the Standstill Period the Wintergreen Investors fail to (g)beneficially own at least 20% of the outstanding Company Common Stock (as adjusted for reverse stock splits, stock splits and stock dividends), one of the Wintergreen Nominees (who shall be identified in writing by the Wintergreen Investors within five days of written notice by the Company or, if not identified within such five day period, by the Board) will promptly tender his or her resignation to the Board, and Wintergreen Investors shall no longer be entitled nominate a replacement as set forth in Section 2(e) above. If at any time during the Standstill Period the Wintergreen Investors fail to beneficially own at least 10.5% of the outstanding Company Common Stock (as adjusted for reverse stock splits, stock splits and stock dividends), the remaining Wintergreen Nominee will promptly tender his or her resignation to the Board, and Wintergreen Investors shall no longer be entitled nominate a replacement as set forth in Section 2(e) above. In furtherance of this Section 2(g), the Wintergreen Investors will promptly provide written notification to the Company at such time that they fail to beneficially own either of the threshold percentages of outstanding Company Common-Stock set forth herein, and each Wintergreen Nominee will deliver an irrevocable conditional resignation as a director to the Board pursuant to this Section 2(g) at the time of his or her election to the Board.

(g) (h)-During the Standstill Period, the Company will not make, or cause to be made, any statement or announcement that relates to and constitutes an ad hominem attack on, or relates to andor otherwise disparages, any of the <u>Wintergreen Nominees</u>, any of the Wintergreen Investors, any of their officers, directors, partners or members or any person who has served as an officer, director, partner or member of any of the Wintergreen Investors: (i) in any document or report filed with or furnished to the SEC or any other governmental agency, (ii) in any press release or other publicly available format (including on the Internet), (iii) to any journalist or member of the media (including without limitation, in a television, radio, newspaper or magazine interview) or (iv) in any letter or other communication to or with any shareholder of the Company.

(h) Not later than the 2009 Annual Meeting, the office of Chairman of the Board will be made separate from the office of Chief Executive Officer, and such offices will not be occupied by the same person. Not later than 2009 Annual Meeting, the Board shall appoint Dianne Neal to serve Chairperson of the Board.

(i) The Company will use its best efforts to make Linda L. Shelley available for the Wintergreen Investors to meet and interview for consideration as a nominee for the Board for the remaining member of the class of directors with terms ending in 2012 (other than the Wintergreen Nominees).

(j) The Company will, as promptly as possible following the execution of this Agreement, produce the results of the items that remain outstanding from the Inspection Demand dated May 30, 2008, including, but not limited to; archival searches of the Company's records and e-mails, and all electronic documents that are responsive to the Information Demand.

(k) During the Standstill Period, the Company will not adopt any shareholder rights plan, "poison pill" or other anti-takeover mechanism without the prior written consent of the Wintergreen Investors.

(1) The Board or its compensation committee will immediately undertake a review of the compensation of all officers and management level employees of the Company to ensure that compensation levels, including perquisites, bonus plans, stock grants, stock options and similar plans, appropriately reflect the impaired earnings of the Company and the current condition of the real estate market,

(m) All future nominees to the Board must be completely independent of all then-current members of the Board. For purposes of this Agreement, "independent" means that nominees may not have any current or former relationship, whether business, personal or otherwise, with any then-current member of the Board. For example, if a nominee previously worked at a business that had also employed a Board member, then that nominee would not be independent. Similarly, if a nominee serves or served on the board of directors of any organization, whether for profit or not for profit, with any Board member, then such nominee would not be independent.

(n) Not later than the 2009 Annual Meeting, or as soon thereafter as legally possible, the Company shall eliminate the staggered terms of the Board, so that each Member of the Board is elected for a one year term.

3. <u>Standstill Period</u>. Each Wintergreen Investor agrees that, beginning as of the date hereof and continuing until the date that is 30 days before the last date on which a shareholder of the Company may submit nominations for the Board in connection with the 20122010 Annual Meeting of Shareholders (the "Standstill Period"), neither it nor any of its Affiliates or Associates will, directly or indirectly, in any manner, <u>engage in any of the following actions</u> without the prior written consent of the Board <u>or a Committee thereof specifically expressed in a written resolution adopted by a majority vote of the entire Board Board or a Committee thereof. Notwithstanding the foregoing, during any period in which the Board does not include a director nominated by the Wintergreen Investors, this Section 3 shall cease to apply.</u>

(a) effect or seek to effect (including, without limitation, by entering into any discussions, negotiations, agreements or understandings), offer or propose (whether publicly or otherwise) to effect, or cause or participate in, or in way knowingly assist or facilitate any other person to effect or seek, offer or propose to effect any (i) tender offer or exchange offer, merger, acquisition or other business combination involving the Company or any of its subsidiaries; (ii)

any form of business combination or acquisition or other transaction relating to a material amount of assets or securities of the Company or any of its subsidiaries or (iii) any form of restructuring, recapitalization or similar transaction with respect to the Company or any of its subsidiaries:

(b) acquire, offer or propose to acquire any voting securities (or beneficial ownership thereof), or rights or options to acquire any voting securities (or beneficial ownership thereof) of the Company if after any such case, immediately after the taking of such action the Wintergreen Investors, together with its respective Affiliates, would in the aggregate, beneficially own more than 1,500,000 shares of Company Common Stock (as adjusted for reverse stock splits, stock splits, and stock dividends);

(a) (c) engage in any solicitation of proxies or consents to vote any voting securities of the Company in opposition to the recommendation of the Board with respect to any matter, including the election of directors;

(b) (d) knowingly seek to influence any person with respect to the voting of any securities of the Company in opposition to the recommendation of the Board with respect-to any matter, including but not limited to the election of members of the Board, unless requested to do so by the Company;

(e) — otherwise act, alone or in concert with others, to knowingly seek to control or influence the Board or the management or policies of the Company;

(c) (f) otherwise act, alone or in concert with others, to seek to control the Board or initiate or take any action to obtain representation on the Board, or seek the removal of any director from the Board;

(d) (g) take any action to seek to amend any provision of the Company's Articles of Incorporation or Bylaws, as amended and restated, except as may be approved by the Board;

(e) (h) grant any proxy rights with respect to the Common Stock to any person, other than officers, managers, employees, agents or attorneys of the Wintergreen Investors, not designated by the Company;

 (i) call or seek to have called any meeting of the shareholders of the

 Company; or

 (c)

 (i) propose any matter for submission to a vote of the shareholders of the

Company;

(k) — vote for any matter submitted to a vote of the shareholders that is proposed by any third party;

(I) make any demand to inspect the books and records of the Company or demand a copy of the Company's list of shareholders, including pursuant to any statutory rights the Wintergreen Investors may have;

(n)— unless required by law, make or issue or cause to be made or issued any public disclosure, announcement or statement (including without limitation the filing of any document with the SEC or any other governmental agency or any disclosure to any journalist, member of the media or securities analyst) (i) in support of any proxy solicitation other than a proxy solicitation by the Company, (ii) concerning any matter described in (a) through (k) above, or (iii) negatively commenting upon the Company, including the Company's management, the Board and the Company's strategy, business plan or corporate activities;

(o) make, or cause to be made, any statement or announcement that relates to and constitutes an ad hominem attack on, or relates to and otherwise disparages, the Company, its officers or its directors or any person who has served as an officer or director of the Company on or following the date of this Agreement: (i) in any document or report filed with or furnished to the SEC or any other governmental agency, (ii) in any press release or other publicly available format (including on the Internet), (iii) to any journalist or member of the media (including without limitation, in a television, radio, newspaper or magazine interview) or (iv) in any letter or other communication to or with any shareholder of the Company;

(p) request the Company to amend, waive or terminate any provision of this Agreement (including this sentence);

(q) enter into any agreements with any third party with respect to any of the foregoing or take any action which might force the Company to make a public announcement regarding any of the foregoing; or

(r) form, join or in any-way participate in a "group" (as defined in Section 13(d)(3) of the Exchange Act) for or in connection with any of the foregoing purposes.

4. <u>Voting</u>. During the Standstill Period, <u>and subject to the Company's compliance</u> <u>with Section 2 of this Agreement</u>, the Wintergreen Investors will cause all shares of Company Common Stock for which they have the right to vote as of the record date for any meeting of shareholders to be present for quorum purposes at such meeting and to be voted at any such meeting for the election of directors in the manner recommended by the Board.

5. <u>Representations and Warranties of the Company</u>. The Company represents and warrants to the Wintergreen Investors that:

(a) the Company's execution, delivery and performance of this Agreement has been approved by the Board and does not violate its Articles of Incorporation, its Bylaws or any agreement to which it is a party; and

(b) this Agreement constitutes the Company's valid and binding obligation, enforceable against it in accordance with the terms thereof.

 <u>Representations and Warranties of the Wintergreen Investors</u>. Each of the Wintergreen Investors represents and warrants to the Company that:

(a) its execution, delivery and performance of this Agreement has been approved by its respective general partner, managing member, board of directors, trustee or other governing body or authority, as the case may be, and does not violate its respective organizational or constituent document or any agreement to which it is a party; It has all requisite authority to enter into this Agreement;

(b) this Agreement constitutes its valid and binding obligation, enforceable against it in accordance with the terms thereof; and

(c) <u>Preamblepreamble</u> A to this Agreement is a true statement of the aggregate number of shares of Company Common Stock beneficially owned by the Wintergreen Investors.

7. <u>Inspection Request</u>. To the extent that any matters remain outstanding under the Inspection Request, the Wintergreen Investors hereby irrevocably withdraws the Inspection Request. The Wintergreen Investors acknowledge that (a) the Confidentiality Agreement between the Company and Wintergreen Advisers, LLC dated as of June 10, 2008 will continue in full force and effect and (b) any "litigation hold" instituted by the Company in connection with the Inspection Request is terminated.

<u>7.</u> 8.<u>Publicity</u>. The Company and the Wintergreen Investors shall announce this Agreement and the material terms hereof by means of a mutually acceptable joint press release as soon as practicable on or after the date hereof. Any press release to be issued by the Wintergreen Investors<u>either party</u> relating to the matter covered by this Agreement shall be provided prior to issuance to the <u>Companyother party</u> for the <u>Company's review and approval</u>. Following the date of the execution of this Agreement, neither the <u>Company nor its</u> officers and directors on the one hand or the Wintergreen Investors nor their principals on the other hand shall make any further negative or disparaging remarks about the other other party's review and approval.

 <u>Mutual Releases</u>. Upon the execution of this Agreement, the Company and the Wintergreen Investors hereby agree to mutual releases as follows:

(a) The Company hereby releases and discharges all claims against the Wintergreen Investors and their Affiliates and Associates whether known or unknown, arising prior to the date of the execution of this Agreement.

(b) The Wintergreen Investors hereby release and discharge all claims against the Company and its Affiliates, Associates, officers, directors, agents and counsel, whether known or unknown, arising prior to the date of the execution of this Agreement, including any claims arising out of the Inspection Request

<u>8.</u> Specific Performance. The parties hereto acknowledge and agree that money damages would not be a sufficient remedy for any breach or threatened breach of any provision of this Agreement, and that in addition to all other remedies which the Wintergreen Investors or the Company may have, each of the parties hereto will be entitled to seek specific performance and injunctive or other equitable relief as a remedy for any such breach, without the necessity of posting any bond.

9. 10. <u>Remedies</u>. In addition to any other remedy to which a party may be entitled in the event of a breach of this Agreement, each party agrees that the other parties shall be entitled to equitable relief, including injunctive relief, without the necessity of posting a bond and that such party shall not oppose the granting of such relief.

10. 11. Governing Law; Courts. This Agreement shall be governed, construed and enforced in accordance with the laws of the State of Florida. Any action to construe or enforce this Agreement shall be brought in the appropriate court in Volusia County, Florida or in the United States District Court for the Middle District of Florida, Orlando Division.

11. 12-Costs and Expenses of Enforcement. If any action shall be commenced for the purpose of construing or enforcing this Agreement, the prevailing party in such action shall be entitled to recover from the non-prevailing party, in addition to any proper damages or injunctive relief, all costs, expenses and reasonable attorneys' and paralegals' fees incurred by the prevailing party in connection with such proceeding and any associated appellate, administrative or bankruptcy proceeding relating thereto.

12. 13-Parties in Interest. This Agreement shall inure to the benefit of and be binding upon the parties hereto and their successors and assigns.

13. 14. Entire Agreement and Amendments. This Agreement (including the preambles appearing at the beginning of this Agreement, which are incorporated herein by reference) sets forth the entire agreement of the parties with respect to the subject matter hereof. This Agreement may be amended or modified only by a written instrument executed and delivered by the parties hereto.

14. 15. Rules of Construction. The following rules of construction shall govern this Agreement:

(a) Asas used herein, the singular includes the plural, the plural includes the singular, and the use of any gender shall be deemed to connote every gender.

(b) Sectionsection headings used in this Agreement are for convenience of reference only and shall be disregarded in construing this Agreement.

(c) Thethe parties shall be deemed to have participated equally in the preparation of this Agreement, so that this Agreement shall not be construed more strictly against one party than against any other party.

15. 16-Notices. All notices, consents, requests, instructions, approvals and other communications provided for herein and all legal process in regard hereto shall be in writing and delivered by overnight courier or facesimileclectronic mail and shall be deemed duly given on the date of delivery. All notices hereunder shall be delivered as set forth below, or pursuant to such other instructions as may be designated in writing by the party to receive such notice:

# (a) If to the Company:

### Consolidated-Tomoka

Land Co. Attention: Corporate Secretary 1530 Cornerstone Boulevard, Suite 100 Daytona Beach, Florida 32117 E-mail:

With a copy to:

Holland & Knight LLP Attention: Tom McAleavey 200 South Orange Avenue, Suite 2600 Orlando, FL 32801

## E-mail:

# (b) If to the Wintergreen Investors:

Wintergreen Advisers, LLC Attention: Mr. David J. Winters 333 Route 46 West, Suite 204 Mountain Lakes, NJ 07046

## E-mail: info@wintergreen.com

With a copy to:

Broad and Cassel Attention: Mark FrancisF, Raymond, P.A. One Biscayne Tower 2 South Biscayne Boulevard, Suite 2100 Miami, Florida 33131-1811

# E-mail: MRaymond@BroadandCassel.com

<u>16.</u> <u>17. Counterparts</u>. This Agreement may be executed in any number of counterparts, each of which shall be an original, but all of which shall constitute one and the same agreement.

(Signature page follows.)

### (SIGNATURE PAGE FOLLOWS)

IN WITNESS WHEREOF, the parties hereto have executed this Agreement as of the day and year first above written.

# "Company"

CONSOLIDATED-TOMOKA LAND CO., a Florida corporation

By:\_\_\_\_\_\_ Name:\_\_\_\_\_\_ Title:\_\_\_\_\_

# "Wintergreen Investors"

WINTERGREEN ADVISERS, LLC, a Delaware limited liability company

By:\_\_

Name: David J. Winters Title: Managing Member

WINTERGREEN FUND, INC., a Maryland corporation

By:\_

Name: David J. Winters Title: Executive Vice President

WINTERGREEN PARTNERS FUND, LP, a Delaware limited partnership

By: Wintergreen GP, LLC

By:\_\_\_

Name: David J. Winters Title: Managing Member